A Decade of Namibian Fisheries Science Payne, A. I. L., Pillar, S. C. and R. J. M. Crawford (Eds). S. Afr. J. mar. Sci. 23: 449–464 2001

FISH RESPONSE TO THE ANNUAL FLOODING REGIME IN THE KAVANGO RIVER ALONG THE ANGOLA/NAMIBIA BORDER

C. H. HOCUTT* and P. N. JOHNSON[†]

The results of the first seasonal survey of the fish of the Kavango River floodplain along the Angola/Namibia border are reported. The river experiences peak flooding from February through June, with the 375-km long floodplain extending up to 5 km across. The floodplain was sampled five times in 1992 by seine, fish traps and rotenone. The data indicated a pronounced structural and functional response of the fish community in relation to the alternating flood and drought conditions in the river. Catch per unit effort and diversity were highest during months of peak flooding (May and June), and lowest during the month of least flow (November). The reproductive strategies of K-selected piscivorous cichlids and tigerfish were in advance of flooding. Many r-selected invertivores, especially cyprinids, were in relative synchrony with flooding and the stimulation of littoral zone plant growth, while other invertivores lagged the cyprinids. Herbivores should not be interpreted as replacement, but rather the swamping of the system with young-of-the-year r-selected invertivores. The data support the Flood Pulse Concept, which hypothesizes that flooding is the major "driver" of productivity in lowland or floodplain rivers.

Key words: behaviour, floodplain fishery, migration, Okavango Delta, r-/K-selection, subsistence fishery

A seasonal survey of the fish of the Kavango River floodplain along the Angola/Namibia border was conducted during 1992 and 1993, as a cooperative effort between the University of Namibia, the Namibian Ministry of Fisheries and Marine Resources (MFMR) and the University System of Maryland. The Kavango (also known as the Cubango) flows south from its origin in the highlands of central Angola, and then turns east to form the 415-km long border between Namibia and Angola (Fig. 1); approximately 375 km of this reach has the lowest gradient in the drainage, with extensive floodplains (Hocutt et al. 1994), and is the study area for this manuscript (Fig. 2). The river then flows southeast through Namibia for another 35 km before it reaches Botswana and terminates in the 15 000 km² Okavango Delta.

The Kavango River remains a pristine catchment in the context of the definition used in the western world, with minor human impact along the Namibia/ Angola border other than through organic enrichment and riparian zone mismanagement. Development in the basin has to date been retarded; however, with political normalization of the region, various regional schemes for water resource utilization are being considered for the catchment (Baldwin 1991). For this reason, Hocutt *et al.* (1994) and Hay (1995) developed the rationale for a routine monitoring protocol based on the Index of Biotic Integrity (IBI) as a measure of long-term shifts in the structural and functional components of the fish community. However, a fundamental requirement of utilizing any measure of environmental alteration of an aquatic system is the need to understand natural variability, both spatially and temporally (Bruton and Jackson 1983). This manuscript addresses that need, at least in part.

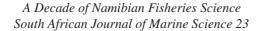
Knowledge of the seasonal structure and functioning of the floodplain fishery is largely anecdotal, despite laudable efforts made by the MFMR. As the MFMR seeks solutions to manage the fishery in light of increasing demand, it is critical to understand the relationship between seasonal flooding and productivity, particularly given the current regional plans to change or interrupt the natural processes of this important floodplain river system (Breen *et al.* 1984).

The survey described here differs from historical efforts of the MFMR, which for a variety of reasons has been restricted to surveying the Kavango once only per year, thus not including a cycle that can be correlated to the annual flooding regime. The database here is taken from Hocutt *et al.* (1994), whose data hinted (their Fig. 6) that a seasonal trend might be discernible if interpreted further.

Jubb's (1967) and Skelton's (1993) works on the freshwater fish of southern Africa and Poll's (1967) tome on the fish of Angola were hallmark contributions to regional ichthyology. Castelnau (1861) described

Manuscript received November 2000; accepted June 2001

^{*} Formerly Hocutt@namibnet.com; BENEFIT Secretariat, P.O. Box 912, Swakopmund, Namibia. E-mail: chocutt@mfmr.gov.na † MEVATEC Corporation, Fisheries Engineering Team, P.O. Box 40, N. Bonneville, WA 98639, USA



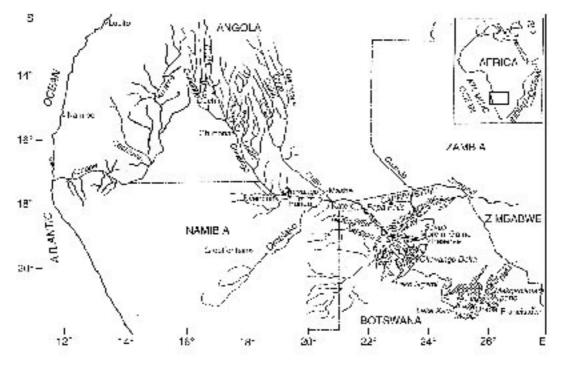


Fig. 1: Map of the Kavango (Cubango) River basin (after Skelton et al. 1995)

the first specimens from the Okavango Swamp region of Lake Ngami, based on specimens collected by Daviaud (Jubb and Gaigher 1971). The first account of the upper Cubango River fish fauna in Angola was given by Pellegrin (1936), and three years later the first collection of fish from the Kavango River in Namibia (then called South West Africa) was obtained by Eedes (Jubb and Gaigher 1971).

450

The ichthyofauna of the Namibia and Botswana portion of the Kavango drainage is well documented (Jubb and Gaigher 1971, Skelton *et al.* 1983, 1985, Skelton and Merron 1984, 1985, 1987, Minshull 1985, van der Waal 1987, 1991, Merron 1991, 1993, van Zyl 1992, Hay *et al.* 1999), but the Angolan portion of the catchment is only modestly known, primarily through the works of Poll (1967). Merron and Bruton (1985, 1989, 1995) considered the fishery of the Delta in Botswana. The latter work, particularly, parallels the research reported here in that seasonal shifts in abundance and diversity of the Delta's fish community are discussed.

From a zoogeographic perspective, the ichthyofauna of the Kavango has affinities with the adjacent Cuveili, Cuando (Mashi) and upper Zambezi drainages (Jubb 1964, 1967, Gabie 1965, Jubb and Farquharson 1965, Bell-Cross 1968, 1972, 1976, Hay et al. 1999), although the historical relationships remain unresolved (Gaigher and Pott 1973, Greenwood 1983). Bell-Cross (1968, 1972, 1976), Bowmaker et al. (1978) and Bell-Cross and Minshull (1988) reviewed the fish of the upper Zambezi River system, and their checklists of fish included the Okavango drainage. Explanation of current distributions may be the presence of obstacles or barriers during periods of former drainage connections (Gaigher and Pott 1973), such barriers being physical (Crass 1962), ecological (Jackson 1962), climatic (Stuckenburg 1969, Gaigher and Pott 1973), behavioural (Bell-Cross and Minshull 1988), or the result of competitive interactions. Gaigher and Pott (1973) list other influences on current distribution patterns: extermination by predation, retreat due to competition, and catastrophic destruction of fish life in intermediate areas.

The river continuum concept (Vannote *et al.* 1980) is a widely accepted model of longitudinal structure and functioning of lotic systems, although it is challenged in some circles (e.g. Statzner and Higler 1985, Davies *et al.* 1993). Junk *et al.* (1989) outlined the flood pulse concept, and hypothesized that flooding is the major "driver" of lowland or floodplain rivers.

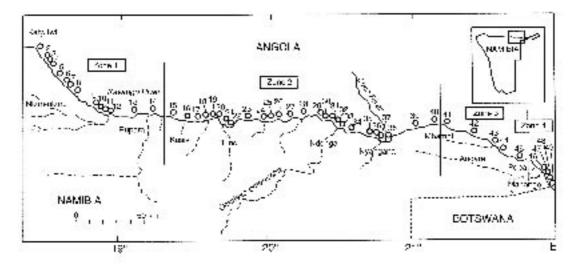


Fig. 2: Zones of the lower Kavango River and the study area (Zone 2) along the Namibia/Angola border (after Hocutt et al. 1994)

The concept implies that the frequency, magnitude and rates of rise and fall of flooding will be reflected in the ecological character of the associated biota (Davies *et al.* 1993). Junk *et al.* (1989) defined the floodplain as an aquatic-terrestrial transition zone that excludes permanent lotic and lentic habitats within the zone of inundation, so emphasizing the floodplain as an area of alternation of wetting and drying phases (Davies *et al.* 1993).

The Kavango River floods seasonally, normally from December to July, with a general maximum 6 m above low flow conditions and an average discharge of 10500×10^6 m³ per year at the Botswana border (Baldwin 1991). Flooding peaks from February through June, i.e. some 3–4 months later than peak rainfall in Angola. The floodplain can extend more than 2 km away from the stream bed during flooding. Local rainfall is usually ineffectual in the flooding pattern itself, other than perhaps assisting the saturation of the water table.

According to the definition of Welcomme (1979a), the Kavango River floodplain is a fringing floodplain lying between river valley walls (v. internal, e.g. the Okavango Delta). Typically the alluvial plain of the river can be divided into two major zones: levees, which are higher ground more or less following the channel of the river and its former beds, and the flats, which extend away from the levees toward the terraces. Levees are submerged for a shorter time than the flats, and often appear as islands. The flats are the areas of highest productivity. In the Kavango floodplain, the flats may have standing trees, or appear as a savannah, depending upon location. Smith (1976) and Bethune (1991) discussed the vegetation along the Kavango floodplain.

Hocutt et al. (1994) subdivided the Kavango channel into four latitudinal zones along the Namibia/Angola border, based on the occurrence of extended floodplain and associated habitats (Fig. 2): Zone 1, from Katwitwi to Kasivi, has little floodplain development and mostly shallow-water environments with sand and/or rock substrata. Small rapids are scattered throughout, with prevalent submerged vegetation and aquatic weed beds in a rather well defined river bed. In Zone 2 from Kasivi to Mbambi, the primary study area discussed here, the floodplain is well developed, extending at times to >5 km in breadth (Sandlund and Tvedten 1992). The river valley is wider, with the main channel seasonally broadening into innumerable inferior back channels, bays and oxbow ponds forming over submerged pasture-land during flooding, and connected by faster-flowing anastomosed channels; these features usually dry out as the river retreats. The substratum in the main river is predominantly sand, but with rock outcroppings. Zone 3, from Mbambi to Popa Falls, has a greatly reduced floodplain valley. Large boulders, rubble and gravel substrata associated with rapids are common. Zone 4 below Popa Falls is considered as the uppermost "panhandle" portion of the Okavango Delta proper (van der Waal 1987), and it has well established reed and papyrus beds that are permanently inundated.

A Decade of Namibian Fisheries Science South African Journal of Marine Science 23

Table I: Relative monthly abundance of all fish species collected along the Kavango River floodplain in 1992, with a notation
of their trophic level (adapted from Hocutt et al. 1994)

		Monthly catch					
Taxon	Feb.	May	Jun.	Sep.	Nov.	All months	Total (%)
Mormyridae (1.95% total annual catch) Hippopotamyrus ansorgii ^I H. discorhynchus ^I Marcusenius macrolepidotus ^I Mormyrus lacerda ^I Petrocephalus catostoma ^I Pollimyrus castelnaui ^I	0 0 4 0 0	0 4 11 0 1 9	0 0 1 1 20 13	$ \begin{array}{c} 1 \\ 6 \\ 38^{*} \\ 1 \\ 11 \\ 16 \end{array} $	1 0 7 0 4 1	2 10 57 6 36 39	0.02 0.13 0.74 0.08 0.47 0.51
Characidae (4.8% total annual catch) Brycinus lateralis ¹ Hydrocynus vittatus ^P Micralestes acutidens ¹ Rhabdalestes maunensis ¹	1 9 14 0	12 24 125 1	32 0 16 0	6 6 2 0	75* 30 13 0	126 69 170 1	1.64 0.90 2.21 0.01
Hepsetidae (0.03% total annual catch) Hepsetus odoe ^P	1	1	0	0	0	2	0.02
Distichodontidae (1.69% total annual catch) Hemigrammocharax machadoi ¹ H. multifasciatus ¹ Nannocharax macropterus ¹	0 3 0	3 76 1	5 27 0	9 5 0	0 1 0	17 112 1	0.22 1.46 0.01
Cyprinidae (28.9% total annual catch) Barbus afrovernayi ^I B. annectens ^I B. barnardi ^I B. barotseensis ^I B. bifrenatus ^I B. codringtonii ^I B. eutaenia ^I B. fasciolatus ^I B. haasianus ^I B. haasianus ^I B. paludinosus ^I B. paludinosus ^I B. poechii ^I B. thamalakanensis ^I B. unitaeniatus ^I Labeo cylindricus ^H Opsaridium zambezense ^I	$ \begin{array}{c} 1\\ 1\\ 1\\ 17\\ 9\\ 0\\ 32\\ 0\\ 0\\ 0\\ 1\\ 120^*\\ 42\\ 82^*\\ 14\\ 24\\ 23\\ \end{array} $	$\begin{array}{c} 9\\ 0\\ 0\\ 10\\ 28\\ 0\\ 0\\ 69\\ 0\\ 11\\ 449^{*}\\ 134\\ 111\\ 123\\ 64\\ 0\\ 0\end{array}$	$\begin{array}{c} 8\\ 2\\ 11\\ 10\\ 33\\ 1\\ 3\\ 6\\ 0\\ 26\\ 32\\ 104*\\ 242*\\ 38*\\ 1\\ 2\\ 0\\ \end{array}$	$ \begin{array}{c} 13\\ 0\\ 2\\ 0\\ 22^{*}\\ 0\\ 3\\ 6\\ 5\\ 0\\ 6\\ 38^{*}\\ 12\\ 1\\ 0\\ 12\\ 1\end{array} $	$ \begin{array}{c} 1\\ 0\\ 0\\ 0\\ 0\\ 0\\ 0\\ 0\\ 23\\ 143^*\\ 3\\ 0\\ 0\\ 15\\ 2 \end{array} $	$\begin{array}{c} 32\\ 3\\ 14\\ 37\\ 92\\ 1\\ 38\\ 81\\ 5\\ 37\\ 511*\\ 539*\\ 410*\\ 244\\ 79\\ 53\\ 26\\ \end{array}$	$\begin{array}{c} 0.42\\ 0.04\\ 0.18\\ 0.48\\ 1.20\\ 0.01\\ 0.50\\ 1.06\\ 0.07\\ 0.48\\ 6.66^{*}\\ 7.02^{*}\\ 5.34^{*}\\ 3.18\\ 1.03\\ 0.69\\ 0.34 \end{array}$
Amphiliidae (0.026% total annual catch) Leptoglanis dorae ¹ L. rotundiceps ¹	0 0	0 1	0 0	1 0	00	1 1	0.01 0.01
Claroteidae (0.026% total annual catch) Parauchenoglanis ngamensis ^O	0	2	0	0	0	2	0.02
Clariidae (0.57% total annual catch) Clarias gariepinus ^O C. ngamensis ^O C. theodorae ^I	6 7 0	7 2 5	0 2 0	1 3 1	4 2 3	18 17 9	0.23 0.22 0.12
Mochokidae (0.91% total annual catch) <i>Chiloglanis fasciatus</i> ¹ <i>Synodontis</i> spp. ⁰	04	0 21	0 7	3 19	0 16	3 67	0.04 0.87
Schilbeidae (1.63% total annual catch) Schilbe intermedius ^O	8	27	27	8	55*	125	1.63
Cyprinodontidae (6.2% total annual catch) Aplocheilichthys hutereaui ¹ A. johnstoni ¹ A. katangae ¹	6 75 1	5 143* 7	11 92* 0	0 52* 0	35 47 1	57 409* 9	0.74 5.33* 0.12 (continued)

(continued)

Hocutt & Johnson: Seasonal Response of Kavango River's Floodplain Fish

Table I (continued)

Taxon	Monthly catch						
	Feb.	May	Jun.	Sep.	Nov.	All months	Total (%)
Cichlidae (53% total annual catch) Oreochromis andersonii ^H O. macrochir ^H Pharyngochromis acuticeps ^I Pseudocrenilabrus philander ^I Sargochromis codringtonii ^I S. giardi ^I Serranochromis angusticeps ^P S. macrocephalus ^P S. robustus ^P Tilapia rendalli ^H T. ruweti ^H T. sparrmanii ^H	$\begin{array}{c} 22\\ 0\\ 111^{*}\\ 264^{*}\\ 0\\ 0\\ 2\\ 10\\ 47\\ 536^{*}\\ 92^{*}\\ 102^{*} \end{array}$	$186^{*} \\ 0 \\ 90 \\ 574^{*} \\ 0 \\ 0 \\ 1 \\ 15 \\ 26 \\ 168^{*} \\ 247^{*} \\ 389^{*}$	$\begin{array}{c} 0 \\ 0 \\ 4 \\ 119^{*} \\ 1 \\ 2 \\ 9 \\ 23 \\ 10 \\ 39^{*} \\ 0 \\ 151^{*} \end{array}$	2 0 11 131* 18 0 2 10 4 19* 0 111*	$\begin{array}{c} 0\\ 1\\ 118^{*}\\ 59^{*}\\ 4\\ 1\\ 0\\ 165^{*}\\ 5\\ 134^{*}\\ 3\\ 17 \end{array}$	242 1 334 1 147* 23 3 14 223 92 896* 342 770*	$\begin{array}{c} 3.15\\ 0.01\\ 4.35\\ 14.94^*\\ 0.30\\ 0.04\\ 0.18\\ 2.91\\ 1.20\\ 11.67^*\\ 4.46\\ 10.03^* \end{array}$
Anabantidae (0.26% total annual catch) Ctenopoma multispine ^I	2	17	1	0	0	20	0.26
Mastacembelidae (0.04% total annual catch) Aethiomastacembelus vanderwaali ^I	0	0	0	3	0	3	0.04
Number of species Number of specimens Number of collections Number of specimens per collection	36 1 694 9 188	42 3 209 11 292	39 1 132 5 226	40 621 5 124	32 1 021 8 127	57 7 677 38 202	

* The seven most abundant species by sampling period

H = herbivore

I = invertivore

P = piscivore

^O = omnivorous scavenger

The Kavango River fishery was addressed by van der Waal (1991), Sandlund and Tvedten (1992), van Zyl (1992), Yaron et al. (1992), Hocutt and Johnson (1993) and Hay et al. (2000). These works included discussions of fishing methods used along the river and their selectivity, and of intensity of fishing activities, and estimates of total production. Data indicate that the complete fish biodiversity of the Kavango River constitutes the subsistence fishery. Clear signs of overexploitation are not evident, but lower frequencies of larger individuals in experimental and commercial catches may indicate otherwise (Skelton and Merron 1984, 1985, 1987, van der Waal 1991). Recently, escalation of the civil war in Angola and associated border activities in Namibia, while unfortunate for those involved, is expected to be beneficial to the fisheries.

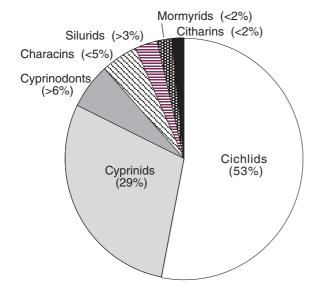
MATERIAL AND METHODS

Hocutt *et al.* (1994) made 80 collections along the Kavango River in 1992, including 38 samples in the floodplain, corresponding to rising flood conditions

(February), peak flooding (May and June), decreasing flow (September), and low flow conditions (November). The latter collections are analysed here, with the data repeated for 1991 (before) and 1993 (after) to create computer-generated graphics of annual trends (see Figs 4–7 later). Locations were determined with a Magellan 1000-Plus Global Positioning Satellite (GPS) unit. It must be emphasized that the remoteness of the region, the distance from the base in Windhoek (more than 1 000 km in some instances), the small size of the research team (2 persons), the high temperature (seasonally near 40°C), the state of flooding and the general lack of facilities were all mitigating circumstances to sampling. Supplemental information regarding the survey is provided in Hocutt *et al.* (1994).

Fish collections were primarily obtained using a small seine 1.5 m high and 3.2 m long, with 5 mm mesh. This gear was used in much the same manner that the Kavango people use traditional methods for fish capture, such as the *shikuku, tambi* and *sididi*. In other words, fish are herded into the seine by disturbing the vegetation or substratum that might provide refuge. Additionally, wire mesh fish traps, conceptually similar to a *sintunga*, and rotenone were occasionally used. All

A Decade of Namibian Fisheries Science South African Journal of Marine Science 23



454

Fig. 3: Dominant fish by family along the Kavango River floodplain in 1992

these techniques bias the catch (Hocutt 1978, 1981) towards smaller species that dominate bio-diversity or early life stages of larger species that, in combination, mimic catch in the local subsistence fishery.

Fish were preserved in 10% formalin immediately after collection and stored for 10 or more days to ensure proper hardening. They were then rinsed with freshwater before being transferred to 70% ethyl alcohol. All specimens were donated to the State Museum of Windhoek for cataloguing. Specimens were identified using Jubb (1967), Poll (1967), Jubb and Gaigher (1971), Skelton et al. (1985) and Bell-Cross and Minshull (1988). Similar to Merron and Bruton (1995), the taxonomically difficult genus Synodontis was treated as a single species for the purpose of this manuscript.

RESULTS AND ANNOTATED DISCUSSION OF INDIGENOUS FISH

A total of 7 677 specimens representing 14 families, 29 genera and 57 species was collected along the Kavango River floodplain during the five seasonal sampling periods in 1992 (Table I). The total number of species collected along the floodplain was fewer than encountered in the drainage during the same period

Fish family/ group	Rela	ative m	Relative			
group	Feb.	May	Jun.	Sep.	Nov.	abundance (%)
Cichlidae Cyprinidae Cyprinodontidae Characidae Siluriforms Mormyridae	70 22 4.8 1.5 1.5 0.2	53 31 4.8 5.0 2.0 0.8	32 46 9.0 4.0 3.0 3.0	50 19 8.3 2.2 5.6 11.8	50 18 8.1 12.0 7.8	53.3 28.9 6.2 4.8 4.3 2.0

Table II: Relative abundance of the dominant fish families by season from the Kavango River floodplain during 1992

(14 families, 33 genera, 62 species), or reported by others in the literature, but is reflective of their relative importance to the floodplain fishery. By comparison, Merron and Bruton (1995) recorded 65 species from the Okavango Delta, Botswana, over a period of three years. The following annotated discussion is structured such that each family of fish (or group) is addressed in descending order of total relative abundance. Total annual catch was dominated by the family Cichlidae (53.3%), and to a lesser extent by the Cyprinidae (28.7%, Table II, Fig. 3).

Cichlidae

The cichlids dominated the catch in 1992. The shallow floodplain refugia harboured an abundance of these fish, as members of this family made up more than half the total number collected. Seasonally, this group was most abundant during February and May as juveniles, and during November as young of year. As many cichlids migrate to and utilize floodplains for either spawning, nursery, refugia or ranging movements (Bell-Cross and Minshull 1988), it is not surprising to find such a preponderance of these fish during periods of relatively high flood.

Five genera and 13 species of cichlids were collected from the Kavango River. The southern mouthbrooder Pseudocrenilabrus philander was the most common species of the entire biota, accounting for nearly 15% of the total catch for the year. The redbreast tilapia Tilapia rendalli and the banded tilapia T. sparrmanii were the two next most abundant species, 11.67 and 10.03% of the total catch respectively. Pseudocrenilabrus philander was found during each sampling period, with greatest abundance during the February and May flood conditions, and least abundance during the reduced water levels of November. It thrived in the flooded, vegetated, shallow-water habitats

of the Kavango River. *Tilapia rendalli* and *T. sparr-manii* were found in 80% of the samples, and were represented during all sampling periods. The fewest individuals of both the redbreast and banded tilapia were taken during the June, September and November sampling periods, as floodwaters receded and habitats of choice became less available. Although predation and subsistence fishing may contribute to declining numbers, populations of both species rebounded with flooding.

The Okavango tilapia *T. ruweti* was much less common and more restricted in its distribution than *T. rendalli* and *T. sparrmanii*, representing less than 5.0% of the total yearly catch. Bell-Cross and Minshull (1988) observed that the Okavango tilapia is generally rare, but locally or seasonally common.

The Zambezi happy *Pharyngochromis acuticeps* was found in 75% of all samples and constituted some 4.35% of the total yearly catch. It was most abundant during the flood transition period from November through February.

The genus *Oreochromis* is represented in the study area by the threespot tilapia *O. andersonii* and the greenhead tilapia *O. macrochir*. Of the two, *O. andersonii* was more common, although virtually absent from June through November. *O. macrochir* was rare, only a single specimen being collected along the floodplain during this survey. This scarcity may be related to an annual shift or to gear selectivity. Hay *et al.* (2000) reported a much higher relative abundance of the species, although B. C. W. van der Waal (University of Venda, pers. comm.) noted the absence of these two species in traditional funnel trap catches. *Oreochromis* species appear to be replaced in importance in the upper Kavango River by *Tilapia* spp.

Three cichlids of the genus *Serranochromis* were collected along the floodplain, the piscivorous purpleface largemouth *S. macrocephalus* and nembwe *S. robustus* being somewhat prominent in the fish community. Both these species were found in more than half the samples taken and constituted 1.2-2.9% of the total yearly catch. The thinface largemouth *S. angusticeps* was uncommon in the Kavango River, most individuals being collected during June. Hay *et al.* (2000) collected all three species by gillnet.

Three *Sargochromis* species were collected during the 1992 survey. The green happy *S. codringtonii* and the pink happy *S. giardi* were encountered rarely. Only a single specimen of the rainbow happy *S. carlottae* was collected elsewhere in the drainage, but other workers have collected them with gillnets, so their relative abundance might be related to gear selectivity (Hay *et al.* 2000). Bell-Cross and Minshull (1988) state that all three species are important to the commercial gillnet fishery of the upper Zambezi system.

Two additional *Serranochromis (S. altus* and *S. thumbergi)* and one *Sargochromis (S. greenwoodi)* species are known from the Kavango River, Namibia/Angola (Skelton *et al.* 1985, Skelton and Merron 1987, Bell-Cross and Minshull 1988, van der Waal 1991, Hay *et al.* 2000), but were not found during this study. *Serranochromis altus* was described from the upper Zambezi River (Winemiller and Kelso-Winemiller 1991). *Serranochromis thumbergi* is common throughout the Okavango Delta (Merron and Bruton 1995), and *S. greenwoodi* is found in the upper river in Angola.

The banded jewelfish *Hemichromis elongatus* is the only other cichlid encountered in the Kavango. Similar to the upper Zambezi (Bell-Cross and Minshull 1988), *H. elongatus* tends to prefer rocky habitats, and it was absent in these samples of the Kavango floodplain.

Cyprinidae

The Cyprinidae, represented by three genera and 17 species, was the most speciose family along the floodplain, and it constituted 28.7% of the total yearly catch. The June sample yielded the highest proportion (45.8%) and diversity (15 of 17 species). November, the driest month, yielded only 187 specimens (18.3%) and 6 (of 17) species from the entire survey area.

The genus *Barbus* was represented by 15 species. The dashtail barb *B. poechii* was the most common cyprinid, found in more than half the samples and making up >7% of the total annual catch. It was the fourth most abundant species for the entire survey, and was represented in all sampling periods. It is perhaps more widely distributed in the Kavango River than the upper Zambezi, where it is considered only fairly common (Bell-Cross and Minshull 1988).

The straightfin barb *B. paludinosus* and the Beira barb *B. radiatus* were the two next most abundant and commonly collected cyprinids, each being in the top seven species collected during this floodplain survey. The Thamalakane barb *B. thamalakanensis* is another prominent cyprinid. Each species was relatively uncommon during months when the river was dropping (September and November), but increased in abundance at peak flood (May and June).

The spottail barb *B. afrovernayi* and hyphen barb *B. bifrenatus* were less common, although they were present during most seasons. The blackback barb *B. barnardi*, Barotse barb *B. barotseensis*, orangefin barb *B. eutaenia*, red barb *B. fasciolatus* and long-beard barb *B. unitaeniatus* were each collected on three of the five surveys, each in highest numbers

during flood conditions (February through June), as was the linespotted barb *B. lineomaculatus*.

Three *Barbus* species were collected infrequently and in such low numbers that they can be considered scarce: this group included what the authors identified as the broadstriped barb *B. annectens*, although this species was not recognized from the drainage by Skelton (1993); a single specimen of the upper Zambezi yellowfish *B. codringtonii*, collected by gillnet; and sicklefin barb *B. haasianus*. The copperstripe barb *B. multilineatus* and the upjaw barb *Coptostomabarbus wittei* were collected elsewhere in the Kavango River during this study, but not along the floodplain.

Two other cyprinids were collected along the Kavango River floodplain in the faster flowing rivulets: redeye labeo *Labeo cylindricus* and barred minnow *Opsaridium zambezense*. Numbers of *L. cylindricus* were lowest during the peak-flood months of May and June, and *O. zambezense* was most abundant during the rising flood of February. The upper Zambezi labeo *L. lunatus* was not collected along the floodplain, al-though it is considered rare in the study area (Hay *et al.* 2000); Merron and Bruton (1995) thought it preferred the perennial floodplain habitats of the Okavango Delta.

Cyprinodontidae

Ranked third as a group in relative abundance, with more than 6% of the total annual catch, this family is currently represented in the Kavango drainage by three species from the genus *Aplocheilichthys*: the meshscaled topminnow *A. hutereaui*, Johnston's topminnow *A. johnstoni* and the striped topminnow *A. katangae*. *A. johnstoni* was the most ubiquitous and abundant of the topminnows, ranked seventh in total relative abundance of all species collected and found in >80% of the collections. For each species, numbers peaked in May, the height of the flood. *A. hutereaui* and *A. katangae* were common and scarce respectively.

Characidae

Four species, each representing monotypic genera, constitute the characin family in the Kavango River: the striped robber *Brycinus lateralis*, the tigerfish *Hydrocynus vittatus*, the silver robber *Micralestes acutidens* and the slender robber *Rhabdalestes maunensis*. As a group these fish made up <5.0% of total annual catch by number. Seasonally, the characins peaked in May and November, representing 5 and

12% of the total catch during those months (Table II). The most common species of the family was M. acutidens. Bell-Cross and Minshull (1988) maintain the silver robber to be probably the most common species anywhere it occurs in Zimbabwe. It is considered locally abundant in the Kavango River. Brycinus lateralis was rather common also, peaking during the low flow conditions of November. Rhabdalestes maunensis was rare, only a single specimen being captured along the floodplain of the Kavango, but it is more common in the Delta. Tigerfish are open-water carnivores, and were assuredly more common than the samples indicate owing to gear selectivity. Juvenile tigerfish (<15 cm total length TL) were particularly noticeable in November in small flooded inlets and around vegetation beds. Merron and Bruton (1995) noted that the species was restricted to the riverine floodplain and perennial swamp environs of the Okavango Delta.

Siluriformes

There are five families of catfish in the Kavango River, three of which are represented by several species (Amphiliidae, Clariidae, Mochokidae) and two that are monotypic in Namibia (Claroteidae, Schilbeidae). The most common and abundant catfish are the mochokids, primarily of the genus Synodontis. Presumably, there are seven species of Synodontis in the Kavango River: leopard squeaker S. leopardinus, largespot squeaker S. macrostigma, largemouth squeaker S. macrostoma, spotted squeaker S. nigromaculatus, S. thamalakanensis, S. vanderwaali and the upper Zambezi squeaker S. woosnami (Skelton and White 1990). Collectively, Synodontis spp. were found at more than half the sample localities and were collected during all sampling periods. The final mochokid collected during the study was the Okavango suckermouth catlet Chiloglanis fasciatus, which was considered rare along the floodplain.

The silver catfish *Schilbe intermedius* is the only member of the family Schilbeidae in Namibia. It was common spatially and seasonally, with its highest relative abundance during the low-flow conditions of September and November. Bell-Cross and Minshull (1988) suggested that predation pressure could dictate its relative abundance.

The family Clariidae was represented by three species of the genus *Clarias*: the sharptooth catfish *C. gariepinus*, the blunttooth catfish *C. ngamensis* and the snake catfish *C. theodorae*. Collectively, the clariids were taken with regularity during the study, with highest numbers during flooding conditions. Their abundance was likely related to gear selectivity. Bell-

2001

Cross and Minshull (1988) found each species to be numerous in Zimbabwe, with *C. gariepinus* the most common. Merron (1993) described the unusual packhunting behaviour of *C. gariepinus* and *C. ngamensis* in relation to seasonal flooding in the Delta. Three additional clariid catfish are known from the Kavango River in Namibia (Skelton *et al.* 1985, Bell-Cross and Minshull 1988, Hay *et al.* 2000) but were not collected during this study. They are the smoothhead catfish *Clarias liocephalus*, the broadhead catfish *Clariallabes platyprosopos* and the blotched catfish *C. stappersii*.

The family Amphiliidae is represented in the Kavango River by three cryptic species: the stargazer mountain catfish *Amphilius uranoscopus*, the Chobe sand catlet *Leptoglanis dorae* and the spotted sand catlet *L. rotundiceps* (Skelton 1993). The amphiliids were along the floodplain, *L. dorae* and *L. rotundiceps* each being represented by a single specimen. No *A. uranoscopus* were caught.

The Zambezi grunter *Parauchenoglanis ngamensis* has recently been placed in the family Claroteidae (Skelton 1993). The species is locally common in the Kavango River, but not along the floodplain, only two specimens being collected during this study.

Mormyridae

This family is represented in the Kavango River by six species in five genera: the slender stonebasher Hippopotamyrus ansorgii, the Zambezi parrotfish H. discorhynchus, the bulldog Marcusenius macrolepidotus, the western bottlenose Mormyrus lacerda, the churchill Petrocephalus catostoma and the dwarf stonebasher Pollimyrus castelnaui. Collectively, the mormyrids constituted some 2% of the total number of fish collected. The bulldog was the most abundant mormyrid along the floodplain, followed by the dwarf stonebasher and the churchill. The Zambezi parrotfish and the western bottlenose were less common, and the slender stonebasher was rare. Mormyrid numbers were at their least during the low flows of November through the increasingly flooded conditions of February, but they peaked during September, when they represented 8.5% of all fish collected. It can therefore be concluded that the floodplain vegetation is critical to their life history.

Distichodontidae

The citharines in the Kavango River are represented by three species in two genera: the dwarf citharine

Hemigrammocharax machadoi, the multibar citharine H. multifasciatus and the broadbarred citharine Nannocharax macropterus. Of the three, the multibar citharine was the commonest along the floodplain, concurring with Bell-Cross and Minshull's (1988) findings in Zimbabwe; it was locally abundant in the Kavango, with highest abundance during the peak of flood, May and June. The dwarf citharine is considered uncommon, although Bell-Cross and Minshull (1988) found it to be as numerous as the multibar citharine, and fairly well distributed where swampy conditions prevail in Zimbabwe river systems. It was prevalent during the peak flood conditions of May through dropping water levels of September. Nannocharax macropterus is known in this study from a single individual collected during May.

Anabantidae

The manyspined climbing perch *Ctenopoma multi-spine* was the only member of this family collected during the survey; it was most prevalent during May. A second species in this family (the blackspot climbing perch *Microctenopoma intermedium*) is known from the Kavango and Okavango Delta (Skelton *et al.* 1985, Skelton 1988, Merron and Bruton 1995), but it was not collected during this study.

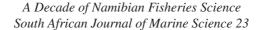
Mastacembelidae

Two species of spiny eels are known from the Kavango River, both in the genus *Aethiomastacembelus*: the shorttail spiny eel *A. frenatus* and the ocellated spiny eel *A. vanderwaali*; the two species prefer vegetated and rocky habitats respectively (C. Hay, MFMR, pers. comm.). The former was taken only outside the floodplain study area, but the latter is considered rare along the floodplain, based on frequency of occurrence.

Hepsetidae

The single member of this family, the Kafue pike *Hepsetus odoe*, was rare during this study, but this is probably a reflection of gear selectivity based on its increased occurrence in recreational angling efforts (P. and L. Kibble, Rundu, pers. comm.). Bell-Cross and Minshull (1988) found *H. odoe* to be uncommon in Zimbabwe when coexisting with tigerfish, but extremely numerous in areas devoid of *H. vittatus*. Rather than a reflection of competition, the presence

457



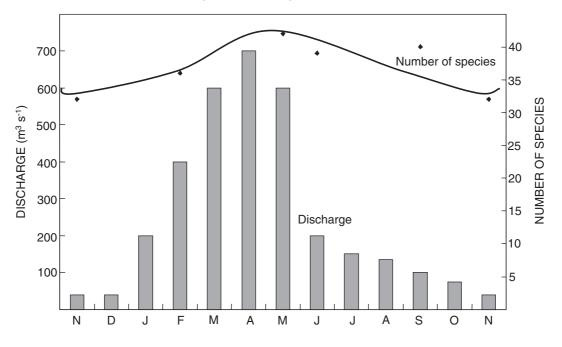


Fig. 4: Seasonal trends in biodiversity v. flood stage in the Kavango River floodplain in 1992

of pike in the absence of tigerfish is more likely explained by their preference for well-vegetated systems and seasonal floodplains (Merron and Bruton 1995).

DISCUSSION

Despite the fact that floodplain rivers constitute the basis for up to 45% of Africa's inland fisheries (Welcomme 1979a) and that Africa's floodplain fisheries are subsistence or artisanal in nature, hardly any data exist on cause/effect relationships. This statement is further underscored by the paucity of recent information on African riverine ecology outside South Africa, which itself generally lacks floodplain systems similar to that described here. Works that do exist are typically scholarly overviews (e.g. Welcomme 1979 a, b, Lowe-McConnell 1987), dated or written in popularized fashion (Merron and Bruton 1989). Davies et al. (1993) stated that there had been little research "...to establish the importance of fish populations in the functioning of river ecosystems" in Africa. Ecologically based research is needed to gain further understanding of the species and community level processes that regulate fish community dynamics (Welcomme 1979b,

Yamaoka 1991).

Six terrestrial communities and three aquatic plant communities have been identified with the Pongola River floodplain, serving respectively as allochthonous and autochthonous inputs into the system (Heeg and Breen 1982). Grasses around the pans were highly productive, yielding up to 23 kg ha⁻¹ day⁻¹ of dry mass, much of it transformed by grazing cattle and hippopotamus, permitting its re-entry into the system. This situation is akin to that of the Kavango floodplain, where herds of cattle (replacing natural herbivores) seasonally graze the vegetation and transform it, making it available for the next seasonal rains. The Kavango drainage has had hardly any impact on it other than localized deforestation, some overgrazing and organic enrichment.

2001

There is disagreement in the literature as to what factors most influence fish living in seasonably varying environments. For instance, temperature is generally considered as a controlling factor of activity in poikilotherms (Fry 1947), particularly in terms of reproductive or migratory behaviour. Temperature, however, is relatively more consistent in tropical streams and is therefore considered to be less a governing factor of fish behaviour than in temperate catchments (Lowe-McConnell 1987), although streams at higher elevation

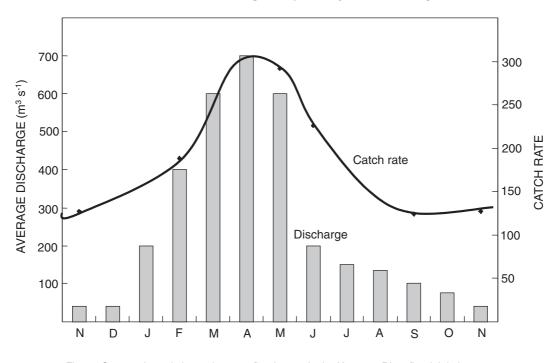


Fig. 5: Seasonal trends in catch rate v. flood stage in the Kavango River floodplain in 1992

can experience substantial seasonal shifts. Longitudinal migrations of tropical fish and their reproductive cycles in Africa may well be timed in relation to seasonal flooding (Bruton and Jackson 1983). For instance, Merron and Bruton (1989) noted pre-flooding migration "runs" of sharptooth catfish and tigerfish in the Okavango Delta, whereas Jackson and Coetzee (1982) reported post-flooding spawning runs of the mud mullet *Labeo umbratus*. Mormyrids such as the Zambezi parrotfish and the bulldog M. macrolepidotus migrate up streams in schools during the flood season (Bell-Cross and Minshull 1988, Bowmaker 1973). In floodplain environments, it is thought that a lateral migration of fish will accompany inundation of newly flooded areas, which then act as sites of feeding, reproduction, nurseries, shelter or refugia (Bruton and Jackson 1983).

Figures 4–7 indicate a pronounced structural and functional response of the Kavango fish community to the alternating flood and drought conditions in the river, with lowest diversity and fewest specimens during the low flow months, October–December, but increasing thereafter through May, the month of peak flooding.

The reproductive strategies of some Kavango fish

were in advance of flooding in January/February. For instance, young K-selected piscivorous *Serranochromis* spp. and tigerfish appeared in November during low flows, growing to juveniles by February (Figs 6, 7). Among the herbivores, *T. rendalli* bred earlier than *T. sparrmanii*, young occurring in November and February respectively. Numbers of redbreast tilapia peaked during February, whereas numbers of *T. sparrmanii* did so in May.

The ubiquitous r-selected invertivores, dominated by the cyprinids, were in relative synchrony with flooding and the stimulation of littoral zone plant growth (Figs 6, 7). In terms of relative abundance, they peaked in May (65%), June (77%) and September (68%), during the height of flooding, and were available as prey to young piscivores (Fig. 7). Other r-selected invertivores, such as the mormyrids, appeared to lag slightly behind the cyprinids in their use of the floodplain for reproduction and nursery areas, with highest relative abundance in June (3%) and September (11%; Table II). The r-selected *P. philander* was a major component of the catch during the whole year.

Hocutt *et al.* (1994) provided the criteria for subdividing the fish community into trophic levels as a preliminary step to calculating an Index of Biotic

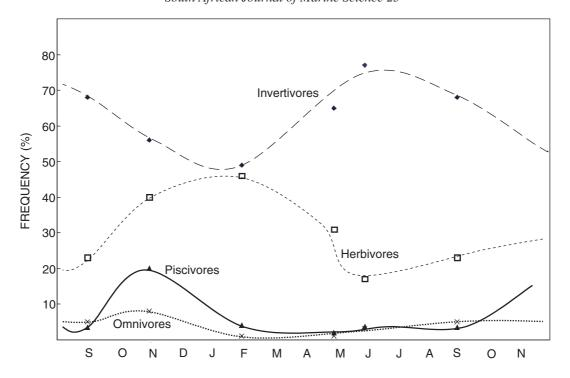


Fig. 6: Seasonal trends in trophic levels of fish along the Kavango River floodplain in 1992 (piscivores × 10)

Integrity (IBI). They noted that relative abundance of herbivores was highest from November through February, but was lower from May through June, increasing in September (their Fig. 6). This inferred an inverse relationship with the invertivores, which peaked in importance during May and June, decreasing in September. This led Hocutt *et al.* (1994) to suggest that invertivores and herbivores might spatially and temporally replace one another. However, in retrospect, it is better to interpret the data as indicating the seasonal swamping of the system with young-of-the-year, rselected, (largely) ephemeral invertivores, especially cyprinids, rather than their straight replacement of herbivores.

The trend of omnivorous scavengers represented by the silurid catfish was counter to that of other fish, i.e. they were minor components of the fish community on a rising flood, February through May (Table II). However, they increased in number during decreasing flow, rising to 8% of November's catch. The data support the contention that scavengers lag herbivores and invertivores in the annual flood cycle. Oddly, hardly any young-of-the-year silurids were collected.

Serafy (1992) reviewed much of the literature rela-

tive to fish distributions in seasonally fluctuating environments of the northern hemisphere. He surmised that there might not be a direct dependence of fish biomass on aquatic vegetation, i.e. that fish might simply concentrate in these areas. He gave a number of examples indicating that fish populations are not necessarily adversely affected by the reduction or disappearance of macrophytes. However, none of his examples considered a tropical floodplain river environment such as the Kavango, with its characteristic shifting sand substratum between two well defined banks that collectively contribute to a rather sterile mid-channel condition that continues until the floodplain floods laterally (Welcomme 1979a). This in turn stimulates plant growth and enhances the success of fish populations through a number of direct and indirect pathways.

2001

The high macrophyte growth in the Kavango River littoral zone serves as nesting areas, feeding zones and refugia for most fish species, few having a true affinity for the more open and structureless midchannel. The vegetation itself acts as a mineral and nutrient sink, Kavango water having minimal levels of conductivity (e.g. <40 μ mS cm⁻¹ and nutrients during

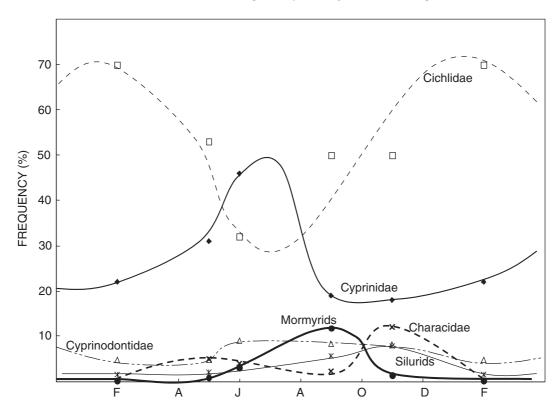


Fig. 7: Seasonal trends by family of fish along the Kavango River floodplain in 1992

flooding conditions; Hay *et al.* 2000). Phytoplankton productivity is considered negligible, but its true significance requires assessment.

Pertinent questions are where does the fish community go during low flow conditions, and from where is it derived during the rising flood? The results presented here do not adequately depict the virtual vanishing of species and overall numbers during conditions of low flow; e.g. a relatively large number of species (32) was taken from the Kavango during November, but that total comes from combining all the species taken from all stations sampled that month, with each station contributing few fish to sampling effort. In peak flow conditions the same number of species could occur at each station.

The synthesis of Lowe-McConnell (1987) predicts that many floodplain fish will exhibit (a) greatly fluctuating populations, (b) short life cycles with early maturation and rapid growth, and (c) seasonal reproductive cycles, with predominant r-type selection. These characteristics of the Kavango invertivore fauna, combined with the magnitude of the subsistence fishery, dictates that high productivity on the rising flood will be followed by high total mortality (natural plus fishing) during the flood subsidence. Downstream drift of fish during flooding has been considered the primary inoculum for fish breeding and productivity in the Kavango floodplain, especially for small rselected species. However, shoreline vegetation, including root systems, undercut banks and oxbow lagoons/pools might be refugia that also make significant contributions. This phenomenon needs to be explored.

SUMMARY

This single year of information for the Kavango River is unique and provides the first, albeit cursory, examination of fish community dynamics and cause:effect relationships in this floodplain system above the

Okavango Delta. The data, in combination with the historical literature base and the recent publications of Hocutt et al. (1994), Hay (1995) and Merron and Bruton (1995), give new insight to the functioning of this important transboundary river.

The major trends of the fish community in relation to the flood cycle and emergence of littoral zone vegetation were (a) the timing of peak diversity and productivity; (b) seasonality of the piscivores, herbivores, invertivores and omnivores; and (c) the overall dominance (and importance) of cichlids and cyprinids. It is thought that, despite the overall richness of other families, cichlids dominate annual catch because they occupy (a) three different trophic levels (piscivore, herbivore and invertivore) and (b) the full spectrum of reproductive strategies, from r- through K-selection.

If it can be assumed that flooding is the primary driver of floodplain (fisheries) productivity as indicated here, then it should be considered that the degree and timing of the annual flooding cycle is variable. Therefore, the answer to a fundamental question remains obscure: is productivity dependent upon the annual flood or the magnitude of flooding from the previous year(s)? Intuitively, it is both.

As stated here in support of the flood pulse concept (Junk et al. 1989), it is likely that the success of fish in a given year is reliant upon the annual magnitude of littoral zone flooding that stimulates primary production, which in turn serves for food, shelter, etc. However, the success of annual aquatic macrophyte production is dependent not only upon the height and duration of the current flood stage, but the availability of detritus and nutrients through decomposition from the previous year(s) of flooding as well.

Finally, once these data are interpreted in terms of (1) the local Kavango population and their everincreasing subsistence/nutritional needs, and (2) the prospects of various schemes of water resource utilization, it is clear that nothing short of a sound basinwide management agenda is required.

ACKNOWLEDGEMENTS

This research was carried out through (a) the Historically Black Colleges and Universities (HBCU) subprogram of the U.S. Agency for International Development, Contract DAN-5053-G-00-1048-00, and (b) a Senior Fulbright Research Fellowship (U.S. Information Agency) awarded to the senior author while with the University System of Maryland. These programs were conducted in affiliation with the Multi-Disciplinary Research Centre (MRC) of the

University of Namibia (UNAM) and the Namibian Ministry of Fisheries and Marine Resources. Appreciation is extended to both the former administration of the MFMR (the late Dr R. Kankondi, former Permanent Secretary, and Dr J. Jurgens) as well as the current administration (Hon. Minister A. Iyambo, Permanent Secretary Nangula Mbako and Dr B. W. Oelofsen, Director of Fisheries) for their support of the research programme. Also, our personal gratitude is extended to Drs B. J. van Zyl and C. Hay of MFMR for their camaraderie in the field and full assistance while conducting the study, and to Drs Hay and B. C. W. van der Waal for their useful reviews of the draft manuscript. Lastly, special recognition is extended to Liz and Pete Kibble of Rundu for their generosity, support, home, garaging services and companionship in the Kavango province, all making the study more personally rewarding.

LITERATURE CITED

- BALDWIN, G. L. 1991 Mission report: Botswana. Unpublished Report, United Nations Development Programme: 7 pp. (mimeo).
- BELL-CROSS, G. 1968 The distribution of fishes in central Africa. Fish. Res. Bull. Zambia 4: 3–20. CROSS, G. 1972 — The fish fauna of the Zambezi River
- BELL-CROSS, G. 1972 system. Arnoldia Rhod. 5(29): 1-19.
- BELL-CROSS, G. 1976 The Fishes of Rhodesia. Salisbury [Harare]; National Museums and Monuments of Rhodesia: 258 pp
- BELL-CROSS, G. and J. L. MINSHULL 1988 The Fishes of Zimbabwe. Harare; National Museums and Monuments of Zimbabwe: 294 pp.
- BETHUNE, S. 1991 Kavango River wetlands. Madoqua 17: 77-112
- BOWMAKER, A. P. 1973 Potamodromesis in the Mwenda River, Lake Kariba. In Man-Made Lakes: their Problems and Environmental Effects. Ackerman, W. C., White, G. F. and E. B. Worthington (Eds). Geophys. Monogr. Ser. 17: 159-164.
- BOWMAKER, A. P., JACKSON, P. B. N. and R. A. JUBB 1978 - Freshwater fishes. In Biogeography and Ecology Southern Africa. Werger, M. A. (Ed.). Monogr. Biol. 31: 1181-1230.
- BREEN, C. M., CAMBRAY, J. A., CHUTTER, F. M., DAY, J. A., DE MOOR, F. C., HEEG, J., O'KEEFE, J. H. and K. F. WALKER 1984 — Stream regulation. In Limnological Criteria for Management of Water Quality in the Southern Hemisphere. Hart, R. C. and B. R. Allanson (Eds). *Rep. S. Afr. natn. Sci. Progms* **93**: 31–63. BRUTON, M. and P. B. N. JACKSON 1983 — Fish and fisheries of
- wetlands. J. limnol. Soc. sthn Afr. 9(2): 123-133.
- CASTELNAU, F. de 1861 Memoire sur les Poissons de l'Afrique *Australe*. Paris; J-B Bailliere: 73 pp. CRASS, R. S. 1962 — Physical barriers and the dispersion of fresh-
- water fishes, with particular reference to Natal. Ann. Cape Prov. Mus. 2: 229–282.
- DAVIES, B. R., O'KEEFE, J. H. and C. D. SNADDON 1993 A Synthesis of the Ecological Functioning, Conservation and

2001

Management of South African River Ecosystems. Pretoria; Water Research Commission: 232 pp.

- FRY, F. E. J. 1947 Effects of the environment on animal activity. Publ. Ont. Fish. Res. Lab. 68: 1-62 (University of Toronto Studies in Biology, Series 5).
- GABIE, V. 1965 Problems associated with the distribution of freshwater fishes of southern Africa. S. Afr. J. Sci. 61(11): 383 - 391
- GAIGHER, I. G. and R. M. C. POTT 1973 Distribution of fishes in southern Africa. S. Afr. J. Sci. **69**: 25–27. GREENWOOD, P. H. 1983 — The zoogeography of African fresh-
- water fishes: bioaccountancy or biogeography? In Evolution, Time and Space: the Emergence of the Biosphere. Simms, R. W., Price, J. H. and P. E. S. Whalley (Eds). Syst. Zool. Spec. 23: 179–199.
- HAY, C. J. 1995 The development of a data base for the assessment of the biotic integrity and sustainable utilisation of the Okavango River, Namibia. Ph.D. thesis, Rand Afrikaans
- University: 236 pp. C. J., NAESJE, T. F., BREISTEIN, J., HARSAKER, K., KOLDING, J., SANDLUND, O. T. and B. J. VAN ZYL 2000 HAY, C Fish populations, gill net selectivity, and artisanal fisheries in the Okavango River, Namibia: recommendations for a sustainable fishery. Project Report Norwegian Institute for Nature Research (NINA) and Norwegian Institute for
- Nature Research (NINA) and Norwegian Institute for Cultural Research (NIKU) 10: 133 pp.
 HAY, C. J., VAN ZYL, B. J., VAN DER BANK, F. H., FERREIRA, J. T. and G. J. STEYN 1999 The distribution of fresh-water fish in Namibia. *Cimbebasia* 15: 41–63.
 HEEG, J. and C. M. BREEN 1982 Man and the Pongola flood-plain. *Rep. S. Afr. natn. Sci. Progms* 56: 117 pp.
 HOCUTT, C. H. 1978 Fish. *Prog. Rep. U.S. Fish. Wildl. Serv. Biol. Serv.* FWS/OBS-78/30: 80–103.
 HOCUTT, C. H. 1981 Fish as indicators of biological integrity.

- HOCUTT, C. H. 1981 Fish as indicators of biological integrity. Fisheries, Bethesda 6(6): 28–31. HOCUTT, C. H., JOHNSON, P. N., HAY, C. [J.] and B. J. VAN ZYL
- 1994 -- Biological basis of water quality assessment: the Kavango River, Namibia. Rev. Hydrobiol. Trop. 27(4): 361-384.
- HOCUTT, C. H. and P. N. JOHNSON 1993 Fisheries resource assessment of the Kavango and Caprivi provinces, Namibia. Final Report, USAID Project DAN-5053-G-00-1048-00:
- 271 pp. JACKSON, P. B. N. 1962 Ecological factors affecting the distribution of freshwater in tropical southern Africa. Ann. Cape Prov. Mus. 2: 223-228.
- JACKSON, P. B. N. and P. W. COETZEE 1982 Spawning behaviour of *Labeo umbratus* (Smith) (Pisces: Cyprinidae). S. Afr. J. Sci. **78**: 293–295. JUBB, R. A. 1964 — Freshwater fishes and drainage basins. S. Afr:
- J. Sci. 60: 17-21.
- JUBB, R. A. 1967 Freshwater Fishes of Southern Africa. Cape Town; Balkema: 248 pp. JUBB, R. A. and F. L. FARQUHARSON 1965 — The freshwater
- fishes of the Orange River drainage basin. S. Afr. J. Sci. 61: 118 - 125
- JUBB, R. A. and I. G. GAIGHER 1971 Checklist of the fishes of Botswana. Arnoldia Rhod. 5: 1-22.
- JUNK, W. J., BAYLEY, P. B. and R. E. SPARKS 1989 The flood pulse concept in river-floodplain systems. In Proceedings of the International Large River Symposium (LARS), Honey Harbour, Ontario, September 1986. Dodge, D. P. (Ed.). Can. Spec. Publ. Fish. aquat. Sci. 106: 110–127. LOWE-McCONNELL, R. H. 1987 — Ecological Studies in Tropical
- Fish Communities. Cambridge; University Press: 382 pp.
- MERRON, G. S. 1991 The ecology and management of the fishes of the Okavango Delta, Botswana, with particular reference to the role of the seasonal flood. Ph.D. thesis,

Rhodes University, Grahamstown: 171 pp.

- MERRON, G. S. 1993 -- Pack-hunting in two species of catfish, Clarias gariepinus and C. ngamensis, in the Okavango Delta, Botswana. J. Fish Biol. **43**: 575–584. MERRON, G. S. and M. N. BRUTON 1985 — Progress report for
- the Okavango Fisheries Research Programme for 1985.
- InvestI Rep. J. L. B. Smith Inst. Ichthyol. 17: 18 pp. MERRON, G. S. and M. N. BRUTON 1989 Recent fisheries research in the Okavango Delta. S. Afr. J. Sci. 85: 416-417.
- MERRON, G. S. and M. N. BRUTON 1995 Community ecology and conservation of the fishes of the Okavango Delta, Botswana. Environ. Biol. Fishes 43: 109-119.
- MINSHULL, J. L. 1985 A collection of fish on the lower Okavango Swamp, Botswana, with comments on aspects of their ecology. Arnoldia Zimb. 9: 287–290.
- PELLEGRIN, J. 1936 Contribution a l'ichthyologie de l'Angola. Arq. Mus. Bocage, Lisboa 7: 45-62.
- POLL, M. 1967 Contribution a la fauna ichthyologique de l'Angola. Publ. Cult. Comp. Diam. Angola **75**: 508 pp. SANDLUND, O. T. and I. TVEDTEN 1992 — Pre-feasibility
- study on Namibian freshwater fish management. Oslo; NORAD: 46 pp. SERAFY, J. E. 1992 — Fish assemblages and macrophytes: quan-
- titative investigations in tidal freshwater Chesapeake Bay. Ph.D. dissertation, University of Maryland: 261 pp.
- SKELTON, P. H. 1993 Freshwater Fishes of Southern Africa.
- Harare; Southern Book Publishers: 388 pp. SKELTON, P. H., BRUTON, M. N., MERRON, G. S. and B. C. W. VAN DER WAAL 1985 The fishes of the Okavango drainage system in Angola, South West Africa and Botswana: taxonomy and distribution. Bull. J. L. B. Smith Inst. Ichthyol. 50: 1–21
- SKELTON, P. H., HOCUTT, C. H., BRUTON, M. N. and G. S. MERRON 1983 Report on the December 1982 expedition to Lake Ngami, Botswana. Investl Rep. J. L. B. Smith Inst. Ichthyol. 5: 6 pp.
- SKELTON, P. H. and G. S. MERRON 1984 The fishes of the Okavango River in South West Africa, with references to the possible impact of the Eastern National Water Carrier on fish distribution. Unpublished Investigational Report of the J. L. B. Smith Institute of Ichthyology 9: 32 pp. (mimeo). SKELTON, P. H. and G. S. MERRON 1985 — A second survey
- of the fishes of the Okavango River in South West Africa, with references to the possible impact of the Eastern National Water Carrier on fish distribution. Unpublished Investigational Report of the J. L. B. Smith Institute of Ichthyology 14: 26 pp. (mimeo). SKELTON, P. H. and G. S. MERRON 1987 — A third survey of
- the fishes of the Okavango River in South West Africa, with references to the possible impact of the Eastern National Water Carrier on fish distribution. Unpublished Investigational Report of the J. L. B. Smith Institute of
- Ichthyology 24: 21 pp. (mimeo). SKELTON, P. H. and P. N. WHITE 1990 Two new species of *Synodontis* (Pisces: Siluroidei: Mochokidae) from southern Africa. Ichthyol. Explor. Freshwat. 1(3): 277-287
- SMITH, P. A. 1976 An outline of the vegetation of the Okavango drainage. In Proceedings of a Symposium on the Okavango Delta and its Future Utilization, Gaborone, August/ September 1976. Gaborone, Botswana; The Botswana Society: 93–112. STATZNER, B. and B. HIGLER 1985 — Questions and comments
- on the river continuum concept. Can. J. Fish. aquat. Sci. **42**: 1038-1044.
- STUCKENBURG, B. R. 1969 Effective temperature as an ecological factor in southern Africa. Zoologica Afr. 4: 145-197.
- VAN DER WAAL, B. C. W. 1987 Preliminary report on fishery

A Decade of Namibian Fisheries Science South African Journal of Marine Science 23

development in Kavango. Department of Agriculture and Forestry, Kavango Government Service: 199 pp. + 6 Tables (mimeo).

- (mimeo).
 VAN DER WAAL, B. C. W. 1991 A survey of the fisheries in Kavango, Namibia. Madoqua 17(2): 133–122.
 VANNOTE, R. L., MINSHALL, G. W., CUMMINS, K. W., SEDELL, J. R. and C. E. CUSHING 1980 The river continuum concept. Can. J. Fish. aquat. Sci. 37: 130–137.
 VAN ZYL, B. J. 1992 A fish ecological study of the Okavango and Kunene rivers with a special reference to fish production. Ph.D. thesis, Rand Afrikaans University: 380 pp.
 WELCOMME, R. L. 1979a Fisheries Ecology of Tropical Floodplain Rivers 1 and Compared 217 pp.
- Floodplain Rivers. London; Longman: 317 pp.
- WELCOMME, R. L. (Ed.) 1979b Fishery management in large rivers. *F.A.O. Fish. tech. Pap.* 194: 60 pp.
 WINEMILLER, K. L. and L. C. KELSO-WINEMILLER 1991 *Serranochromis altus*, a new species of piscivorous cichlid Pinre and Serranochromis altus, a construction of the product of the pr (Teleostei: Perciformes) from the upper Zambezi River. *Copeia* **1991**(3): 675–686.
- Copeta 1991(3): 675–686.
 YAMAOKA, K. 1991 Feeding relationships. In Cichlid Fishes: Behaviour, Ecology, and Evolution. Keenleyside, M. H. A. (Ed.). London; Chapman & Hall: 151–172.
 YARON, G., JANSSEN, G. and U. MAAMBERUA 1992 Rural Development in the Okavango Region of Namibia: an Assessment of Needs, Opportunities and Constraints. Wird healt, Complexe Magnifuer, 245 end Windhoek; Gamsberg Macmillan: 245 pp.