A DRAFT SCOPING REPORT ON THE ENVIRONMENTAL IMPACT ASSESSMENT FOR MINERAL EXPLORATION ACTIVITIES ON EPL 8102, CENTRAL NAMIBIA

Impala Environmental Consulting

Tel: 0856630598 eia@impalac.com www.impalac.com



ENVIRONMENTAL ASSESSMENT FOR MINERAL EXPLORATION ON EPL 8102, CENTRAL NAMIBIA

EXECUTIVE SUMMARY

1. Introduction

1.1 Overview

The proponent, Brines Mining Exploration Namibia (Pty) Ltd, acquired exclusive prospecting licence (EPL) 8102 from the Ministry of Mines and Energy. The proposed project aims to undertake mineral exploration activities for Lithium. Impala Environmental Consulting was appointed by the proponent to undertake an Environmental Assessment (EA) and Environmental Management Plan (EMP) for the proposed mineral exploration project.

1.2 Location

The mineral license is located 110 km southeast of Windhoek. The coordinates for the center of the area are 17.492731 and -23.738185. It covers farms Alwynkoppies, Battle, Benoud, Bo-Plaas, Einop, Ella, Gous, Groenveld, Imperani, Itaga, Kubugas, Kunineib, Kurunap, Lekkerwater, Lindenhof, Madube, Madube, Munyu, Petrusdal, Pokweni, Ponjola, Rotsvas, Selderus, Sover, Stryfontein, Sukses, Tsumis, and Wildernis.

1.3 Environmental Assessment Requirements

The Environmental Regulations procedure (GN 30 of 2012) stipulates that no mining and mineral exploration activities may be undertaken without an environmental clearance certificate. As such, an environmental clearance certificate must be applied for in accordance with regulation 6 of the 2012 environmental regulations. It is imperative that the environmental proponent must conduct a public consultation process in accordance with regulation 21 of the 2012 environmental procedure, produce an environmental scoping report and submit an Environmental Management Plan for the proposed mineral exploration activities.

ENVIRONMENTAL ASSESSMENT FOR MINERAL EXPLORATION ON EPL 8102, SOUTHERN NAMIBIA

FINAL SCOPING REPORT

Table of Contents

EXECUTIV	E SUMMARY	1
1. Introduct	ion	7
1.1 Projec	ct Background	7
1.1.1	Mineral Licence Tenure	8
1.1.2	Environmental Consultant	8
1.1.3	Proponent of the Proposed Project	8
1.2 Pro	ject Location	
1.2.1	EPL 8102	
1.3 Infr	astructure and Services	12
1.3.1	Electricity	
1.3.2	Water Supply	12
1.3.3	Refuse and Waste Removal	
1.3.4	IT Systems and Communication	12
1.3.5	Security and Fencing	12
1.3.6	Buildings	
1.3.7	Roads	
1.3.8	Mobile Equipment	
1.3.9	Fuel Distribution, storage and supply	
1.3.10	Storage of Lubrication and consumables	
1.3.11	Fire Fighting Provision	
1.4 Env	vironmental Impact Assessment Requirements	
1.5 Pu	pose of the Scoping Report	14
1.6 Ter	ms of Reference	14
1.6.1	Environmental Assessment Approach and Methodology	
1.6.2	List of Specialist Studies Undertaken	
1.7 Ne	ed and Desirability	
1.7.1	Need of the Exploration Project	
1.7.2	Alternatives	

2	Sur	nmary of applicable legislation	21
	2.1	Environmental Management Act of 2007	21
	2.2	The Minerals Prospecting and Mining Act of 1992	21
	2.3	Water Resources Management Act of 2004	21
	2.4	Nature conservation ordinance, ordinance No. 4 of 1975	22
	2.5	National Heritage Act, 2004 (Act No. 27 of 2004)	22
	2.6	Petroleum Products and Energy Act No. 13 of 1990	22
	2.7	Forest Act, No. 12 of 2001	23
	2.8	Atmospheric Pollution Prevention Ordinance 11 of 1976	23
	2.9	Hazardous Substance Ordinance, No. 14 of 1974	24
	2.10	Namibian Water Corporation (Act 12 of 1997)	24
	2.11	Public and Environmental Health Act, 2015	24
	2.12	Agricultural (Commercial) Land Reform Act 6 of 1995	24
3	Des	cription of Proposed Mineral exploration Project	25
	3.1	Introduction	25
	3.2	Techniques for Mineral Exploration	25
	3.2.	1 Target Generation	25
	3.2.	2 Drilling	26
	3.2.	3 Resource Evaluation	27
	3.2.	4 Resource Definition	27
	3.3 La	abour Requirements	27
4	Des	cription of the Current Environment	28
	4.1	Introduction	28
	4.2	Climatic Conditions	28
	4.2.	1 Temperature	28
	4.2.	2 Precipitation	29
	4.2.	3 Wind	30
	4.2.	4 Humidity	31
	4.3	Air Quality	32
	4.4	Geology	33
	4.5	Hydrogeology and Water Resources	35
	4.6	Flora	36
	4.7	Fauna	38
	4.7.	1 Introduction	38

	4.7.2	Amphibians	38
	4.7.3	Mammals	39
	4.7.4	Reptiles	41
4.	8 Avit	auna (Birds)	41
4.	9 Arc	haeology and Heritage Sites	42
4.	10 S	ocio-Economic Environment	42
	4.10.1	Demographics of Rehoboth	42
	4.10.2	Social Economic Impact	43
5.	Asses	ssment of Impacts	44
5.	1. Overa	all socio-economic benefits and issues	45
	5.1.1. S	ocio-economic benefits	45
5.	2. Miner	al Exploration phases and associated issues	46
	5.2.1. N	lapping and Geophysical Survey Phase of the Project	46
	5.2.2. D	rilling Phase of the Project	48
6. E	nvironm	ental Management Plan	52
6.	1 Overv	iew	52
6.	2 Enviro	nmental Management Principles	52
6.	3 Impac	ts on the Bio-physical Environment	54
	6.3.1 lm	pacts on Archaeological Sites	54
	6.3.2 lm	pacts on Fauna	55
	6.3.3 Im	pacts on Avifauna	56
	6.3.4 Im	pact on Vegetation	56
	6.3.5 lm	pacts of Alien invasive Plants	56
	6.3.6 lm	pacts on Socio-Economic	57
	6.3.7 Vi	sual Impacts	57
	6.3.8 Us	se of Natural Resources	58
	6.3.9 G	eneration of Solid Waste	58
	6.3.10 N	loise	58
	6.3.11 <i>A</i>	Air Quality	59
		nary of Environmental Management Plan during construction, operation	
6.	5 Mor	nitoring, Auditing and Reporting	63
	6.5.1 In	spections and Audits	63
	6.5.2	Environmental Management System Framework	64

6.6 Clo	sure Plan	67
6.6.1	Alternatives Considered	67
6.6.2	Preferred Alternative: Rehabilitation/ Backfill of boreholes	68
6.6.3	Closure Assumptions	69
6.6.4	Closure and Rehabilitation Activities	69
7. Public Pa	articipation Process	73
8. Conclusi	on	74
9. Reference	es	75
Appendix A		77

List of Figures

Figure 1 A satellite imagery showing the orientation of the mineral exploration	
licence	7
Figure 2 A map showing the farms surrounding the mineral exploration licence	9
Figure 3 Flowchart of the Environmental Impact Assessment process followed in	
Namibia	16
Figure 4 A graph showing the temperature patterns in Rehoboth, from	
www.worldweatheronline.com	29
Figure 5 A graph showing rainfall patterns in Rehoboth, from	
www.worldweatheronline.com	30
Figure 6 A geological map of the area	34

List of Tables

Table 1 A summary of the granted and expiry dates of each licence	8
Table 2 A table showing plant species which are likely to occur in the area	
Table 3 Table of plant species which are protected under the Forestry Act an	d likely
to occur in the area	
Table 4 A list of amphibian species which may occur in the project area	
Table 5 Mammal species which are likely to occur within the project area	40
Table 6 Protected reptile species in the project area	41
Table 7 Bird scpecies which are likely to occur within the site area	42
Table 8 Assessment methodology used to examine the impacts identified	44
Table 9 Impact evaluation for socio-economy	
Table 10 Impact evaluation for the target generation phase of the project	
Table 11 Impact evaluation for the operational phase of the project	51

1. Introduction

1.1 Project Background

The proponent, Brines Mining Exploration Namibia (Pty) Ltd, acquired exclusive prospecting licence (EPL) 8102 from the Ministry of Mines and Energy. The proposed project aims to undertake mineral exploration activities for Lithium. An outline of the area is shown in the image below.

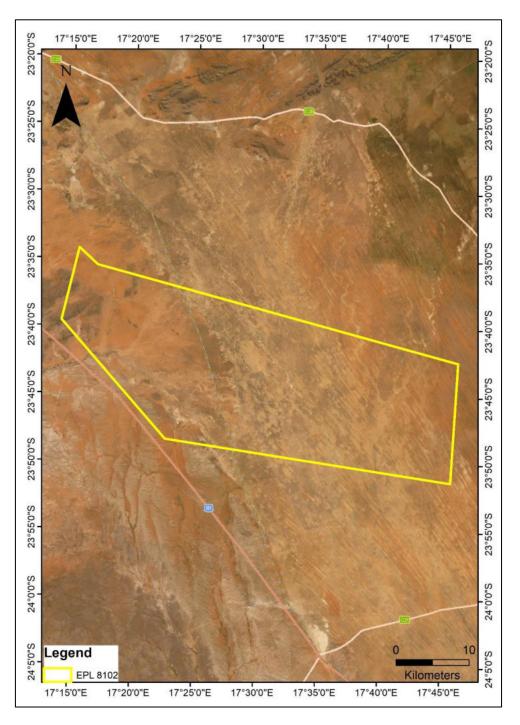


Figure 1 A satellite imagery showing the orientation of the mineral exploration licence.

Figure 2 shows the surrounding settlements of the project area.

1.1.1 Mineral Licence Tenure

The exclusive prospecting licence number is EPL **8102**. The table below summarises the granted and expiry dates of the licence.

Table 1 A summary of the granted and expiry dates of each licence.

EPL Number	Granted Date	Expiry Date
8102	17th November 2020	16th November 2023

1.1.2 Environmental Consultant

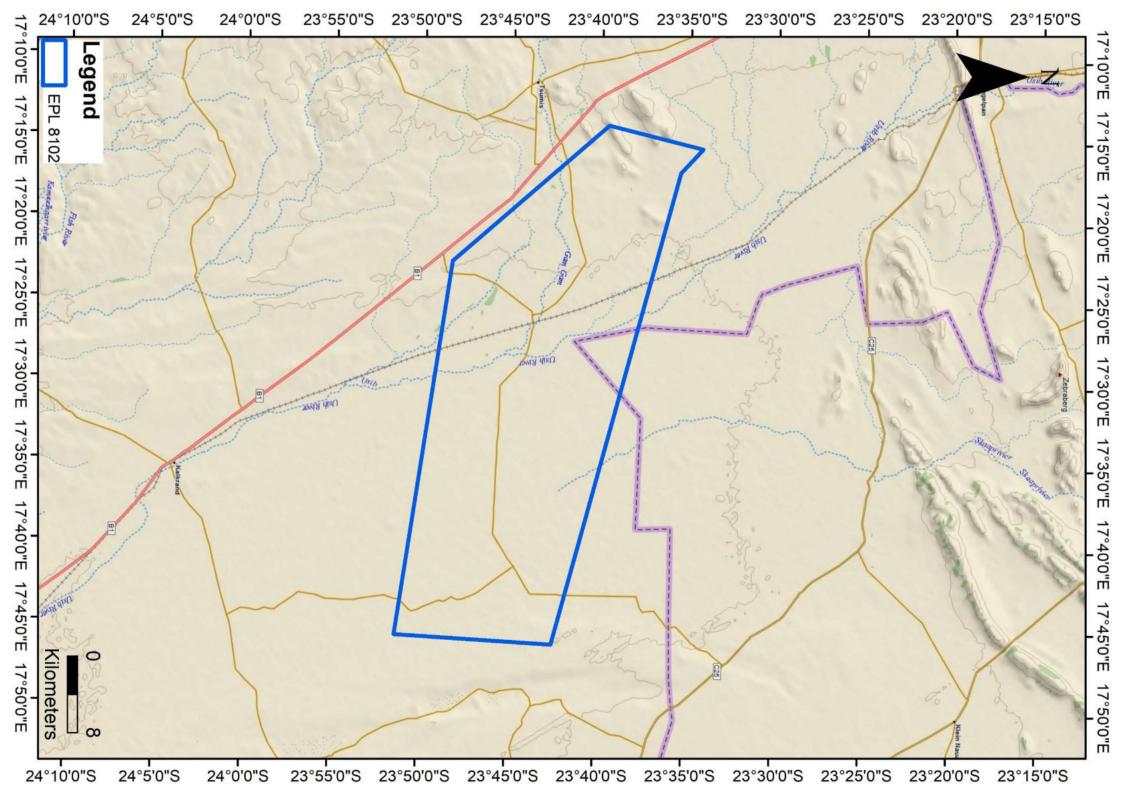
Impala Environmental Consulting cc was appointed by the proponent to undertake an Environmental Assessment (EA) and Environmental Management Plan (EMP) for the mineral exploration project. Impala does not have any interest, be it business, financial, personal or other, in the proposed activity, application or appeal, other than fair remuneration for work performed on this project. The public participation process and report writing was overseen by Mr. Ndaluka Amutenya as the EAP. CV's of various role players are annexed to the appendix section of this report.

1.1.3 Proponent of the Proposed Project

The Exclusive Prospecting Licence belongs to Brines Mining Exploration Namibia (Pty) Ltd. Brines Mining Exploration Namibia forms part of Acardia Minerals Limited which is an ASX listed company. Arcadia is a Namibia focused diversified explorer, mainly focussed on battery metals.

Licence Holder		Postal Address		ress	Email Address	Contact
Brines	Mining			25365		+264812756367
Exploration		Wind	hoek			
Namibia (Pty) Ltd						

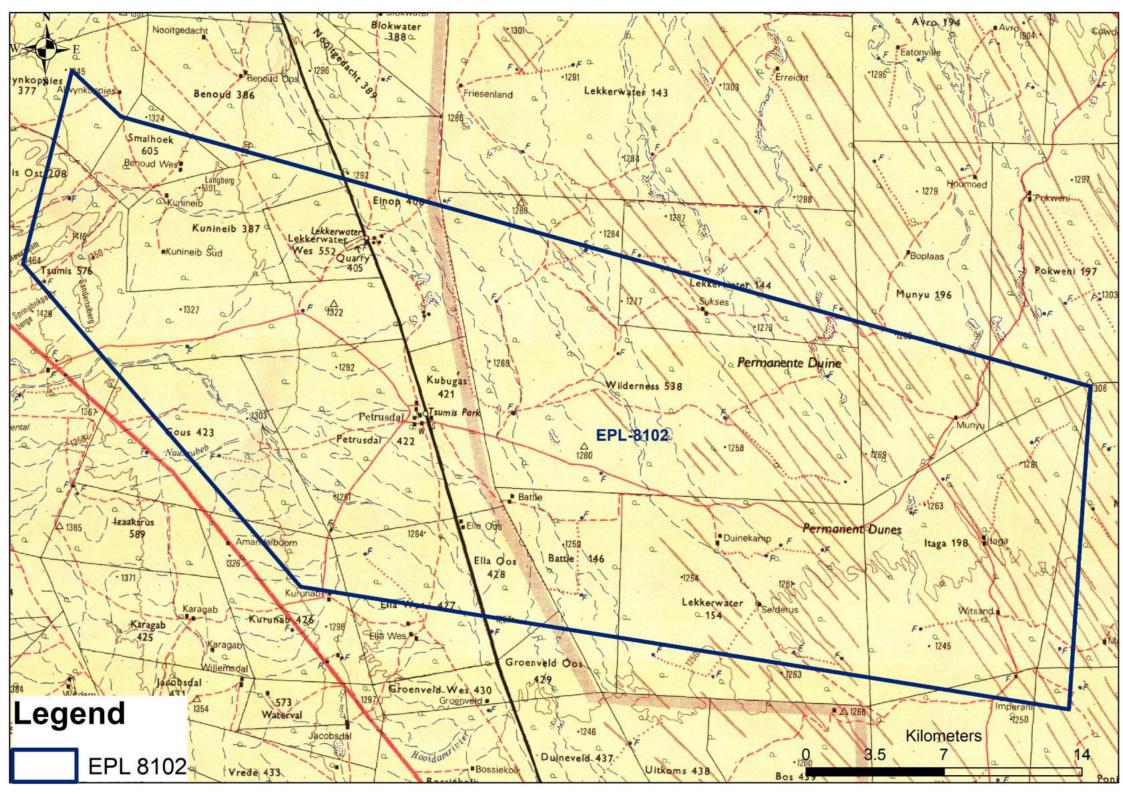
8



1.2 Project Location

1.2.1 EPL 8102

The mineral license is located 110 km southeast of Windhoek. The coordinates for the center of the area are 17.492731 and -23.738185. It covers farms Alwynkoppies, Battle, Benoud, Bo-Plaas, Einop, Ella, Gous, Groenveld, Imperani, Itaga, Kubugas, Kunineib, Kurunap, Lekkerwater, Lindenhof, Madube, Madube, Munyu, Petrusdal, Pokweni, Ponjola, Rotsvas, Selderus, Sover, Stryfontein, Sukses, Tsumis, and Wildernis.



1.3 Infrastructure and Services

1.3.1 Electricity

At this stage, electricity requirements for the project are minimal. The bulk of the power supply to any exploration site will be sourced from the proponent's own generator. The power requirements for the proposed project will be minimal as power will only be required for the following activities:

- Emergency lighting.
- Powering small machinery during the mineral exploration process.
- Power supply for temporary office block or container if necessary.

1.3.2 Water Supply

The water supply requirements for the project are minimal. Water containers will be brought on site and utilised whenever necessary. The water will mostly be used for general consumption and cleaning. The water used for drilling will be recycled.

1.3.3 Refuse and Waste Removal

Consumables such as grease, oil etc will be removed from any exploration site and discarded off properly. The proponent will provide adequate temporary sanitary facilities and such facilities must be maintained in a hygienic condition. Sewerage will be disposed of in a manner not polluting the environment. The proponent will remove all refuse pertaining to the exploration's activities, domestic or otherwise, from all property. The exploration company will undertake environmental rehabilitation, both during and at the conclusion of the mineral exploration operations.

1.3.4 IT Systems and Communication

If drilling commences, provision will be made for two-way radios to enable the drill rig operators and the on-site staff to communicate effectively.

1.3.5 Security and Fencing

No provision has been made for fencing although for safety reasons, strict access to and from the exploration site will be facilitated by personnel.

1.3.6 Buildings

At this stage of the project, no exploration camp. Should any exploration camp be required in future, these will be set up in consultation with the affected farmer.

1.3.7 Roads

All the exploration permit is situated along the B1 road leading from Rehoboth to Mariental. The exploration permit will also be accessed by using the existing C21 and C15 roads. No additional roads will be created. Existing farm roads will be utilized with consent from the affected farmer.

1.3.8 Mobile Equipment

Provision will be made 4x4 vehicles for moving around the exploration permits. Should an exploration target be delineated, a drill rig will be mobilized to the site.

1.3.9 Fuel Distribution, storage and supply

During the drilling phase, diesel will be delivered to the site by road transport and offloaded into the vehicles by offloading pumps.

1.3.10 Storage of Lubrication and consumables

During the drilling phase, consumables and lubricants will be stored in a designated area within a container. These substances will only be used for mechanical purposes and will be handled with utmost care.

1.3.11 Fire Fighting Provision

Portable fire-extinguishers will be fitted, as required, in vehicles and mobile containers where possible.

1.4 Environmental Impact Assessment Requirements

The Environmental Regulations procedure (GN 30 of 2012) stipulates that no mineral exploration activities may be undertaken without an environmental clearance certificate. As such, an environmental clearance certificate must be applied for in accordance with regulation 6 of the 2012 environmental regulations. It is imperative that the EAP must conduct a public consultation process in accordance with regulation 21 of the 2012 environmental procedure, produce an environmental scoping report

and submit an Environmental Management Plan for the proposed mineral exploration activities.

1.5 Purpose of the Scoping Report

The scoping report is prepared for the Environmental Impact Assessment for mineral exploration on EPL 8102. Environmental scoping is a critical step in the preparation of an EIA for the proposed mineral exploration activities.

The scoping process identifies the issues that are likely to be vital during the impact assessment and eliminates those that are of little concern. The scoping process shall be concluded with the establishment of terms of reference, as set out by the Ministry of Environment and tourism. The purpose of this scoping report is to:

- Identify any important environmental issues to be considered before commencing with mineral exploration activities on the proposed mineral exploration sites.
- To identify appropriate time and space boundaries of the study.
- To identify information required for decision-making.

As such, the key objectives of this scoping study are to:

- Inform the public about the proposed mineral exploration activities.
- Identify the main stakeholders, their comments, and concerns.
- Define reasonable and practical alternatives to the proposal.
- To establish the terms of reference for an EIA study.

1.6 Terms of Reference

The approach and methodology undertaken was guided by the Environmental Regulations of 2012 and the Terms of Reference (ToR) which were provided by the proponent:

• Identify all legislation and guidelines that have reference to the proposed project.

- Identify existing environmental (both bio-physical and socio-economic) conditions of the area to determine their environmental sensitivity.
- Inform Interested and Affected Parties (I&APs) and relevant authorities of the details of the proposed development and provide them with a reasonable opportunity to participate during the process.
- Consider the potential environmental and social impacts of the development and assess the significance of the identified impacts.
- Compile a Scoping Report detailing all identified issues and possible impacts, stipulating the way forward and identifying specialist investigations, if required.
- Outline management and mitigation measures in an Environmental Management Plan (EMP) to minimize and/or mitigate potentially negative impacts.
- Submit the final scoping report to the competent authority and the Environmental Commissioner.

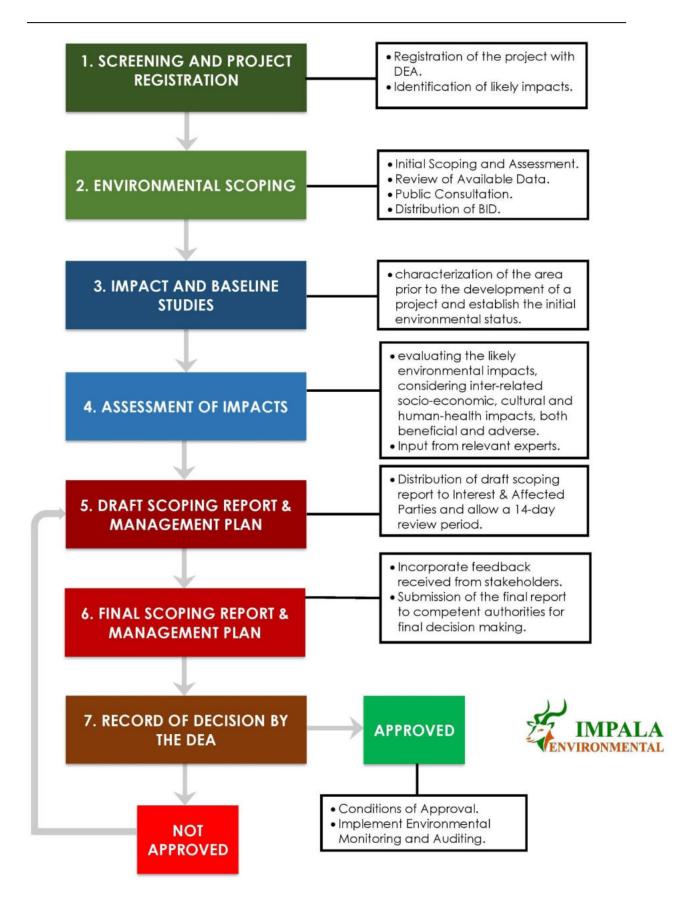


Figure 3 Flowchart of the Environmental Impact Assessment process followed in Namibia.

1.6.1 Environmental Assessment Approach and Methodology

Environmental assessment process in Namibia is governed by the Environmental Impact Assessment (EIA) Regulations No. 30 of 2012 gazetted under the Environmental Management Act, (EMA), 2007, (Act No. 7 of 2007) and in line with the provisions of the Cabinet approved Environmental Assessment Policy for Sustainable Development and Environmental Conservation of 1995.

This report has taken into consideration all the requirements for preparation of all the supporting documents and application for an Environmental Clearance Certificate and lodgement of such application to the Environmental Commissioner (EC), Department of Environmental Affairs (DEA) in the Ministry of Environment and Tourism (MET).

The purpose of the Scoping Phase was to communicate the scope of the proposed project to Interested and Affected Parties (I&APs), to consider project alternatives, to identify the environmental (and social) aspects and potential impacts for further investigation and assessment, and to develop the terms of reference for specialist studies to be conducted in the Impact Assessment Phase if necessary. The steps undertaken during the Scoping Phase are summarised below.

1.6.1.1 Project Initiation and Screening

The project was registered on the online ECC portal (eia.met.gov.na) in order to provide notification of the commencement of the EIA process and to obtain clarity on the process to be followed.

1.6.1.2 Initial Scoping Public Participation Process

The objective of the public scoping process was to ensure that interested and affected parties (I&Aps) were notified about the proposed project, given a reasonable opportunity to register on the project database and to provide initial comments. Steps that were undertaken during this phase are summarised below:

 I&AP identification: A preliminary I&AP database was compiled using the farmer's contact details that were obtained from the Ministry of Lands and contact details of other interested and affected parties that were provided by the proponent. Additional I&AP's were added to the database based on responses to the advertisements and notification letters, as well as attendees to the various meetings.

- Background Information Document (BID): A Background Information Document was distributed for review and comment for a period of 3-4 weeks after commencement of the project.
- Advertisements and site notice: Advertisements announcing the proposed project, the availability of the BID, and the I&AP registration / comment period were placed in two widely distributed newspapers for two consecutive weeks. Site notices were placed on the boundaries of farm fences and on the notice boards of the Regional Council.

Over and above the issues raised were incorporated into the scoping report. These submissions were collated and responded to as indicated in the public participation section of the scoping report.

1.6.1.3 Compilation and Review of Draft Scoping Report (DSR)

The DSR was prepared in compliance with Section 8 of the EIA Regulations of 2012 and incorporated with comments received during the initial Public Participation Process. The DSR was distributed for a 14-day review and comment period.

1.6.1.4 Final Scoping Report and Completion of the Scoping Phase

The Final Scoping Report (FSR) will summarise the following: the legal and policy framework; approach to the EIA and process methodology; the project's need and desirability; proposed project activities; key characteristics of the receiving environment; and key issues of concern that will be further investigated and assessed in the next phase of the EIA.

The FSR will comply with Section 8 of the EIA Regulations of 2012. All written submissions received during the DSR review and comment period will be collated and responded to. The FSR will be submitted to the competent authority. In terms of Section 32 of the Environmental Management Act, 2007 (No. 7 of 2007), the competent authority is then required to make a recommendation on the acceptance or rejection of the report to Ministry of Environment and Tourism (MET): Department of Environmental Affairs (DEA), who will make the final decision.

1.6.2 List of Specialist Studies Undertaken

Section 9(a) of the Environmental Regulations of 2012 requires a disclosure of all the tasks to be undertaken as part of the assessment process, including any specialist to be included if necessary.

The mineral exploration project has not commenced yet. This means that the proponent has not conducted any surface exploration activities (i.e. geophysical survey, geological mapping and geochemical sampling) to find anomalies and determine suitable targets which can be tested with drilling. Specialist studies conducted in the area, in previous years, have been reviewed as part of the scoping and assessment process of this project.

After the proponent successfully drills a delineated target, undertakes a feasibility study and confidently decides to proceed with mining, a full environmental impact assessment will be carried out with appropriate site-specific specialist studies on groundwater, noise, air-quality, fauna, flora, archaeology and avifauna.

1.7 Need and Desirability

1.7.1 Need of the Exploration Project

Mineral exploration companies play an important role in the development of a country's mineral resources. When minerals are mined, the company selling the product must pay a royalty to the government). The royalties are set by the government at a level that will encourage others to risk their capital in finding and developing these minerals, rather than the government risking taxpayer's money. This way the country can share in benefit of mineral resources without risking funds required for key everyday services to the community.

Namibia has a long tradition of mining. In 2018, mining contributed 14% of GDP and expanded 28%. In 2019, the mining industry contributed over 300 million dollars to government revenue. The whole industry contributed around 2.2 billion dollars to the national economy in the same period. However, a drop in diamond and uranium production caused a contraction of 11,1%. Lower mineral commodity prices led to the declining expenditure on exploration. In 2019, the mining industry paid over 300 million dollars in wages and salaries and provided 16 324 direct jobs with 9 027 permanent employees. Temporary jobs figured out 800, while 6 515 were contractor jobs.

The exploration project may assist in helping Namibia attain some of the goals set out in National Development Plans such as the Fifth National Development Plan (NDP5) and the Harambee Prosperity Plan (HPP). During the exploration phase, the project will provide employment to at least 15 people from the surrounding towns and settlements. If the exploration project leads to the discovery of an economically viable mineral deposit, this may subsequently lead to the development of a mine within the area. A mine can significantly contribute to social-economic development around the surrounding community.

1.7.2 Alternatives

During the application of the exploration licence, no alternative sites were considered.

1.7.2.1 Exploration Method Alternatives

Geophysical exploration, geochemical sampling and geological mapping methods will be used during the initial exploration period until a target is delineated. Thereafter, reverse circulation and diamond drilling methods will be employed to test the depth and extent of the mineralised rock units. If more modern, effective and environmentally friendly exploration methods than the preferred ones are developed, such methods will be assessed and or considered.

1.7.2.2 No-Go Alternatives

The no-go alternative will mean that the current land activities such as farming, and tourism will not be disturbed. Important vegetation species will not be disturbed, that is, there will not be disturbance of the flora and fauna.

No-go alternative will result in the non-exploration of minerals and bring beneficiations to the receiving environment. However, the no-go alternative is not considered since it will potentially lead to negative socio-economic impacts.

2 Summary of applicable legislation

All mineral rights, related to mineral exploration activities in Namibia, are regulated by the Ministry of Mines and Energy whereas the environmental regulations are regulated by the Ministry of Environment and Tourism. The acts that affect the implementation, operation and management of mineral exploration activities in Namibia are outlined below.

2.1 Environmental Management Act of 2007

Line Ministry: Ministry of Environment and Tourism

The regulations that accompany this act lists several activities that may not be undertaken without an environmental clearance certificate issued in terms of the Act. The act further states that any clearance certificate issued before the commencement of the act (6 February 2012) remains in force for one year. If a person wishes to continue with activities covered by the act, he or she must apply for a new certificate in terms of the Environmental Management Act.

2.2 The Minerals Prospecting and Mining Act of 1992

Line Ministry: Ministry of Mines and Energy

The Minerals Prospecting and Mining Act No.33 of 1992 approves and regulates mineral rights in relation to exploration, reconnaissance, prospecting, small scale mining, mineral exploration, large-scale mining, and transfers of mineral licence. Section 52(1) states that a mineral licence holder may not undertake mineral exploration activities on private land without a written agreement being concluded with landowner or being granted an ancillary right.

2.3 Water Resources Management Act of 2004

Line Ministry: Ministry of Agriculture, Water and Forestry

The act provides for the management, protection, development, usage and conservation of water resources; to provide for the regulation and monitoring of water resources and to provide for incidental matters.

2.4 Nature conservation ordinance, ordinance No. 4 of 1975

Line Ministry: Ministry of Environment and Tourism

The Nature Ordinance 4 of 1975 covers game parks and nature reserves, the hunting and protection of wild animals (including reptiles and wild birds), problem animals, fish, and the protection of indigenous plants. It also establishes a nature conservation board. The basic set of regulations under the ordinance is contained in GN 240/1976 (OG 3556). The topics covered in the regulations include tariffs (game parks), regulations relating to game parks, swimming baths, use of boats in game parks, inland fisheries, keeping game and other wild animals in capturing. In addition, the ordinance also regulates game dealers, game skins, protected plants, birds kept in cages, trophy hunting of hunt-able game, hunting at night, export of game and game meat, sea birds, private game parks, nature reserves, regulations of wildlife associations and registers for coyote getters.

2.5 National Heritage Act, 2004 (Act No. 27 of 2004)

Line Ministry/Body: National Heritage Council

The National Heritage Act provides for the protection and conservation of places and objects of heritage significance and the registration of such places and objects; to establish a National Heritage Council; to establish a National Heritage Register; and to provide for incidental matters.

2.6 Petroleum Products and Energy Act No. 13 of 1990

Line Ministry/Body: Ministry of Mines and Energy

The act regulates the importation and usage of petroleum products. The act reads as "To provide measures for the saving of petroleum products and an economy in the cost of the distribution thereof, and for the maintenance of a price thereof; for control of the furnishing of certain information regarding petroleum products; and for the rendering of services of a particular kind, or services of a particular standard; in connection with motor vehicles; for the establishment of the National Energy Fund and for the utilization thereof; for the establishment of the National Energy Council and the functions thereof; for the imposition of levies on fuel; and to provide for matters incidental thereof".

2.7 Forest Act, No. 12 of 2001

Line Ministry/Body: Ministry of Agriculture, Water and Forestry

The act regulates the cutting down of trees and reads as follows "To provide for the establishment of a Forestry Council and the appointment of certain officials; to consolidate the laws relating to the management and use of forests and forest produce; to provide for the protection of the environment and control and management of forest trees; to repeal the preservation of Bees and Honey proclamation 1923, preservation of Trees and Forests Ordinance, 1952 and the Forest Act, 1968; and to deal with incidental matters".

The constitution defines the function of the Ombudsman and commits the government to sustainable utilization of Namibia's natural resources for the benefit of all Namibians and describes the duty to investigate complaints concerning the over-utilization of living natural resources for the benefit of all Namibians and describes the duties to investigate complaints concerning the over-utilization of living natural resources, the irrational exploitation of non-renewable resources, the degradation and the destruction of ecosystem and failure to protect the beauty and character of Namibia. Article 95 states that "the state shall actively promote and maintain the welfare of the people by adopting; inter-alia policies aimed at maintenance of ecosystems, essential ecological processes and biological diversity of Namibia and utilization of natural resources on a sustainable basis for the benefit of all Namibians both present and future".

2.8 Atmospheric Pollution Prevention Ordinance 11 of 1976

Line Ministry/Body: Ministry of Health and Social Services

This ordinance provides for the prevention of air pollution and is affected by the Health Act 21 of 1988. Under this ordinance, the entire area of Namibia, with the exception of East Caprivi, is proclaimed as a controlled area for the purposes of section 4(1) (a) of the ordinance.

2.9 Hazardous Substance Ordinance, No. 14 of 1974

Line Ministry/Body: Ministry of Safety and Security

The ordinance provides for the control of toxic substances. It covers manufacture, sale, use, disposal and dumping as well as import and export. Although the environmental aspects are not explicitly stated, the ordinance provides for the importing, storage and handling.

2.10 Namibian Water Corporation (Act 12 of 1997)

Line Ministry/Body: Namibian Water Corporation

The act caters for water rehabilitation of prospecting and mineral exploration areas, environmental impact assessments and for minimising or preventing pollution.

2.11 Public and Environmental Health Act, 2015

Line Ministry/Body: Ministry of Health and Social Services

provide a framework for a structured uniform public and environmental health system in Namibia; and to provide for incidental matters.

2.12 Agricultural (Commercial) Land Reform Act 6 of 1995

Line Ministry/Body: Ministry of Lands, Resettlement and Rehabilitation

To provide for the acquisition of agricultural land by the State for the purposes of land reform and for the allocation of such land to Namibian citizens who do not own or otherwise have the use of any or of adequate agricultural land, and foremost to those Namibian citizens who have been socially, economically or educationally disadvantaged by past discriminatory laws or practices; to vest in the State a preferent right to purchase agricultural land for the purposes of the Act; to provide for the compulsory acquisition of certain agricultural land by the State for the purposes of the Act; to regulate the acquisition of agricultural land by foreign nationals; to establish a Lands Tribunal and determine its jurisdiction; and to provide for matters connected therewith.

3 Description of Proposed Mineral exploration Project

3.1 Introduction

Lithium is an alkali metal that offers excellent heat and electrical conductivity. These properties make it particularly useful for the manufacture of glass, high-temperature lubricants, chemicals, pharmaceuticals, and lithium-ion batteries for electric cars and consumer electronics.

There are two primary sources of lithium, namely lithium from hard rock and lithium from brine. The proponent intends to explore for lithium from brine.

Lithium brine deposits are accumulations of saline groundwater that are enriched in dissolved lithium. Although abundant in nature, only select regions in the world contain brines, mainly in closed basins in arid regions where lithium salts can be extracted. Reverse osmosis (RO) and nanofiltration (NF) processes have been studied for pre-concentrating or separating lithium from a lithium-bearing brine. A typical lithium brine usually contains high concentrations (more than 5.0 wt.%) of salt ions.

3.2 Techniques for Mineral Exploration

3.2.1 Target Generation

Lithium brine target generation will involve geological mapping, geochemical sampling, geophysical survey, and remote sensing.

Mapping involves the development of geological, topographical (base), geochemical, geophysical, and structural maps. Geological mapping will focus on identifying and mapping saltpans, describing mineralization and alteration zones, and making geological cross sections. Mapping relies on the identification of rocks and minerals and the understanding of the environment in which they form. It aims to find what rock types occur at or close to the surface and how these rock types are related to each other, e.g., by defining their boundaries, ages, and structure. Topographical maps, which are base maps, depict the topographical features (contour, hill, stream, etc.). Geochemical maps include surface sample locations and results, including analyses of rock, silt, and soil samples. Geophysical maps depict the geology and results obtained from a geophysical survey. Structural maps show the orientation data (strike,

dip, type, etc.) of bedding planes, faults, folds, joints and other structural features. (Mentes, 2012).

3.2.1.1 Geochemical Sampling

Geochemical sampling is a method in mineral exploration which results in 'Assay' after laboratory works are carried out on the samples (Mentes, 2012). During the first phase, the type of sampling methods that will be applied are soil sampling and sampling of water from boreholes.

3.2.1.2 Geophysical Survey

Geophysical surveys are focused on measuring physical characteristics (e.g., magnetism, density, conductivity) of rocks at or near the Earth's surface and uses surface methods to measure these properties to designate a potential deposit. The measured values are then used to compare with the values and models of known Lithium deposits. The results obtained from this survey are gathered to compile geophysical anomaly maps which are then used to further delineate lithium brine targets.

3.2.1.3 Remote Sensing

Remote Sensing, which is also useful for lithium exploration, is the collection of information about an object or area without being in physical contact with it. Data gathering systems used in remote sensing are photographs obtained from manned space flights or airborne cameras, and electronic scanner or sensors such as multispectral scanners in satellites or airplanes and TV cameras, all of which record data digitally. The exploration team will employ remote sensing methods to collect information on saltpans, rock outcrops, roads, fences, and vegetation cover across the area.

3.2.2 Drilling

Drilling is the process whereby rigs or some operated tools are used to make boreholes. It can be done by contractors with more experienced operators. This method is used to obtain very detailed information about the composition of the saline water at depth. This indicates whether potentially economic resources of lithium brine are present or not. Although existing boreholes will be sampled, additional boreholes may be drilled with permission from the department of Water Affairs.

3.2.3 Resource Evaluation

It is an evaluation of tonnage (volume) and grade (concentration or weight percent) of the ore body. The volume is determined by using drill data to outline the deposit in the subsurface, and by using geometric models to calculate the volume. The grade is the average concentration determined from numerous assays of samples. The purpose of the resource evaluation is to understand the possibility to expand the known size of the deposit and mineralization. In this way, the economic standards of a lithium brine deposit are obtained, which is needed for the next step.

3.2.4 Resource Definition

Reserve definition is important part of transforming a lithium brine mineral resource into an economic asset, which is an ore reserve and to determine whether it is valuable or not. 'Reserve' is a more intensive, technical, and well characterized term with its exact quality and size relative to 'Resource'. It includes technical, economic evaluation, geotechnical assessment, and engineering studies of the rocks surrounding the deposit to determine the potential parameters of a mining project. At the end of this process, a feasibility study is published, and the deposit is quantified as either uneconomic or economic.

3.3 Labour Requirements

The proponent intends to employ about 15 people during the first phase of the project. This excludes contractors. The employees will be sourced from the local community including people from Rehoboth, Kalkrand and Mariental. All employees will undergo a safety induction, first aid training course and wildlife awareness program. The Labour Act of 2007 will always be adhered to.

4 Description of the Current Environment

4.1 Introduction

This section aims to document the present state of the environment, the likely impact of changes being planned and the regular monitoring to attempt to detect changes in the environment. As such, this area represents a high fauna diversity. Namibia has four very large and arid regions which set them apart in various ways from the rest of the country; Kunene and Erongo region in the west and Karas and Erongo in the south (Mendelsohn, et al., 2002).

4.2 Climatic Conditions

4.2.1 Temperature

In the mineral exploration area, November is the warmest month with an average temperature of 28°c at noon. July is the coldest month with an average temperature of 14°c at night. Rehoboth, which is in the vicinity of the project area, has distinct temperature seasons, the temperature varies during the year.

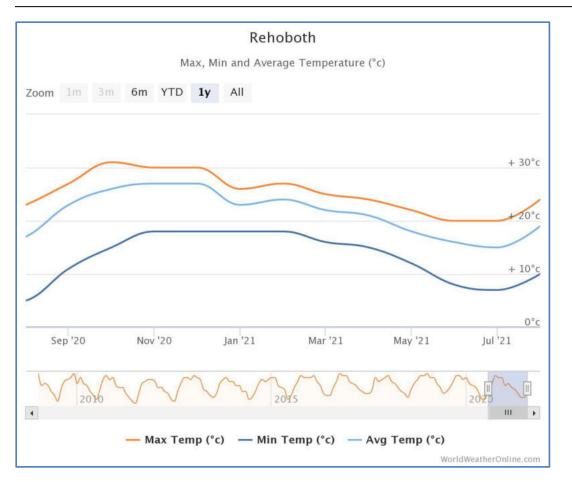


Figure 4 A graph showing the temperature patterns in Rehoboth, from www.worldweatheronline.com In winter, temperatures can get to below degrees centigrade. Overall, winters are mild in temperature, with the coldest month most often being June.

4.2.2 Precipitation

In the mineral exploration area, the highest rainfall is usually experienced in January and may reach 400 mm. In March months, rainfall may exceed 200 mm. The graph below shows the rainfall patterns in the area.

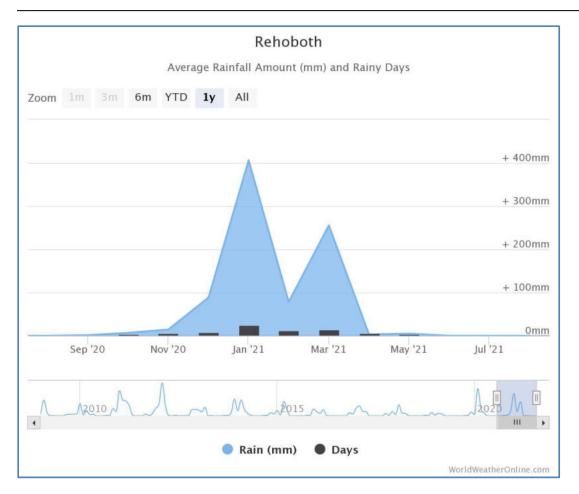
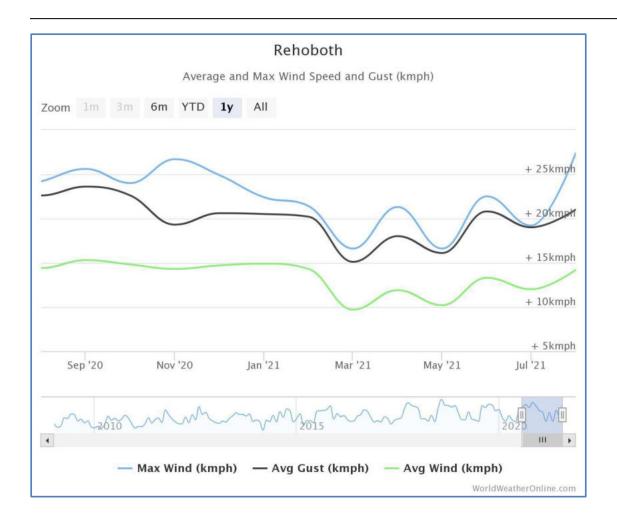


Figure 5 A graph showing rainfall patterns in Rehoboth, from www.worldweatheronline.com

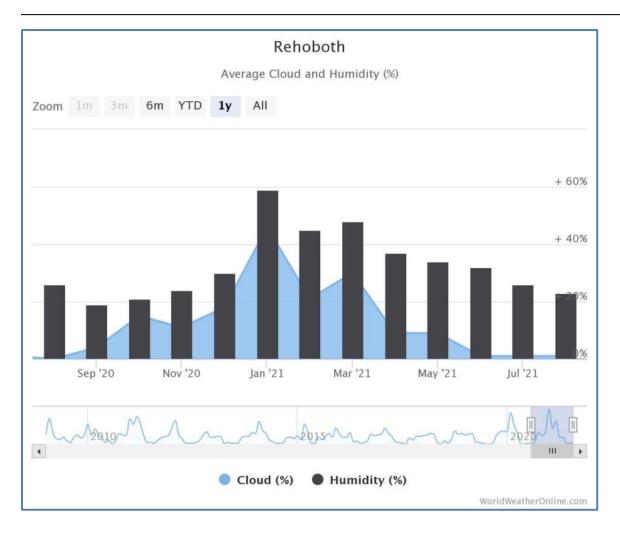
4.2.3 Wind

The graph below depicts the wind patterns in the area. The highest wind speeds are attained in November as shown by the graph below.



4.2.4 Humidity

The relative humidity during the least humid months of the year, i.e. October and September, is around 20 % and the most humid month is January with a humidity that may reach 60%. Namibia has a low humidity in general, and the lack of moisture in the air has a major impact on its climate as the cloud cover is reduced and the rate of evaporation increases.



4.3 Air Quality

Activities around the exploration licence area mainly consist of tourism and livestock farming. Probable sources of air pollution in the area are emissions and dust from vehicles travelling on gravel roads, dust generated by cattle grazing and wind erosion from the exposed areas.

 PM_{10} describes all particulate matter in the atmosphere with a diameter equal to or less than 10 µm and are generally emitted from motor vehicles (diesel engines) and burning of wood. $PM_{2.5}$ describes all particulate matter in the atmosphere with a diameter equal to or less than 2.5 µm and are mostly related to combustion. NO₂ and nitric oxide (NO) are formed simultaneously in combustion processes and other high temperature operations such as blast furnaces. Sources of SO₂ include fossil fuel combustion from industry and power plants. SO₂ is emitted when coal or other biomass fuels are burnt for energy.

Data from accuweather.com shows that the air quality in the area is generally good with an air quality index of 38 AQI. The ground-level ozone (O₃) is about 9.1 μ g/m³ which is good as well. The fine particle matter levels (PM _{2.5}) are about 6 μ g/m³. The particle matter (PM₁₀) is about 4 μ g/m³. The nitrogen dioxide (NO₂), carbon monoxide (CO), and sulphur dioxide (SO₂) levels in the area are recorded to be 0 μ g/m³.

4.4 Geology

The Geology of the Bitterwasser Pan forms part of the Cenozoic aged Kalahari Group and comprises a lithium, potassium and boron enriched sulphate-, chlorite- and carbonate- saltpan. The pan sediments are dominated by massive clays, silty-clays and sandy-clays. These sediments occur within the unconsolidated red-coloured aeolian sands of the Recent Gordonia Formation, while conformably overlying the gravels and pebbly gravels of the Mokalanen Formation and the intra-formational duricrusts layers (mainly carbonates/calcretes) of the Obogorop Formation.

Graded stratigraphic successions stratigraphic successions occur in the pan area. Courser sediment content occurs towards the basal succession, while silt and clay content increases with increasing stratigraphic height. The course sediment increases towards the margins of the pan, while the finer sediments dominate the central section, thus suggesting persistent terrestrial sediment input during the progressive deepening and widening throughout the pan development processes of deflation and sedimentation. The terrestrial sediment input within the Bitterwasser Pan sediments likely constitutes re-deposition of eroded Gordonia-, Mokalanen- and Obogorop Formation sediments within the pan itself.

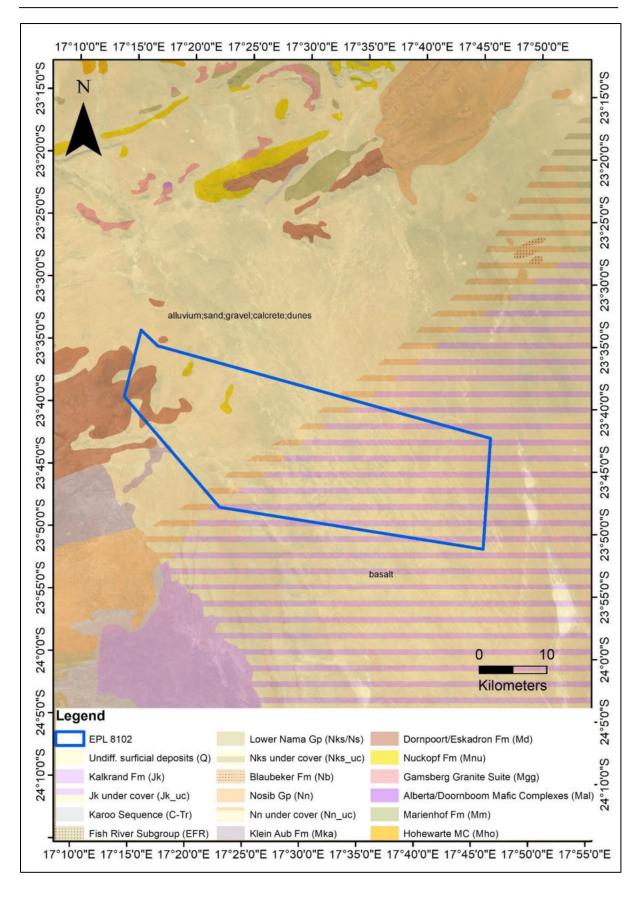
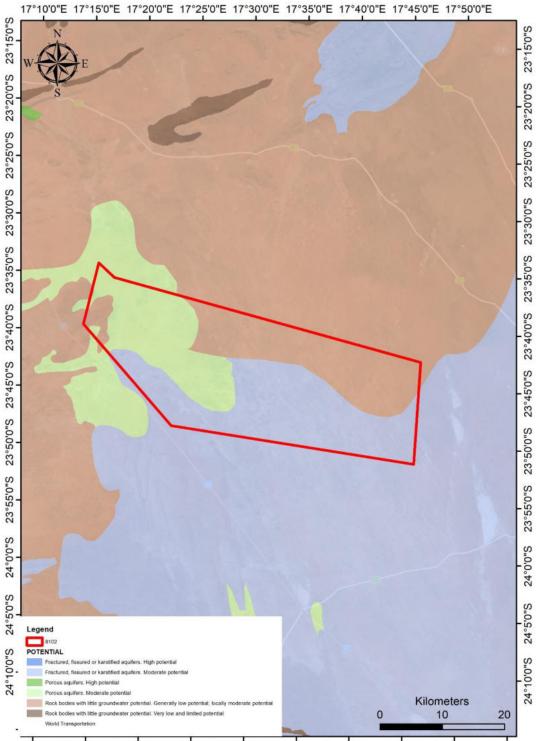


Figure 6 A geological map of the area

4.5 Hydrogeology and Water Resources

The area is underlain by a fractured aquifer with moderate groundwater potential. In other parts, it is underlain by porous aquifers with moderate potential and rock bodies with little groundwater potential.



^{17°10&#}x27;0"E 17°15'0"E 17°20'0"E 17°25'0"E 17°30'0"E 17°35'0"E 17°40'0"E 17°45'0"E 17°50'0"E 17°55'0"E

SCOPING REPORT

4.6 Flora

In form, vegetation is generally sparse, with few trees and a thin variety of grass. The surrounding area is characterised by high botanical diversity. Based on the literature review, all the vegetation that are found within the vicinity of the area are of "medium" to "high" sensitivity against external conditions. The growing season is very short due to the semi-arid climate.

Grass is dependable on rainfall, which in-turn causes livestock and other animals to suffer during periods of minimal rainfall (Burke, 2003). The mineral exploration area, which is semi-arid, contains diverse vegetation species which include a number of species endemic to Namibia. Table 2 below lists the different plant species which are most likely to occur within the project area.

SCIENTIFIC NAME	COMMON NAME	STATUS IN NAMIBIA
Acacia erioloba	Camel thorn	Protected
Acacia mellifera	Black thorn	Secure
Acacia reficiens	False umbrella thorn	Secure
Acacia haematoxylon	Grey camel thorn	Protected
Acacia erubescens	Blue thorn	Secure
Acacia karroo	Sweet thorn	Secure
Acacia tortolis	Umbrella thorn	Secure
Acacia hereroensis	False hook-thorn	Secure
Commiphora tenuipetiolata	White-stem corkwood	Secure
Aloe littoralis		Protected
Ozoroa crassinervia	Namibian resin tree	Near endemic, protected
Boscia albitrunca	Shepherd's tree	Protected
Albizia anthelmintica	Worm-bark false-thorn	Protected
Ziziphus mucronata	Buffalo-thorn	Protected
Catophractes alexandri	Trumpet thorn	Secure
Combretum apiculatum	Red bush willow	Secure
Commiphora dinteri		Endemic
Commiphora glandulosa	Tall common corkwood	Secure
Commiphora glaucescens	Blue-leaved corkwood	Nearendemic
Croton gratissimus	Lavender fever-berry	Secure
Cyphostemma bainesii		Endemic, protected
Dichrostachys cinerea	Sickle bush	Secure
Diospyros lycioides	Blue bush	Secure
Dombeya rotundifolia	Common wild pear	Endemic
Ehretia alba		Secure
Elephantorrhiza suffruticosa		Secure

Table 2 A table showing plant species which are likely to occur in the area

Euclea pseudebenus	Ebony tree	Protected
Euclea undulata	Common guarri	Secure
Euphorbia guerichiana	Western woody milk bush	Secure
Euphorbia virosa		Secure
Ficus cordata	Namaqua fig	Protected
Ficus ilicina	Laurel fig	Secure
Ficus sycomorus	Common cluster fig	Protected
Grewia bicolor	White raisin	Secure
Grewia flava	Velvet raisin	Secure
Grewia flavescens	Sand paper raisin	Secure
Gymnosporia senegalensis	Red spike-thorn	Secure
Ipomoea adenioides		Secure
Lycium bosciifolium		Secure
Lycium cinereum		Secure
Lycium eenii		Secure
Lycium hirsutum		Secure
Lycium villosum		Secure
Maerua juncea		Secure
Maerua schinzii	Ringwood tree	Protected
Manuleopsis dinteri		Endemic
Melianthus comosus		Secure
Obetia carruthersiana		Near endemic
Pechuel-Loeschea Ieubnitziae		Secure
Sterculia africana	African star-chestnut	Protected
Tarchonanthus camphoratus		Secure
Tetragonia schenckii		Secure
Vernonia cinerascens		Secure
Searsia (Rhus) ciliata		Secure
Searsia (Rhus) lancea	Karree	Protected
Searsia (Rhus) marlothii		

The density of vegetation in the vicinity of the mineral exploration site is sparse. Every effort will be made to protect the existing trees and schrubs as these are very important to the ambience and visual appeal of the mineral exploration site. The protected plant species in the project area are shown in the table below.

SCIENTIFIC NAME	COMMON NAME
Acacia erioloba	Camel thorn
Acacia haematoxylon	Grey camel thorn

SCOPING REPORT

Albizia anthelmintica	Worm-bark false-thorn
Boscia albitrunca	Shepherd's tree
Euclea pseudebenus	Ebony tree
Ficus cordata	Namaqua fig
Ficus sycomorus	Common cluster fig
Maerua schinzii	Ringwood tree
Ozoroa crassinervia	Namibian resin tree
Searsia (Rhus lancea)	Karree
Sterculia Africana	African star-chestnut

4.7 Fauna

4.7.1 Introduction

The proposed mineral exploration area supports numerous faunal species but there are no species that are exclusive to the project area.

4.7.2 Amphibians

Based on the literature review, there are generally 14 types of amphibian species that occur in the project area. Nine of these amphibian species occur abundantly, two occur rarely and six of them occur uncommonly. Griffin (1998) highlighted that amphibian species are declining throughout the world due to various factors such as climate change and habitat destruction. There are approximately 4000 species of amphibians worldwide of which over 200 species are present in Southern Africa and 57 in Namibia (Griffin, 1998). However, this low figure may be due to the lack of detailed studies carried out on amphibians. The table below shows the different amphibian species that are likely to occur within the study area.

Table 4 A list of amphibian species which may occur in the project area

SCIENTIFIC NAME	COMMON NAME	STATUS	OCCURRENCE	REFERENCE
PLATANNAS				

			•	-
Xenopus laevis	COMMON PLATANNA	SECURE	ABUNDANTLY	(Daudin, 1802)
TOADS				
Breviceps adspersus	BUSHVELD RAIN FROG	SECURE	ABUNDANTLY	Peters, 1882
Bufo dombensis	DOMBE DWARF TOAD	ENDEMIC & INADEQUETLY KNOWN	ABUNDANTLY	Bocage, 1895
Bufo poweri	MOTTLED TOAD	SECURE	ABUNDANTLY	Hewitt, 1935
FOSSORIAL FROG	S			
Phrynomantis affinis	SPOTTED RUBBER FROG	AMBIGUOUS (RARE?)	RARELY	(Boulenger, 1901)
Phrynomantis bifasciatus	BANDED RUBBER FROG	SECURE	ABUNDANTLY	(Smith, 1848)
SAND FROGS, BUL	LFROGS, RIDGED F	ROGS, CACOS, P	UDDLE FROGS e	etc.
Cacosternum boettgeri	COMMON CACO	SECURE	ABUNDANTLY	(Boulenger, 1882)
Hildebrandtia ornata	ORNATE FROG	SECURE	UNCOMMONLY	(Peters, 1878)
Phrynobatrachus mababiensis	MABABE PUDDLE FROG	SECURE	UNCOMMONLY	FitzSimons, 1932
Phrynobatrachus natalensis	SNORING PUDDLE FROG	SECURE	UNCOMMONLY	(A. Smith, 1849)
Pyxicephalus adspersus	GIANT BULLFROG	SECURE	ABUNDANTLY	Tschudi, 1838
Tomopterna krugerensis	KNOCKING SAND FROG	SECURE	RARELY	Passmore et al. 1975
Tomopterna tandyi	TANDY'S SAND FROG-	SECURE	ABUNDANTLY	Channing et al 1996
TREE FROGS, REE	D FROGS & KASSIN	AS		
Kassina	BUBBLING	SECURE	ABUNDANTLY	(Dumèril et al
senegalensis	KASSINA		ADUNDANTLI	(Dumeni et al, 1841)

4.7.3 Mammals

Based on the literature review, there are generally about 68 species of mammals expected to occur within the immediate area. There are generally 25 species which rarely occur, 2 species that occur seasonally, 4 that occur occasionally, and 33 that occur abundantly within the project area. Considering the relative size of the mineral

exploration area, the mammal fauna will not be affected by the mineral exploration activities of the proponent. Namibia is seemingly well endowed with mammal diversity with around 250 species know to be present within the country (Griffin, 1998). There are currently 14 mammal species which are endemic to Namibia, including 11 species of rodents and small carnivores which are not well known. Griffin (1998), points out that most of these endemic mammals are associated with the Namib and Escarpment with 60% of these appearing to be rock-dwelling species. The author, Griffin (1998) further highlights that the endemic mammal fauna is best characterized by the endemic rodent family *Petromuridae* (Dassie rat) and the rodent genera *Gerbillurus* and *Petromyscus*. The table below shows the mammal species which are likely to occur within the study area. A full list, of mammal species that are likely to occur within the area, is in the appendix section at the end.

SCIENTIFIC NAME	COMMON NAME
Acinonyx jubatus	Cheetah
Antidorcas marsupialis	Springbok
Atelerix frontalis angolae	Southern African Hedgehog
Canis mesomelas	Black-backed Jackal
Caracal caracal	Caracal
Crocuta crocuta	Spotted Hyena
Cynictis penicillata	Yellow Mongoose
Equus zebra hartmannae	Hartmann's Mountain Zebra
Felis nigripes	Black-footed Cat
Felis silvestris/lybica	African Wild Cat
Galerella sanguinea	Slender Mongoose
Genetta genetta	Small Spotted Genet
Ictonyx striatus	Striped Polecat
Lepus capensis	Cape Hare Secure
Lepus saxatilis	Scrub Hare
Manis temminckii	Ground Pangolin
Mellivora capensis	Honey Badger/Ratel
Oreotragus oreotragus	Klipspringer
Oryx gazella	Gemsbok
Otocyon megalotis	Bat-eared Fox
Panthera pardus	Leopard
Parahyaena (Hyaena) brunnea	Brown Hyena
Phacochoerus africanus	Common Warthog
Proteles cristatus	Aardwolf
Raphicerus campestris	Steenbok
Suricata suricatta marjoriae	Suricate
Sylvicapra grimmia	Common Duiker
Tragelaphus strepsiceros	Greater Kudu
Vulpes chama	Cape Fox

Table 5 Mamma	I species which	are likely to o	ccur within the	project area.
---------------	-----------------	-----------------	-----------------	---------------

4.7.4 Reptiles

The literature review showed that there are approximately 60 reptile species that are expected to occur in the site area. According to the Namibia Conservation Ordinance of 1975, there are four reptile species protected, namely:

SCIENTIFIC NAME	COMMON NAME	STATUS
Psammobates Oculiferus	Kalahari Tent Tortoise	Protected
Python Natalis	Southern African Python	Protected
Geochelone Pardalis	Leopard Tortoise	Protected
Varanus Albigularis	Veld Leguaan	Protected

Table 6 Protected reptile species in the project area	Table 6 Protected	reptile	species in	the	project area
---	-------------------	---------	------------	-----	--------------

Griffin (1998) highlighted the presence of 261 species of reptiles which are present in Namibia. These reptiles make up 30% of the reptile species found on the continent. 55 species of Namibian Lizards are classified as endemic (Griffin, 1998). The author, Griffin (1998), describes that more than 60% of the reptiles found in Namibia are protected by the conservation Ordinance. Although mineral exploration activities do affect reptile habitat, the project will not have any significant impact on the reptile species within the proposed mineral exploration area. Namibia, with 129 species of lizards, has one of the continent's richest lizard Fauna. The table in the appendix shows the reptile species which are likely to occur within the vicinity of the mineral exploration area.

4.8 Avifauna (Birds)

Simmons et al (2003) points that although Namibia's Avifauna is comperatively sparse compared to the high rainfall equatorial areas elsewhere in Africa, approximately 658 species have already been recorded with a diverse unique group of arid endemics. There are approximately 650 species of birds that have been recorded in Namibia, although the country's avifauna is comparatively sparse compared to the high rainfall equatorial areas in Africa (Brown & Lawson, 1989). Brown et al (1989) mentions that 14 species of birds are endemic or near endemic to Namibia with the majority of Namibian endemics occurring in the Savannah of which ten species occur in a north-south belt of dry Savannah in Central Namibia. Simmons (2003) recorded 63 species of birds within the vicinity of the project area. 650 bird species are recorded in Namibia, of which 160 species are present in area, especially after good rains fall (Christian,

41

2005). These birds consist of raptors, chats, larks and karoid species. Christian (2005) recorded the presence of the following bird species in the vicinity of the area, which include:

SCIENTIFIC NAME	COMMON NAME
Agapornis roseicollis	Rosy-faced Lovebird
Eupodotis rueppellii	Rüppell's Korhaan
Lanioturdus torquatus	White-tailed Shrike
Parus carpi	Carp's Tit
Phoeniculus damarensis	Violet Wood-Hoopoe
Poicephalus rueppellii	Rüppell's Parrot
Pternistis hartlaubi	Hartlaub's Spurfowl
Tockus damarensis	Damara Hornbil
Tockus monteiri	Monteiro's Hornbill

Table 7 Bird scpecies which are likely to occur within the site area.

4.9 Archaeology and Heritage Sites

A separate specialist study is annexed to this report.

4.10 Socio-Economic Environment

4.10.1 Demographics of Rehoboth

Rehoboth is a town of 21,000 inhabitants in central Namibia just north of the Tropic of Capricorn. Located on the B1 road, 90 kilometres south of the Namibian capital Windhoek, Rehoboth lies on a high elevation plateau with several natural hot-water springs. It receives sparse mean annual rainfall of 240 millimeters, although in the 2010/2011 a record 731 millimeters were measured. A population of Rehoboth was 21,380 in 2005. There is a popular Lake Oanob Resort near the town in the middle of African savanna.

Administratively, Rehoboth is classified as a town with its own council of 7 elected individuals. Rehoboth is divided into eight neighbourhoods, called blocks. The oldest part of the town is blocks A, B and C, whereby block B contains most public services and shops. Blocks F, G and H are the newest neighbourhoods. Public amenities

include a public hospital, primary and secondary schools, and a district court with resident magistrate. The Oanob Dam, approximately six kilometres from Rehoboth, supplies the town with fresh water. The town is served by Rehoboth railway station. There is also a private landing strip, for small aircraft near the Oanob Dam. To the west is Gamsberg Nature Reserve.

4.10.2 Social Economic Impact

Although a many people (including farmers) may be negatively affected by dust and noise, the explorer will ensure that these aspects are properly mitigated. Community meetings will be held from time to time by the proponent wherever possible, with the purpose of effectively communicating with the local community and to avoid any unexpected social impacts.

5. Assessment of Impacts

The purpose of this assessment of impacts section is to identify and consider the most pertinent environmental impacts and to provide possible mitigation measures that are expected from the mineral exploration activities on EPL 8102. Two different phases are associated with the proposed development. Firstly, the target generation (mapping and geophysical interpretation) phase, and secondly the drilling phase are being covered by this assessment. Should the mineral exploration activities cease in the future, an EIA will need to be conducted to deal with the associated changes to environment. Mitigation measures for the identified impacts are also provided in this Section.

The following assessment methodology was used to examine each impact identified:

Evaluation Criteria	Symbol	Significance of Rating
Nature of impact:	P or N	Effect the proposed activity would have on the affected environment which is positive (P) or negative (N)
Extent of impact:	0	On-Site (the site and it's immediate surrounds)
	L	Local (Mineral exploration Area)
	R	Regional (Hardap Region)
	Ν	National (Namibia)
	I	International
Duration of impact:	SD	Short Duration (0 to 5 years)
	MD	Medium Duration (5 to 15 years)
	LD	Long Duration (lifetime of the development)
Intensity of impact:	L	Low intensity where the natural, cultural and social functions and processes are not affected.
	Μ	Medium intensity where the affected environment is altered but natural, cultural and social functions and processes can continue.
	H	High intensity where the affected environment is altered to the extent that natural, cultural and social functions and processes will temporarily or permanently cease.
Probability of impact:	LP	Low probability is when the possibility of the impact occurring is low.
	Ρ	Probable is when there is a distinct possibility that it will occur.
	HP	Highly probable is when the impact is most likely to occur.
	D	Definite where the impact will occur.

Significance of Impact: Further subdivided into impacts with mitigation (MM) measures and impacts with no mitigation measures (NMM).	L	Low Significance is when natural, cultural, social and economic functions and processes are not affected. If the impacts are adverse, mitigation is either easily achieved or little will be required, or both. If impacts are beneficial, alternative means of achieving this benefit are likely to be easier, cheaper, more effective and less time=consuming
	Μ	Medium Significance is when the affected environment is altered but natural, cultural, social and economic functions and processes can continue. An impact exists but is not substantial in relation to other impacts that might take effect within the bounds of those that could occur. In the case of beneficial impacts, other means of achieving this benefit are about equal in time, cost and effort.
	Η	High Significance is when the affected environment is altered to the extent that natural, cultural, social and economic functions and processes will temporarily or permanently cease. If impacts are adverse, there is no possible mitigation that could offset the impact, or mitigation is difficult, expensive, time consuming or a combination of these. In the case of beneficial impacts, the impact is of a Substantial order within the bounds of impacts that could occur.

5.1. Overall socio-economic benefits and issues

5.1.1. Socio-economic benefits

The project has great potential to improve livelihoods and contribute to sustainable development within the surrounding community. Community meetings will be held from time to time by the proponent wherever possible, with the purpose of effectively communicating with the local community and to avoid any unexpected social impacts.

5.1.1.1. Potential Direct Benefits

Direct capital investment: The mineral exploration project will require a significant capital investment of at least N\$ 25 million. This will be used for mapping, sampling and drilling.

Stimulation of skills transfer: Due to the nature of mineral exploration projects, the proponent will implement ad-hoc training programme for some of its staff members. Training programmes will be well structured and staff members will permanently benefit from these training programmes.

Job creation: With the potential employment of 15 permanent people and atleast 100 temporary workers, this means that many people will benefit from the project during the on-going phase.

5.1.1.2. Potential Indirect Benefits

- The data generated from the exploration programme will be made available to the Ministry of Mines and Energy, Namwater and the Ministry of Agriculture for future research purposes.
- General enhancement of the health conditions and quality of life for a few people in the surrounding settlements.
- Of significance is the prospect of diversification of the surrounding economy, which is presently mainly focussed on farming and tourism.

5.1.1.3. General socio-economic concerns

Notwithstanding the above benefits there are a few concerns that could reduce or counteract the above benefits related to the project, as follows:

- As the movement of staff and contractors to and from the area increases, the risk of spread of HIV/AIDS and Covid-19 increases.
- Increased influx of people to the area as people come in search of job opportunities during the target generation and drilling phase of the mineral exploration project; and
- Increased informal settlement and associated problems.

Table 9 Impact evaluation for socio-economy

Identified	Significance		Duration	Extent	Intensity	Probability
Impact	NMM	MM				
Increased spread of HIV/AIDS & Covid-19	М	L	LD	N	М	LP
Increased influx of people to the area	L	L	SD	L	L	Р
Increased informal settlement in the area	М	L	MD	L	L	LP

5.2. Mineral Exploration phases and associated issues

5.2.1. Mapping and Geophysical Survey Phase of the Project

The following potential effects on the environment during the target generation phase of the mineral exploration project have been identified:

5.2.1.1. Dust

Dust may be generated during this phase and might be aggravated during the winter months when strong winds occur. Dust will be generated by the vehicles moving in the area. Fall out dust settling on vegetation is likely to cause local disruptions in herbivorous and predatory complexes and should be minimised as far as possible.

5.2.1.2. Noise

Noise will most likely be generated by vehicles during the target generation phase. It is recommended that vehicle movement be limited to normal daytime hours to allow nocturnal animals to roam freely at night.

5.2.1.3. Safety and Security

During mapping phase, small tools and equipment will be used on site. This increases the possibility of injuries, and the responsible manager must ensure that all staff members are briefed about the potential risks of injuries on site. The manager is further advised to ensure that adequate emergency facilities, including first aid kits, are available on site. All Health and Safety standards specified in the Labour Act should be complied with.

Should a camp be necessary at a later stage, it should be in such a way that it does not pose a risk to wildlife that roam the area.

5.2.1.4. Visual

The proposed exploration activities will take place at a reasonable distance from any road. As such, any visual impact that might be caused by the exploration team will be minimised. In some parts of the area, the topography of the mineral exploration site is slightly elevated.

Identified	Significance		Duration	Extent	Intensity	Probability
Impact	NMM	ММ				
Dust	L	L	SD	L	L	Р
Noise	М	L	SD	L	М	D
Safety & Security	L	L	SD	0	L	Р
Visual	L	L	MD	0	L	LP

Table 10 Impact evaluation for the target generation phase of the project

5.2.2. Drilling Phase of the Project

During the operation phase of the project, bore holes will be drilled. To conveniently refuel company vehicles without driving long distances, a small portable fuel storage tank will be brought on site.

5.2.2.1. Air Quality

In terms of air quality, emissions will be given off by 4x4 vehicles and the drill rig. Dust will also be produced by the drill rig and the movement of vehicles in the area.

5.2.2.2. Fire and Explosion Hazard

Hydrocarbons are volatile under certain conditions and their vapours in specific concentrations are flammable. If precautions are not taken to prevent their ignition, fire and subsequent safety risks may arise.

All fuel storage and handling facilities in Namibia must however comply with strict safety distances as prescribed by SANS 10089. SANS 10089 is adopted by the Ministry of Mines and Energy as the national standard.

It must further be assured that enough water is available for fire firefighting purposes. In addition to this, all personnel must be sensitised about responsible fire protection measures and good housekeeping such as the removal of flammable materials including rubbish, dry vegetation, and hydrocarbon-soaked soil from the vicinity of the exploration area. Regular inspections should be carried out to inspect and test firefighting equipment and pollution control materials at the drilling site.

All fire precautions and fire control at the site must be in accordance with SANS 10089-1:1999, or better. A holistic fire protection and prevention plan is needed.

Experience has shown that the best chance to rapidly put out a major fire, is in the first 5 minutes. It is important to recognise that a responsive fire prevention plan does not solely include the availability of firefighting equipment, but more importantly, it involves premeditated measures and activities to timeously prevent, curb and avoid conditions that may result in fires. An integrated fire prevention plan should be drafted before drilling.

5.2.2.3. Generation of Waste

Solid waste be generated from contractors, staff members and other visitors to the area. Care should be taken when handling waste material.

The types of waste that could be generated during operation include hazardous industrial waste (e.g., lubricants), general industrial waste (e.g., scrap material), and domestic waste (e.g., packaging). The waste will be temporarily handled and stored on site before being removed for final disposal at permitted waste disposal facilities. A registered Waste Management Company would be contracted to remove all hazardous waste from the exploration site. Ablution facilities will use chemical toilets and/or sealed septic tanks and the sewerage taken to the Rehoboth periodically. No waste will be discharged on site.

5.2.2.4. Health and Safety

The drilling programme operations can cause serious health and safety risks to workers on site. Occupational exposures are normally related to the dermal contact with fuels and inhalation of fuel vapours during handling of such products. For this reason, adequate measures must be brought in place to ensure safety of staff on site, and includes:

- Proper training of operators.
- First aid treatment.
- Medical assistance.
- Emergency treatment.
- Prevention of inhalation of fumes.
- Protective clothing, footwear, gloves and belts; safety goggles and shields.
- Manuals and training regarding the correct handling of materials and packages should be in place and updated as new or updated material safety data sheets becomes available.
- And Monitoring should be carried out on a regular basis, including accident reports.

5.2.2.5. Fauna

Mineral exploration activities may have minor disturbances on the habitat of a few

species but no significant impacts on the animals are expected. The proponent shall ensure that no animal shall be captured, killed or harmed by any of the employees in any way. Wildlife poaching will strongly be avoided as this is an offence and anyone caught infringing in this regard will face suspension from the project and will be liable for prosecution.

5.2.2.6. Vegetation

The natural vegetation is seemingly undisturbed in the project area except for grasses, which have been grazed by livestock and wild animals. Some vegetation species in the area may be adversely impacted by the project. The type of vegetation that might be affected by the project are:

- Bushes
- Ephemeral grasses
- Small trees

Some of the sensitive vegetation types in the area include:

- Shallow drainage line vegetation
- Scrublands surrounding the mineral exploration area

Certain species regarded as particularly important for conservation may yet be identified and made known via an Addendum to this report. If particularly important species are found, they will be located by GPS and their locations communicated to the Ministry of Environment and Tourism. Such locations will then be demarcated and completely avoided.

5.2.2.7. Avifauna

Birds or Nest sites will not be disturbed by any employee, tourist, or contractor. Should the employees observe any bird nesting sites for vultures, they will be reported to the Ministry of Environment and Tourism and the site will be avoided.

5.2.2.8. Alien Invasive Plants

Disturbance to the natural environment often encourages the establishment of alien

invasive weed species. Some of the plant species that could become invasive in the area are listed below:

- Prosopis glandulosa
- Lantana camara
- Cyperus esculentus
- Opuntia imbricate
- Cereus jamacara
- Melia azedarach

There are numerous ways in which invasive species can be introduced deliberately or unintentionally.

5.2.2.9 Heritage Impacts

Appropriate measures will be undertaken upon discovering any new archaeological sites. All archaeological remains are protected under the National Heritage Act (2004) and will not be destroyed, disturbed, or removed. The Act also requires that any archaeological finds be reported to the Heritage Council Windhoek.

Identified	Signif	icance	Duration	Extent	Intensity	Probability
Impact	NMM	MM				
Air Quality	М	L	LD	L	М	HP
Fire & Explosion Hazard	Н	М	SD	0	М	LP
Generation of waste	М	L	LD	0	L	D
Health and Safety	Н	М	MD	N	L	Р
Fauna	М	L	MD	L	M	D
Vegetation	М	L	MD	L	М	D
Avifauna	Μ	L	MD	L	Μ	LP
Alien Invasive Plants	М	L	MD	L	Μ	Р
Heritage	Μ	L	LD	0	Н	LP

Table 11 Impact evaluation for the operational phase of the project

5.2.2.10 Groundwater Impacts

Mineral exploration activities may affect the availability of water and the quality thereof. exploration works may affect the water availability for deep rooted trees in riverbeds. Surface water for animals may be affected by mineral exploration activities.

51

6. Environmental Management Plan

6.1 Overview

This Environmental Management Plan is intended to give effect to the recommendations of the Environmental Impact Assessment. To achieve this goal, it is essential that all personnel involved on the mineral exploration are fully aware of the environmental issues and the means to avoid or minimize the potential impacts of activities on site. The proposed mineral exploration activities are summarized in Section 3 of the scoping report above. Legal and policy requirements are well known and understood by the proponent, its employees and contractors and will be strictly enforced by its management team. A general description of the environment is contained in Section 4. Issues and concerns identified in the EIA will form a set of environmental specifications that will be implemented on site. It is the intention that these environmental specifications should form the basis for an agreement between the proponent and the Ministry of Environment and Tourism. By virtue of that agreement, these specifications will become binding on the proponent.

Environmental management requires a joint effort on the part of all parties involved. The proponent has assigned certain roles to ensure that all players fulfil their responsibilities in this regard.

6.2 Environmental Management Principles

The proponent will ensure that all parties involved in the project uphold the following broad aims:

- All persons will be required to conduct all their activities in a manner that is environmentally and socially responsible. This includes all consultants, contractors, and sub-contractors, transport drivers, guests and anyone entering the exploration areas in connection with the mineral exploration project.
- 2. Health, Safety and Social Well Being
- Safeguard the health and safety of project personnel and the public against potential impacts of the project. This includes issues of road safety, precautions against natural dangers on site, and radiation hazards; and,
- Promote good relationships with the local authorities and their staff.

- 3. Biophysical Environment
- Wise use and conservation of environmental resources, giving due consideration to the use of resources by present and future generations.
- Prevent or minimise environmental impacts.
- Prevent air, water, and soil pollution, Biodiversity conservation and Due respect for the purpose and sanctity of the area.

To achieve these aims, the following principles need to be upheld.

A. Commitment and Accountability:

The proponent's senior executives and line managers will be held responsible and accountable for:

Health and safety of site personnel while on duty, including while travelling to and from site in company vehicles and environmental impacts caused by mineral exploration activities or by personnel engaged in the mineral exploration activities, including any recreational activities carried out by personnel in the area

B. Competence

The proponent will ensure a competent work force through appropriate selection, training, and awareness in all safety, health and environmental matters.

C. Risk Assessment, Prevention and Control

Identify, assess and prioritise potential environmental risks. Prevent or minimize priority risks through careful planning and design, allocation of financial resources, management and workplace procedures. Intervene promptly in the event of adverse impacts arising.

D. Performance and Evaluation

Set appropriate objectives and performance indicators. Comply with all laws, regulations, policies and the environmental specifications. Implement regular monitoring and reporting of compliance with these requirements.

E. Stakeholder Consultation

Create and maintain opportunities for constructive consultations with employees, authorities, other interested or affected parties. Seek to achieve open exchange of information and mutual understanding in matters of common concern.

F. Continual Improvement

Through continual evaluation, feedbacks, and innovation, seek to improve performance about social health and well-being and environmental management throughout the lifespan of the mineral exploration project.

G. Financial Provisions for Mineral exploration

In line with Namibia's environmental rehabilitation policy, the proponent will make the necessary financial provision for compliance with the EMP.

6.3 Impacts on the Bio-physical Environment

6.3.1 Impacts on Archaeological Sites

The **nature of impact** is outlined below:

- Potential damage to archaeological sites because of vehicle tracks, footprints and actions of contractors, employees and visitors of the mineral exploration site.
- As the mitigation measures below are fully enforced, any impact will be significantly reduced compared to with present situation.

Mitigation Measures to be enforced:

- Buffer zones will be created around the sites.
- Adhere to practical guidelines provided by an archaeologist to reduce the archaeological impact of mineral exploration activities.

54

- All archaeological sites to be identified and protected before further exploration commences.
- Notices/information boards will be placed on sites.
- Training employees regarding the protection of these sites.

Methods for monitoring:

• An archaeologist will inspect any identified archaeological sites before commencing with the mineral exploration activities.

6.3.2 Impacts on Fauna

The **nature of impact** is outlined below:

- Movement of vehicles in and out of the site.
- Noise produced by moving earth-moving equipment.

Mitigation Measures to be enforced:

- Some habitat areas such as trees of the riverbeds and tunnels outcrops will be avoided wherever possible.
- A fauna survey will be conducted to determine the effect of fragmented habitat on game species should the need arise.
- No animals shall be killed, captured, or harmed in any way.
- No foodstuff will be left lying around as these will attract animals which might result in human-animal conflict.
- Care will be taken to ensure that no litter is lying around as these may end up being ingested by wild animals
- No animals shall be fed. This allows animals to lose their natural fear of humans, which may result in dangerous encounters.

Methods for monitoring:

• Regular monitoring of any unusual signs of animal habitat.

6.3.3 Impacts on Avifauna

Birds or Nest sites will not be disturbed by any employee, visitor or contractor.

6.3.4 Impact on Vegetation

The nature of impact is outlined below:

- Negative impacts on plants from trenching, compacting and removal of plants.
- Negative Impact from movement of vehicles and the movement of people around the site.
- Negative impacts from land-clearing and mineral exploration operations.

Mitigation Measures to be enforced:

- Environmental considerations will always be adhered to before clearing roads, trenching and excavating.
- Paths and roads will be aligned to avoid root zones. Permeable materials will be used wherever possible.
- The movement of vehicles in riverbeds, rocky outcrops and vegetation sensitive areas will be avoided.
- The movement of vehicles will be restricted to certain tracks only.
- Areas with species of concern will be avoided.
- Ministry of Environment and Tourism will be informed of any protected species which will be transplanted in consultation with MET.

6.3.5 Impacts of Alien invasive Plants

The **nature of impact** is outlined below:

- Plant or seed material may adhere to car tyres or animals
- Seed or plant material may be imported to site in building materials if the source is contaminated.
- Seeds may blow from debris removed at sites.

Mitigation Measures to be enforced:

- The explorer will ensure that debris is properly disposed of.
- Vehicle tyre inspections can be carried out although this may not be a practical mitigation measure.
- Eradicating alien plants by using an Area Management Plan

Methods for monitoring:

• Regular monitoring of any unusual signs of alien species.

6.3.6 Impacts on Socio-Economic

The nature of impact is outlined below:

- Impact from loss of grazing for domestic livestock in "exclusive use zone"
- Impacts on cultural and spiritual values.
- Demographic factors: Attraction of additional population that cannot benefit from the project.
- Perception of Health and Safety risks associated with mineral exploration.

Mitigation Measures to be enforced:

- The population change can be mitigated by employing people from the local community and encouraging the contractors to employ local individuals.
- The perception of risks will be mitigated by putting up safety signs wherever possible and ensuring that all employees and visitors to the site undergo a safety induction course.

Methods for monitoring:

• Public meetings will be held by the proponent whenever necessary.

6.3.7 Visual Impacts

The nature of impact is outlined below:

• Tracks and damaged vegetation caused by the mineral exploration vehicles.

Mitigation Measures to be enforced:

• Environmental considerations will be always adhered to before clearing roads, trenching and excavating.

Methods for monitoring:

• Employees will be trained on the importance of minimising visual impacts.

6.3.8 Use of Natural Resources

Water and electricity are very scarce in Namibia. During the exploration, best international practices will be considered as a minimum standard for operation. The bulk of the power supply to the exploration site will be sourced from the proponent's own generator. The proponent will maximise water recycling opportunities wherever possible.

6.3.9 Generation of Solid Waste

Correct management of solid waste will involve a commitment to the full waste life cycle by all the employees and contractors of the site. The Proponent's goal is to avoid the generation of solid waste in the first place and if not possible, to minimise the volumes generated by looking at technologies that promote longevity and recycling of products. Ideally, the proponent should transport solid waste to a registered site for disposal. However, it is not certain if such facilities are available in the area or if they have the capacity to handle large increases in volume. Appropriate on-site facilities will be designed to store large volumes of waste.

6.3.10 Noise

The **nature of impact** is outlined below:

- Movement of people, and vehicles.
- Noise may be generated from an airborne geophysical survey which may be carried out at a later stage.

Mitigation Measures to be enforced:

• Disturbance to fauna that roam the area will be minimized by training the employees on ways to minimise noise.

6.3.11 Air Quality

The **nature of impact** is outlined below:

• Dust from movement of people, vehicles, and earth-moving machinery. Emissions from vehicles and drill rigs as well.

Mitigation Measures to be enforced:

- All staff on should be equipped with dosimeters that measure exposure levels to radiation.
- All staff must be made aware of the health risk and obliged to wear dust masks.

6.4 Summary of Environmental Management Plan during construction, operation and decommissioning phases

	Construction/Initial Phase		
Environmental Impact	Proposed mitigation measures	Responsibility	Monitoring plan
Air pollution	 Control speed and operation of construction vehicles. Prohibit idling of vehicles. Maintenance of vehicles and equipment. Sensitize field exploration workers and contractors. Workers should be provided with dust masks if working in sensitive areas. 	Site Manager	 Amount of dust produced. Level of Landscaping carried out.
Noise pollution	 Maintain equipment and vehicles. Field work should only be carried out only during daytime i.e. 08h00 to 17h00. Workers should wear earmuffs if working in noisy section. Management to ensure that noise is kept within reasonable levels. 	 Management 	Amount of noise
Solid waste	 Any debris should be collected by a waste collection company If trenches are dug, waste should be re-used or backfilled. The site should have waste receptacles with bulk storage facilities at convenient points to prevent littering during exploration. 		Presence of well- Maintained receptacles and central collection point.

			
Oil leaks and spills	 Vehicles and equipment should be well maintained to prevent oil leaks. Contractor should have a designated area where maintenance is carried out and that is protected from rainwater. All oil products chould be handled carefully. 	Contractor	No oil spills and leaks on the site
First aid	 All oil products should be handled carefully. A well-stocked first aid kit shall be maintained by qualified personnel 	Management	Contents of the first aid kit.
Visual	 Environmental considerations will be adhered to at all times before clearing roads, trenching and excavating. 	Management	• Employees will be trained on the importance of minimising visual impacts.
Archaeological Sites	 Buffer zones will be created around the sites. Adhere to practical guidelines provided by an archaeologist to reduce the archaeological impact of mineral exploration activities. All archaeological sites to be identified and protected before further exploration commences. 	Management	Register of all archaeological sites identified.
Occupation al Health and Safety	 Provide Personal Protective Equipment Train workers on personal safety and how to handle equipment and machines. A well-stocked first aid kit shall be maintained by qualified personnel. Report any accidents / incidences and treat and Compensate affected workers. Provide sufficient and suitable sanitary conveniences which should be kept clean. 	 Contractor Management 	 Workers using Protective Equipment. Presence of Well stocked First Aid Box. Clean sanitary facilities.
Fauna	 Some habitat areas such as trees of the riverbeds and tunnels outcrops will be avoided wherever possible. A fauna survey will be conducted to determine the effect of fragmented habitat on game species should the need arise. No animals shall be killed, captured or harmed in any way. No foodstuff will be left lying around as these will attract animals which might result in humananimal conflict. 	Management	 Regular monitoring of any unusual signs of animal habitat.
Alien Invasive Plants	 The explorer will ensure that debris is properly disposed off. Vehicle tyre inspections can be carried out although this may not be a practical mitigation measure. Eradicating alien plants by using an Area Management Plan 	Management Contractor	 Regular monitoring of any unusual signs of alien species.
Loss of vegetation	 Environmental considerations will be adhered to at all times before clearing roads, trenching and excavating. Paths and roads will be aligned to avoid root zones. Permeable materials will be used wherever possible. The movement of vehicles in riverbeds, rocky outcrops and vegetation sensitive areas will be avoided. The movement of vehicles will be restricted to certain tracks only. 	 Contractor Management 	 Warning signs on site restored vegetation
	Operational Phase		

Environmental/	Proposed mitigation measures	Responsibility	Monitoring plan
Social Impact			
Noise pollution	 Maintain vehicles and drilling equipment. Exploration drilling should be carried out only during daytime. Workers to wear earmuffs if working in noisy section Management to ensure that noise is kept within reasonable levels. 	Contractor Management	Amount of noise
Visual	 Environmental considerations will be adhered to at all times before clearing roads, trenching and excavating. 	Management	 Employees will be trained on the importance of minimising visual impacts.
Fauna	 Some habitat areas such as trees of the riverbeds and tunnels outcrops will be avoided wherever possible. A fauna survey will be conducted to determine the effect of fragmented habitat on game species should the need arise. No animals shall be killed, captured or harmed in any way. No foodstuff will be left lying around as these will attract animals which might result in humananimal conflict. 		 Regular monitoring of any unusual signs of animal habitat.
Alien Invasive Plants	 The explorer will ensure that debris is properly disposed of. Vehicle tyre inspections can be carried out although this may not be a practical mitigation measure. Eradicating alien plants by using an Area Management Plan 		 Regular monitoring of any unusual signs of alien species.
Loss of vegetation	 Environmental considerations will be adhered to at all times before clearing roads, trenching and excavating. Paths and roads will be aligned to avoid root zones. Permeable materials will be used wherever possible. The movement of vehicles in riverbeds, rocky outcrops and vegetation sensitive areas will be avoided. The movement of vehicles will be restricted to certain tracks only. 	Management	 Warning signs on site restored vegetation
Solid waste	 Minimize solid waste generated on site. Recycle waste especially waste from trenching. Debris should be collected by waste collection company. Excavation waste should be re-used or backfilled. 	Contractor Management	 Amount of waste on Site Presence of well- Maintained receptacles and central collection point.
Oil leaks and spills	 Machinery should be well maintained to prevent oil leaks. Contractor should have a designated area where maintenance is carried out and that is protected from rainwater. All oil products should be stored in a site store and handled carefully. 		 No oil spills and leaks on the site.

Archaeological Sites First aid	 Buffer zones will be created around the sites. Adhere to practical guidelines provided by an archaeologist to reduce the archaeological impact of mineral exploration activities. All archaeological sites to be identified and protected before further exploration commences. 	Management	Register of all archaeologic al sites identified.
	 A well-stocked first aid kit shall be maintained by qualified personnel 		 Contents of the first aid kit.
Fire preparedness	 Firefighting drills carried out regularly. Firefighting emergency response plan. Ensure all firefighting equipment are regularly maintained, serviced and inspected. Fire hazard signs and directions to emergency exit, route to follow and assembly point in case of any fire incidence. 		 Number of fire drills carried. Proof of inspection on firefighting equipment. Fire Signs put up in strategic places. Availability of firefighting equipment.
Environment Health and Safety	 Train workers on personal safety and disaster preparedness. A well-stocked first aid kit shall be maintained by qualified personnel. Report any accidents / incidences and treat and compensate affected workers. Provide sufficient and suitable sanitary conveniences which should be kept clean. Conduct Annual Health and Safety Audits. 	Management	 Provide sanitary facilities. Copies of Annual Audit
	Decommissioning Phase		
Environmental/ Social Impact	Proposed mitigation measures	Responsibility	Monitoring plan/indicator
Noise & Air pollution	 Maintain plant equipment. Decommissioning works to be carried out only during daytime. Workers working in noisy section to wear earmuffs. Workers should be provided with dust masks. 		 Amount of noise
Disturbed Physical environment	 Undertake a complete environmental restoration programme and introducing appropriate vegetation 	Management	
Solid waste	 Solid waste should be collected by a contracted waste collection company Excavation waste should be re-used or backfilled. 	Contractor Management	Amount of waste on Site. Presence of well- maintained receptacles and central collection point.

Occupational Health and Safety	 Provide Personal Protective Equipment. Train workers on personal safety and how to handle equipment and machines. A well-stocked first aid kit shall be maintained by qualified personnel. Demarcate area under decommissioning. 		 Workers using Protective Equipment. Presence of a First Aid Box.
--------------------------------------	---	--	---

6.5 Monitoring, Auditing and Reporting

6.5.1 Inspections and Audits

During the life of the project, performance against the EMP commitments will need to be monitored, and corrective action taken where necessary, to ensure compliance with the EMP and relevant enviro-legal requirements.

6.5.1.1 Internal Inspections/Audits

The following internal compliance monitoring programme will be implemented:

- 1. Project kick-off and close-out audits will be conducted on all contractors. This applies to all phases, including drilling contract work during operations:
 - Prior to a contractor beginning work, an audit will be conducted by the applicable phase site manager to ensure that the EMP commitments are included in Contractors' standard operating procedures (SOPs) and method statements.
 - Following completion of a contractors work, a final close-out audit of the contractor's performance against the EMP commitments will be conducted by the applicable phase site manager.
- 2. Monthly internal EMP performance audits will be conducted during the construction/initial and decommissioning phases.
- Ad hoc internal inspections can be implemented by the applicable phase exploration manager at his/her discretion, or in follow-up to recommendations from previous inspection/audit findings.

6.5.1.2 External Audits

• At the close of each project phase, and annually during the operational phase, an independently conducted audit of EMP performance will be conducted.

- Specialist monitoring/auditing may be required where specialist expertise are required or in order to respond to grievances or authorities directives.
- Officials from the DEA may at any time conduct a compliance and/or performance inspection of mineral exploration operations. The proponent will be provided with a written report of the findings of the inspection. These audits assist with the continual improvement of the exploration project and the proponent will use such feedback to help improve its overall operations.

6.5.1.3 Documentation

Records of all inspections/audits and monitoring reports will be kept in line with legislation. Actions will be issued on inspection/audit findings. These will be tracked and closed out.

6.5.1.4 Reporting

Environmental compliance reports will be submitted to the Ministry of Environment and Tourism on a bi-annual basis.

6.5.2 Environmental Management System Framework

In order implement Environmental Management Practices, an Environmental Management System (EMS) will be established and implemented by the proponent and their Contractors. This subchapter establishes the framework for the compilation of a project EMS. The applicable exploration manager will maintain a paper based and/or electronic system of all environmental management documentation. These will be divided into the following main categories:

6.5.2.1 Policy and Performance Standards

A draft environmental policy and associated objective, goals and commitments has been included in the EMP. The mineral explorer may adapt these as necessary.

6.5.2.2 Enviro-Legal Documentation

A copy of the approved environmental assessment and EMP documentation will always be available by the proponent. Copies of the Environment Clearance Certificate and all other associated authorisations and permits will also be kept with the exploration team. In addition, a register of the legislation and regulations applicable to the project will be maintained and updated as necessary.

6.5.2.3 Impact Aspect Register

A register of all project aspects that could impact the environment, including an assessment of these impacts and relevant management measures, is to be maintained. This Draft EMP identifies the foreseeable project aspects and related potential impacts of the proposed project, and as such forms the basis for the Aspect-Impact Register, with the Project Activity. It is however noted that during the life of the project additional project aspects and related impacts may arise which would need to be captured in the Aspect-Impact Register. In this regard, the impact identification principles set forth in the scoping report can be used to update the Register. This method can be modified as required by the applicable exploration manager as necessary during the life of the project.

6.5.2.3 Procedures and Method Statements

In order to affect the commitments contained in this EMP, procedures and method statements will be drafted by the relevant responsible mineral exploration staff and Contractors. These include, but may not be limited:

- Standard operating procedures for environmental action plan and management programme execution.
- Incident and emergency response procedures.
- Auditing, monitoring and reporting procedures, and
- Method statements for EMP compliance for ad hoc activities not directly addressed in the EMP action plans.

All procedures are to be version controlled and signed off by the applicable exploration manager. In addition, knowledge of procedures by relevant staff responsible for the execution thereof must be demonstrable and training records maintained.

6.5.2.4 Register of Roles and Responsibilities

During project planning and risk assessments, relevant roles and responsibilities will be determined. These must be documented in a register of all environmental commitment roles and responsibilities. The register is to include relevant contact details and must be updated as required.

6.5.2.5 Site Map

An up-to-date map of the exploration site indicating all project activities is to be maintained. In addition to the project layout, the following detail must be depicted:

- Materials handling and storage.
- Waste management areas (collection, storage, transfer, etc.);
- Sensitive areas.
- Incident and emergency equipment locations; and Location of responsible parties.

6.5.2.6 Environmental Management Schedule

A schedule of environmental management actions is to be maintained by the applicable phase site managers and/or relevant Contractors. A master schedule of all such activities is to be kept up to date by the exploration manager. Scheduled environmental actions can include, but are not limited to:

- Environmental risk assessment.
- Environmental management meetings.
- Soil handling, management and rehabilitation.
- Waste collection
- Incident and emergency response equipment evaluations and maintenance
- Environmental training.
- Stakeholder engagement; Environmental inspections; and
- Auditing, monitoring and reporting.

66

6.5.2.7 Change Management

The EMS must have a procedure in place for change management. In this regard, updating and revision of environmental documentation, of procedures and method statements, actions plants etc. will be conducted as necessary to account for the following scenarios:

- Changes to standard operating procedures (SOPs).
- Changes in scope;
- Ad hoc actions.
- Changes in project phase; and
- Changes in responsibilities or roles

All documentation will be version controlled and require sign off by the applicable phase site managers.

6.6 Closure Plan

The closure vision for the proposed project is to establish a safe, stable and nonpolluting post-prospecting landscape that can facilitate integrated, self-sustaining and value generating opportunities, thereby leave a lasting positive legacy. The aim of the closure plan is to:

- Creating a safe, physically stable rehabilitated landscape that limits long-term erosion potential and environmental degradation.
- Sustaining long term catchment yield and water quality.
- Focusing on establishing a functional post-prospecting landscape that enables self-sustaining agricultural practices where possible.
- To encourage, where appropriate, the re-instatement of terrestrial and aquatic wetland biodiversity

6.6.1 Alternatives Considered

Considering that this is an exploration project, the proposed project is not complex, and the risks associated with prospecting are understood and can be mitigated at closure. Alternative options for closure are limited. There are only two options that have been considered as activity alternatives for the closure plan:

- **Preferred Alternative:** Closure or Backfill of boreholes with overburden removed during drilling.
- Alternative 2: To Leave boreholes open, in-order to allow for groundwater recharge by surface run-off.

6.6.2 Preferred Alternative: Rehabilitation/ Backfill of boreholes

Rehabilitation is the restoration of a disturbed area that has been degraded as a result of activities such as mining, road construction or waste disposal, to a land use in conformity with the original land use before the activity started. This also includes aesthetical considerations, so that a disturbed area will not be visibly different to the natural environment. This also involves maintaining physical, chemical and biological ecosystem processes in degraded environments, hence the preferred option of backfilling the boreholes with the overburden removed during development and cover with growth medium to establish vegetation. This option has several advantages as discussed below:

Advantages:

- The site will be aesthetically acceptable;
- The site will blend in with the environment;
- The site will be a suitable habitat for fauna and flora again.
- The site will be safe and pollution free;
- Revegetating the site will ensure that the site in non-erodible.

Opting for alternative 1, which is to leave boreholes without backfilling poses a risk in that, these boreholes may fill in with water, which may become attractive to wildlife and communities leading to drowning and the risk of being trapped in the declines. To mitigate these risks, it is necessary to backfill. Treatment technologies should be used to prevent decanting.

6.6.3 Closure Assumptions

This closure plan has been developed based on limited available information including environmental data. Some of the information currently available may need to be supplemented during the operational period. Therefore, several assumptions were made about general conditions, and closure and rehabilitation of the facilities at the site to develop the proposed closure actions. As additional information is collected during operations, these assumptions will be reviewed and revised as appropriate.

The assumptions used to prepare this plan include the following:

- The closure period will commence once the last planned weight of minerals has been extracted from the site for laboratory testing.
- The proposed prospecting sites will be adhered to minimise the potential impacts.
- Vegetation establishment will be in line with a project area's indigenous vegetation.
- Water management infrastructure developed for the operational phase will be retained for closure /end of the life of the project as necessary.
- There are limited opportunities for any infrastructure to be built on site and if any infrastructure is built, it will be of limited benefit to the community. Therefore, all buildings will be demolished.
- All hazardous and domestic waste will be transported offsite for disposal in licensed landfills.
- No roads are anticipated to be constructed to access the site; existing roads will be used as far as possible. Where access tracks have been developed in cases where there are no roads, these will be rehabilitated and closed as part of normal closure actions.

6.6.4 Closure and Rehabilitation Activities

The rehabilitation actions intended to be undertaken at the end of the life of the proposed prospecting activities are described below.

6.6.4.1 Infrastructure

All infrastructures will be decommissioned, and the footprints rehabilitated for the establishment of vegetation. Material inventories will be managed near the end of prospecting activities to minimize any surplus materials at closure. Where practicable, equipment and materials with value not needed for post-closure operations will be sold and or removed from the site. Equipment with scrap or salvage value will be removed from the site and sold to recyclers.

A soil contamination investigation will be conducted on completion of demolition activities. The purpose of this is to identify areas of possible contamination and design and implement appropriate remedial measures to ensure that the soil contaminants are removed. Closure actions will include:

- All power and water services to be disconnected and certified as safe prior to commencement of any decommissioning works;
- All remaining inert equipment and decommissioning waste will be disposed to the nearest licensed general waste disposal facility;
- Salvageable equipment will be removed and transported offsite prior and during decommissioning;
- All tanks, pipes and sumps containing hydrocarbons to be flushed or emptied prior to removal to ensure no hydrocarbon/chemical residue remains;

6.6.4.2 Boreholes

Closure of boreholes will entail backfilling with overburden stripped ahead of prospecting activities. All overburden should be replaced into the void and the final surface reshaped to simulate surrounding topography while ensuring that the surface is free draining.

Once backfilling is complete a growth medium cover will be placed, and vegetation will be established. There may be a requirement to include sacrificial erosion protection measures on the surface while vegetation is being established.

6.6.4.3 Roads

Existing roads will be used as far as possible. Closure actions concerning roads and parking areas will include:

- Removal of all signage, fencing, shade structures, traffic barriers, etc.
- All 'hard top' surfaces to be ripped along with any concrete structures.
- All potentially contaminated soils are to be identified and demarcated for later remediation; and
- All haul routes that have been treated with saline dust suppression water need to be treated, with the upper surface ripped and removed to designated contaminant disposal areas.

6.6.4.4 Remediation of Contaminated Areas

All soil, contaminated with hydrocarbons, will be identified, excavated, if possible, to at least 200 mm below the contaminated zone and then treated.

- All tanks, pipes and sumps containing hydrocarbons will be flushed or emptied.
- Removed soils will be managed as determined by the nature and extent of the contamination.
- Liquid storage tanks will be emptied, the structure removed/demolished and sub-surface holes filled; and
- All equipment in which chemicals have been stored or transported will be cleaned and disposed of in a suitable disposal facility.

6.6.4.5 Vegetation

Successful revegetation will help control erosion of soil resources, maintain soil productivity and reduce sediment loading in streams utilizing non-invasive plants that fit the criteria of the habitat (e.g. soils, water availability, slope and other appropriate environmental factors). Invasive species will be avoided, and the area will be managed to control the spread of these species.

To counter the effects of erosion, naturally occurring grassland species will be planted on slopes. These species will provide soil holding capacity and reduce runoff velocity. The flatter areas will be re-vegetated with the objective of creating a sustainable ecosystem. The occurrence of protected plant species will need to be determined before vegetation is removed and the required permits will be obtained for either destruction or relocation.

6.6.4.6 Waste Management

Waste management activities will include:

- Hazardous waste will be managed handled, classified and disposed.
- Non-hazardous will be disposed in the nearby licensed landfill site;
- Scrap and waste steel will be sold to recyclers.
- It may be necessary to fence temporary salvage yards for security reasons, particularly where these are located close to public roads.

7. Public Participation Process

The public participation process commenced with newspaper advertisements in two newspapers for five consecutive weeks. Site notices were placed, and a public meeting was held in Rehoboth on the 10th of August. Details on the issues raised and responses given are recorded in the appendix section of this report.

8. Conclusion

The scoping report is prepared for the Environmental Impact Assessment for mineral exploration on an area which is located 110 km's towards the southeast of Windhoek. Environmental scoping is a critical step in the preparation of an EIA for the proposed mineral exploration activities.

Basically, mineral exploration is relatively unsophisticated and rudimentary. The methods that will be employed are mainly target generation, target drilling, resource evaluation and mineral resource definition.

At this stage, electricity requirements for the project are minimal. The bulk of the power supply to the exploration site will be sourced from the proponent's own generator.

The EMP contains a set of Environmental Specifications that will form part of all contracts between the proponent and contractors such as lubrication companies. The requirements of the EMP will be enforced on site by the Management team, and periodic environmental audits will be undertaken and submitted to MET.

This EIA has been subject to a few limitations, which are explained as follows: -

• the time available in which to secure an environmental contract with the authorities; and,

The limited botanical work done to date did not raise any concerns but will be monitored on an on-going basis. If any "special" species of plants are found, these will be located by GPS. An addendum will then be added to the EMP to indicate localities that should be avoided, or to implement other appropriate measures about any special plants.

9. References

!Owos-Oab, E., 2014. THE IMPACT OF DECENTRALISED AGRICULTURAL EXTENSION SERVICE ON STOCK-RAISING IN DÂURES CONSTITUENCY OF THE ERONGO REGION: A CASE STUDY OF THE OKOMBAHE SETTLEMENT, Windhoek: University of Namibia Thesis.

Anon, 2011. *The 2011 Population and Housing Census,* Windhoek: Office of the President.

Barnard, P., 1998. *Biological diversity in Namibia - a country study,* Windhoek: Namibian National Biodiversity Task Force.

Brown, C. & Lawson, J., 1989. *Birds and electricity transmission lines in South West Africa/Namibia,* Windhoek: Madoqua.

Burke, A., 2003. *Floristic relationship between inselbergs and mountain habitats in the Central Namib.*, s.l.: Dinteria.

Calcutt, V., 2001. *Introduction to Copper: Mining & Extraction,* s.l.: Copper Development Association.

Christian, C., 2005. *Spitzkoppe Lodge Proposal Final Report,* Windhoek: Eco Plan (Pty) Ltd.

Green, C., 2012. *The Regulation of Sand Mining in South Africa,* Cape Town: University of Cape Town Thesis.

Griffin, E., 1998. *Species richness and biogeography of non-acarine arachnids in Namibia,* Windhoek: Biodiversity and Conservation.

Hoffmann, K., 1989. *New aspects of lithostratigraphic subdivision and correlation of late Proterozoic to early Cambrian rocks of the southern Damara Belt and their correlation with the central and northern Damara Belt and the Gariep Belt,* Windhoek: Communs geol. Surv. Namibia.

Kisters, A., 2008. *Introduction to the Damara Orogen,* Windhoek: Isotope Geology of Namibia.

Levinson, O., 1983. Diamonds in the Desert. Cape Town: Tafelberg.

Marshall, T. & Baxter-Brown, R., 1995. Basic principles of alluvial diamond exploration. *Journal of Geochemical Exploration*, pp. 278-293.

Mendelsohn, J., Jarvis, A., Roberts, C. & Robertson, T., 2002. *Atlas of Namibia: a portrait of the land and its people,* Cape Town: David Philip.

Mentes, H., 2012. *Design and Development of a Mineral Exploration Ontology,* Georgia: Georgia State University.

Meyer, H., 1991. Marine Diamonds off Southern Africa, s.l.: Diamond International .

Miller, R., 1992. *The mineral resources of Namibia.* Windhoek: Geological Survey of Namibia, Ministry of Mines & Energy. p2.3-93-96.

Mohr, S., Mudd, G. & Guirco, D., 2012. Lithium Resources and Production: Critical Assessment and Global Projections. *minerals,* pp. 65-84.

Miller, R., 2008. *The geology of Namibia.* Windhoek: Geological survey of Namibia, Ministry of Mines & Energy.

Schneider, G. & Seeger, K., 1992. Copper. In: s.l.:The Mineral Resources of Namibia, pp. 2.3, 1-172.

Simmons, R. & Komen, L., 2003. *Pussyfooting Around*, s.l.: Africa Geographic.

76

Appendix A

SCIENTIFIC NAME	COMMON NAME	STATUS	OCCURRENCE
Eidolon helvum	STRAW-COLORED FRUIT BAT	SECURE	SEASONAL
Nycteris thebaica	COMMON SLIT-FACED BAT	SECURE	ABUNDANTLY
Taphozous mauritianus	TOMB BAT	SECURE	SEASONAL
Rhinolophus fumigatus	RÜPPELL'S HORSESHOE BAT	SECURE	OCCASIONALLY
Rhinolophus darlingi	DARLING'S HORSESHOE BAT	SECURE	OCCASIONALLY
Rhinolophus denti	DENT'S HORSESHOE BAT	SECURE	OCCASIONALLY
Hipposideros commersoni	COMMERSON' S LEAF-NOSED BAT	SECURE	ABUNDANTLY
Hipposideros caffer	SUNDEVALL' S LEAF-NOSED BAT	SECURE	ABUNDANTLY
Chaerephon nigeriae	NIGERIAN FREE-TAILED BAT	SECURE	ABUNDANTLY
Mops midas	MIDAS FREE-TAILED BAT	SECURE	ABUNDANTLY
Tadarida aegyptiaca	EGYPTIAN FREE-TAILED BAT	SECURE	ABUNDANTLY
Miniopterus inflatus	GREATER LONG-FINGERED BAT	SECURE	RARELY
Miniopterus schreibersi	SCHREIBERS' LONG- FINGERED BAT	SECURE	ABUNDANTLY
Neoromicia capensis	CAPE SEROTINE BAT	SECURE	ABUNDANTLY
Neoromicia zuluensis	ALOE SEROTINE BAT	SECURE	RARELY
Nycticeinops schlieffenii	SCHLIEFFEN' S BAT	SECURE	RARELY
Scotophilus dingani	AFRICAN YELLOW BAT	SECURE	ABUNDANTLY
Atelerix frontalis	SOUTHERN AFRICAN HEDGEHOG	UNKNOWN, RARE?	RARELY
Crocidura fuscomurina	TINY MUSK SHREW	SECURE	RARELY
Crocidura hirta	LESSER RED MUSK SHREW	SECURE	ABUNDANTLY
Galago moholi	SOUTHERN AFRICAN BUSHBABY	UNKNOWN, RARE?	ABUNDANTLY
Papio ursinus	CHACMA BABOON	SECURE	ABUNDANTLY
Lepus victoriae		SECURE	ABUNDANTLY
Xerus inaurus	CAPE GROUND SQUIRREL	SECURE	ABUNDANTLY
Funisciurus congicus	STRIPED TREE SQUIRREL	SECURE	RARELY
Saccostomus campestris	POUCHED MOUSE	SECURE	ABUNDANTLY
Tatera leucogaster	BUSHVELD GERBIL	SECURE	ABUNDANTLY
Tatera brantsii	HIGHVELD GERBIL	SECURE	ABUNDANTLY
Desmodillus auricularis	SHORT-TAILED GERBIL	SECURE	RARELY
Gerbillurus paeba	PYGMY GERBIL	SECURE	ABUNDANTLY
Steatomys pratensis	FAT MOUSE	SECURE	ABUNDANTLY
Malacothrix typica	LARGE-EARED MOUSE	SECURE	RARELY
Mus indutus	KALAHARI PYGMY MOUSE	SECURE	ABUNDANTLY
Lemniscomys rosalia	SINGLE-STRIPED MOUSE	SECURE	RARELY
Rhabdomys pumilio	STRIPED MOUSE	SECURE	ABUNDANTLY
Thallomys paedulcus	TREE RAT	SECURE	ABUNDANTLY
Thallomys nigricauda	BLACK-TAILED TREE RAT	SECURE	ABUNDANTLY
Aethomys namaquensis	NAMAQUA ROCK RAT	SECURE	RARELY
Aethomys chrysophilus	RED VELD RAT	SECURE	ABUNDANTLY
Zelotomys woosnami	WOOSNAM'S DESERT RAT	RARE	RARELY
Mastomys natalensis	NATAL MULTIMAMMATE MOUSE	SECURE	ABUNDANTLY
Mastomys coucha	MULTIMAMMATE MOUSE	SECURE	ABUNDANTLY
Graphiurus murinus	WOODLAND DORMOUSE	SECURE	ABUNDANTLY
Pedetes capensis	SPRINGHARE	SECURE	ABUNDANTLY
Hystrix africaeaustralis	SOUTHERN AFRICAN PORCUPINE	SECURE	ABUNDANTLY
Cryptomys damarensis	DAMARA MOLE RAT	SECURE	ABUNDANTLY
	AFRICAN WILD CAT	ENDANGERED &	
Felis lybica		SUPERFICIAL	RARELY

RARE? RARE / AMBIGUOUS & SUPERFICIAL RARE / AMBIGUOUS & SUPERFICIAL RARE // ARE // ARE // AUNDANTIV Panthera pardus LEOPARD SECURE / SUPERFICIAL RARE // AUNDANTIV Panthera pardus LEOPARD SECURE / SUPERFICIAL RARE // AUNDANTIV Panthera leo LION AMGRED / SUPERFICIAL RARE // AUNDANTIV Acinonyx jubatus CHEETAH SUPERFICIAL SUPERFICIAL RARE // RARE // SUPERFICIAL RARE // AUNDANTIV Civetticis civetta CIVET RARE // RARE // SUPERFICIAL RARE // AUNDANTIV Ganeta maculata SMALL SPOTTED GENET (Baronomy) ABUNDANTIV Ganeta maculata SMALL SPOTTED GENET (Baronomy) ABUNDANTIV Ganeta sanguineus SLENDER MONGOOSE SECURE ABUNDANTIV Helgale parvula DWARF MONGOOSE SECURE ABUNDANTIV ABUNDANTIV Parahyaena brunnea BROWN HYAENA SECURE ABUNDANTIV ENDERFICIAL EXTINCT Parahyaena brunnea BLACK BACKED JACKAL SECURE ABUNDANTIV ENDANGERED // KNOWN ENDANGERED // SUPERFICIAL EXTINCT Oroouta crosola SPOTTED HYAENA SUPERFICIAL	Felis nigripes	SMALL - SPOTTED CAT	INDETERMINATE; PERIPHERAL;	
Caracal caracal CARACAL SECURE ApunDanTLY Panthera pardus LEOPARD SECURE? & ARRELY ARRELY Panthera pardus LEOPARD SUPERFICIAL RARELY Panthera leo LION AMBGRED? & SUPERFICIAL EXTINCT Acinonyx jubatus CHEETAH INABCOUNTELY ABUNDANTLY Acinonyx jubatus CHEETAH RARE? & SUPERFICIAL RARE!Y Civetticitis civetta CIVET RARE? & SUPERFICIAL RARE!Y Genetta maculata SMALL-SPOTTED GENET (axonomy) ABUNDANTLY Galardia sanguineus SLENDER MONGGOSE SECURE ABUNDANTLY Malogia panzia DWARF MONGGOSE SECURE ABUNDANTLY Mangos mungo BANDED MONGGOSE SECURE ABUNDANTLY Crocuta crocuta SPOTTED HYAENA SUPERFICIAL EXTINCT Malogabarula VELLOW MONGOOSE SECURE ABUNDANTLY Crocuta crocuta SPOTTED HYAENA SUPERFICIAL EXTINCT Mangeneabrunea BROWN HYAENA SUPERFICIAL ABUNDANTLY	l eptailurus serval	SERVAL		RARELY
Panthera pardus LEOPARD SECURE? & SUPERFICIAL RARELY Panthera leo LION AMBIGUOUS(END ANGERED) & SUPERFICIAL EXTINCT Acinonyx jubatus CHEETAH INADEOUATELY KNOWN (ENDANGERED?) & SUPERFICIAL ABUINDANTLY Civetticits civeita CIVET AMBIGUOUS, RARE? & SUPERFICIAL ABUINDANTLY Genetta maculata SMALL-SPOTTED GENET SECURE ABUINDANTLY Galardia sanguineus SLENDER MONGOOSE SECURE ABUINDANTLY Hologale parvula DWARF MONGOOSE SECURE ABUINDANTLY Vangos mungo BANDED MONGOOSE SECURE ABUINDANTLY Vangos mungo BANDED MONGOOSE SECURE ABUINDANTLY Crocuta crocuta SPOTTED HYAENA SUPERFICIAL EXTINCT Vangos mungo BANDED MONGOOSE SECURE? ABUINDANTLY Parahyaena brunnea BROWN HYAENA SUPERFICIAL EXTINCT INADEOUDATELY KNOWN INADEOUDATELY KNOWN AARDWOLF ENDANGERED? & SUPERFICIAL SUPERFICIAL Crocuta crocuta BAT-EARED FOX SUPERFICIAL SUPERFICIAL <td>•</td> <td></td> <td></td> <td></td>	•			
SUPERFICIAL FARELY Panthera leo LION AMBIGUOUS(END ANGERED) & SUPERFICIAL EXTINCT Acinonyx jubatus CHEETAH INADEQUATELY KNOWN EXTINCT Civettictis civetta CIVET ABBIGUOUS, RARE2 & SUPERFICIAL RARE14 Civettictis civetta CIVET ABUNDANTLY ABUNDANTLY Genetta maculata SMALL-SPOTTED GENET (aconomy) ABUNDANTLY Galarella sarguineus SLENDER MONGOOSE SECURE ABUNDANTLY Mungos mungo BANDED MONGOOSE SECURE ABUNDANTLY Oricita penicilata YELLOW MONGOOSE SECURE ABUNDANTLY Crocuta crocuta SPOTTED HYAENA SUPERFICIAL EXTINCT Parahyaena brunnea BROWN HYAENA INADEQUATELY KNOWN (ENDANGERED?) (ENDANGERED?) OCCASIONALLY Proteles cristatus AARDWOLF INADEQUATELY KNOWN ABUNDANTLY ABUNDANTLY Crocuta crocuta BILACK-BACKED JACKAL SECURE ABUNDANTLY Crocuta cristatus AARDWOLF KNOWN ENDANGERED & SUPERFICIAL EXTINCT			SECURE? &	
Panthera leo LION ANGERED) & SUPERFICIAL EXTINCT Acinonyx jubatus CHEETAH INADEQUATELY KNOWN (ENDANGERED?) & SUPERFICIAL ABUNDANTLY Civetticlis civetta CIVET AMBIGUOUS, RARE? & SUPERFICIAL FARE? & SUPERFICIAL FARE? & SUPERFICIAL Genetta maculata SMALL-SPOTTED GENET SECURE ABUNDANTLY Galarella sampineus SLENDER MONGOOSE SECURE ABUNDANTLY Galarella sampineus SLENDER MONGOOSE SECURE ABUNDANTLY Mangos mungo BANDED MONGOOSE SECURE ABUNDANTLY Crocuta acocuta SPOTTED HYAENA SUPERFICIAL EXTINCT Parahyaena brunnea BROWN HYAENA SECURE ABUNDANTLY Proteles cristatus AARDWOLF INADEGUATELY (KNOWN (ENDANGERED?) 8 SUPERFICIAL EXTINCT Canis mesomelas BLACK-BACKED JACKAL SECURE ABUNDANTLY Lycaon pictus WILD DOG SUPERFICIAL SUPERFICIAL EXTINCT Vulpes chama CAPE FOX ENDANGERED? RARELY Poecilogale abinucha AFRICAN STRIPED WEASEL FOJANGERED?				RARELY
Acinonyx jubatus CHEETAH KNOWN (ENDANGERED?) SUPERFICIAL ABUNDANTLY Civetticils civetta CIVET AMBIOUOUS, RAPE? & SUPERFICIAL Genetta maculata ABUNDANTLY Genetta maculata SMALL-SPOTTED GENET SECURE - SP (taxonomy) ABUNDANTLY Galarella sanguineus SLENDER MONGOOSE SECURE ABUNDANTLY Galarella sanguineus SLENDER MONGOOSE SECURE ABUNDANTLY Mungos mungo BANDED MONGOOSE SECURE ABUNDANTLY Ornicits periodilata YELLOW MONGOOSE SECURE? ABUNDANTLY Crocuta crocuta SPOTTED HYAENA SECURE? ABUNDANTLY Parahyaena brunnea BROWN HYAENA SECURE? ABUNDANTLY Proteles cristatus AARDWOLF INADEQUATELY KNOWN (ENDANGERED?) ABUNDANTLY Canis mesomelas BLACK-BACKED JACKAL SECURE ABUNDANTLY Canis mesomelas BLACK-BACKED JACKAL SECURE ABUNDANTLY Cotocyon megalotis BAT-EARED FOX ENDANGERED? & SUPERFICIAL ENTINCT Cotocyon megalotis BAT-EARED FOX ENDANGERED? & SUPERFICIAL RABELY	Panthera leo	LION	ANGERED) &	EXTINCT
Civettial CIVET RARE? & SUPERFICIAL (aronomy) RARELY RARELY Genetta maculata SMALL-SPOTTED GENET SECURE (taxonomy) ABUNDANTLY Galarella sanguineus SLENDER MONGOOSE SECURE (avonomy) ABUNDANTLY Mungos mungo BANDED MONGOOSE SECURE (avonomy) ABUNDANTLY Mungos mungo BANDED MONGOOSE SECURE (avonomy) ABUNDANTLY Oricits periciliat YELLOW MONGOOSE SECURE (avonomy) ABUNDANTLY Crocuta crocuta SPOTTED HYAENA SUPERFICIAL SUPERFICIAL (coccasionally) EXTINCT Parahyaena brunnea BROWN HYAENA SUPERFICIAL (ENDANGERED?) & SUPERFICIAL (casis mesomelas BLACK-BACKED JACKAL SECURE (ENDANGERED ?) & SUPERFICIAL (casis mesomelas BLACK-BACKED JACKAL SECURE (avonomy) ABUNDANTLY Uples chama CAPE FOX SUPERFICIAL (casonomy) RARELY EXTINCT Vulpes chama CAPE FOX ENDANGERED ? (avonomy) RARELY Mais temminckii SAVANNA PANGOLIN SUPERFICIAL (conochaetes adricanus RARELY Paccioogue albinucha AFRICAN STRIPED WAESLE (FNDANGERED ? (BODANGERED ? (BODANGERED ? (Cononochaetes taurinus	Acinonyx jubatus	СНЕЕТАН	KNOWN (ENDANGERED?) & SUPERFICIAL	ABUNDANTLY
Cenetia maculata SMALL-SPOTED GENET (taxonomy) ABUNDANTLY Galarella sanguineus SLENDER MONGOOSE SECURE ABUNDANTLY Helogate parvula DWARF MONGOOSE SECURE ABUNDANTLY Mungos mungo BANDED MONGOOSE SECURE ABUNDANTLY Cyricits penicillata YELLOW MONGOOSE SECURE ABUNDANTLY Crocuta crocuta SPOTTED HYAENA SECURE 7.8 ENTINCT Parahyaena brunnea BROWN HYAENA SEOURE 7.8 ENTINCT Parahyaena brunnea BROWN HYAENA SUPERFICIAL OCCASIONALLY Proteles cristatus AARDWOLF INADEQUATELY KNOWN (ENDANGERED?) & SUPERFICIAL ABUNDANTLY Canis mesomelas BLACK-BACKED JACKAL SECURE ABUNDANTLY Lycaon pictus WILD DOG ENDANGERED ? ARELY Vulpes chama CAPE FOX ENDANGERED ? RARELY Ictoryx striatus STRIPED POLECAT SECURE ABUNDANTLY Mellivora capensis HONEY BADGER SECURE ABUNDANTLY Malit semminckii SAVANNA PANGOLIN	Civettictis civetta	CIVET	RARE? & SUPERFICIAL	RARELY
Helogale parula DWARF MONGOOSE SECURE ABUNDANTLY Mungos mungo BANDED MONGOOSE SECURE ABUNDANTLY Cynictis penicillata YELLOW MONGOOSE SECURE ABUNDANTLY Crocuta crocuta SPOTTED HYAENA SECURE? & EXTINCT EXTINCT Parahyaena brunnea BROWN HYAENA SECURE? & EXTINCT EXTINCT Parahyaena brunnea BROWN HYAENA (RDANGERED?) & SUPERFICIAL ABUNDANTLY Proteles cristatus AARDWOLF (RDANGERED?) & SUPERFICIAL ABUNDANTLY Canis mesomelas BLACK-BACKED JACKAL SECURE ABUNDANTLY Lycaon pictus WILD DOG ENDANGERED & SUPERFICIAL ABUNDANTLY Vulpes chama CAPE FOX ENDANGERED? RARELY Vulpes chama CAPE FOX ENDANGERED? RARELY Poecilogale albinucha AFRICAN STRIPED POLECAT SECURE ABUNDANTLY Malis temminckii SAVANNA PANGOLIN ENDANGERED & RARELY RARELY Marios temminckii SAVANNA PANGOLIN ENDANGERED & RARELY ABUNDANTLY Connochaetes taur	Genetta maculata	SMALL-SPOTTED GENET		ABUNDANTLY
Mungos mungo BANDED MONGOOSE SECURE ABUNDANTLY Cynictis penicillata YELLOW MONGOOSE SECURE ABUNDANTLY Crocuta crocuta SPOTTED HYAENA SECURE ABUNDANTLY Parahyaena brunnea BROWN HYAENA SUPERFICIAL EXTINCT Parahyaena brunnea BROWN HYAENA INADEQUATELY KNOWN (ENDANGERED?) & SUPERFICIAL OCCASIONALLY Proteles cristatus AARDWOLF INADEGUATELY KNOWN (ENDANGERED?) & SUPERFICIAL ABUNDANTLY Canis mesomelas BLACK-BACKED JACKAL SECURE ABUNDANTLY Lycaon pictus WILD DOG ENDANGERED? (BUPERFICIAL EXTINCT Otocyon megalotis BAT-EARED FOX ENDANGERED? (BUPERFICIAL EXTINCT Vulpes chama CAPE FOX ENDANGERED? BARELY ABUNDANTLY Vulpes chama CAPE FOX SECURE ABUNDANTLY Mellivora capensis HONEY BADGER SECURE ABUNDANTLY Poecilogale albinucha AFRICAN STRIPED WEASEL ENDANGERED? E?) RARELY Malit etmminckii SAVANNA PANGOLIN ENDANGERED? SUPERFICIAL RARELY <	Galarella sanguineus	SLENDER MONGOOSE	SECURE	ABUNDANTLY
Cynictis penicillata YELLOW MONGOOSE SECURE ABUNDANTLY Crocuta crocuta SPOTTED HYAENA SUPERFICIAL EXTINCT Parahyaena brunnea BROWN HYAENA INADEQUATELY KNOWN EXTINCT Proteles cristatus AARDWOLF INADEQUATELY KNOWN OCCASIONALLY Proteles cristatus AARDWOLF INADEQUATELY KNOWN ABUNDANTLY Canis mesomelas BLACK-BACKED JACKAL SECURE ABUNDANTLY Lycaon pictus WILD DOG ENDANGERED? & SUPERFICIAL EXTINCT Otocyon megalotis BAT-EARED FOX ENDANGERED? (taxonomy) RARELY Vulpes chama CAPE FOX ENDANGERED? (taxonomy) RARELY Volpes chama CAPE FOX SECURE ABUNDANTLY Mellivora capensis HONEY BADGER SECURE RARELY Mellivora capensis HONEY BADGER SUPERFICIAL RARELY Manis terminokii SAVANNA PANGOLIN SUPERFICIAL RARELY Maris terminokii GIRAFFE SUPERFICIAL RARELY Macochoerus africanus SOUTHERN WARTHOG	Helogale parvula	DWARF MONGOOSE	SECURE	ABUNDANTLY
Cynictis penicillata YELLOW MONGOOSE SECURE ABUNDANTLY Crocuta crocuta SPOTTED HYAENA SUPERFICIAL EXTINCT Parahyaena brunnea BROWN HYAENA INADEQUATELY KNOWN EXTINCT Proteles cristatus AARDWOLF INADEQUATELY KNOWN OCCASIONALLY Proteles cristatus AARDWOLF INADEQUATELY KNOWN ABUNDANTLY Canis mesomelas BLACK-BACKED JACKAL SECURE ABUNDANTLY Lycaon pictus WILD DOG ENDANGERED? & SUPERFICIAL EXTINCT Otocyon megalotis BAT-EARED FOX ENDANGERED? (taxonomy) RARELY Vulpes chama CAPE FOX ENDANGERED? (taxonomy) RARELY Velpes chama CAPE FOX SECURE ABUNDANTLY Mellivora capensis HONEY BADGER SECURE RARELY Mellivora capensis HONEY BADGER SUPERFICIAL RARELY Manis temminckii SAVANNA PANGOLIN SUPERFICIAL RARELY Macochoerus africanus SOUTHERN WARTHOG SECURE ABUNDANTLY Giraffa camelopardalis GIRAFFE <td>Mungos mungo</td> <td>BANDED MONGOOSE</td> <td>SECURE</td> <td>ABUNDANTLY</td>	Mungos mungo	BANDED MONGOOSE	SECURE	ABUNDANTLY
Crocuta crocuta SPOTTED HYAENA SUPERFICIAL INADEQUATELY INADEQUATELY KNOWN EXTINCT Parahyaena brunnea BROWN HYAENA INADEQUATELY KNOWN (ENDANGERED?) & SUPERFICIAL CCCASIONALLY Proteles cristatus AARDWOLF INADEQUATELY KNOWN (ENDANGERED?) & SUPERFICIAL ABUNDANTLY Canis mesomelas BLACK-BACKED JACKAL SECURE ABUNDANTLY Lycaon pictus WILD DOG ENDANGERED & SUPERFICIAL EXTINCT Otocyon megalotis BAT-EARED FOX ENDANGERED ? SUPERFICIAL EXTINCT Vulpes chama CAPE FOX ENDANGERED ? (taxonomy) RARELY Vulpes chama CAPE FOX ENDANGERED ? BAT-EARED FOX RARELY Vulpes chama CAPE FOX ENDANGERED ? BAT-EARED FOX RARELY Valpes chama CAPE FOX ENDANGERED ? BAT-EARED FOX RARELY Valpes chama CAPE FOX ENDANGERED ? BAT-EARED FOX RARELY Valpes chama CAPE FOX ENDANGERED ? BAUDANTLY RARELY Malio capensis HONEY BADGER SECURE ABUNDANTLY Maris temminckii SAVANNA PANGOLIN ENDANGERED &		YELLOW MONGOOSE		ABUNDANTLY
Parahyaena brunnea BROWN HYAENA INADEQUATELY KNOWN (ENDANGERED?) & SUPERFICIAL OCCASIONALLY Proteles cristatus AARDWOLF IINADEQUATELY KNOWN (ENDANGERED?) & SUPERFICIAL ABUNDANTLY Canis mesomelas BLACK-BACKED JACKAL SECURE ABUNDANTLY Lycaon pictus WILD DOG SUPERFICIAL ABUNDANTLY Otocyon megalotis BAT-EARED FOX SUPERFICIAL SP (taxonomy) EXTINCT Vulpes chama CAPE FOX ENDANGERED? (taxonomy) RARELY Velpes chama CAPE FOX ENDANGERED? (taxonomy) RARELY Poecilogale albinucha AFRICAN STRIPED POLECAT SECURE ABUNDANTLY Poecilogale albinucha AFRICAN STRIPED WEASEL AMBIGUOUS(RAR E?) RARELY Phacochoerus africanus SOUTHERN WARTHOG SECURE ABUNDANTLY Phacochoerus africanus SOUTHERN WARTHOG SECURE ABUNDANTLY Antidorcas marsupialis SPRINGBOK SECURE ABUNDANTLY Connochaetes taurinus BLUE WILDEBEEST SECURE ABUNDANTLY Madoqua damarensis DAMARA DIK-DIK INADEQUATELY KNOWN	Crocuta crocuta	SPOTTED HYAENA		EXTINCT
Proteles cristatus AARDWOLF KNOWN (ENDANGERED?) & SUPERFICIAL ABUNDANTLY Canis mesomelas BLACK-BACKED JACKAL SECURE ABUNDANTLY Lycaon pictus WILD DOG ENDANGERED & SUPERFICIAL EXTINCT Otocyon megalotis BAT-EARED FOX ENDANGERED? & SUPERFICIAL-SP (taxonomy) EXTINCT Vulpes chama CAPE FOX ENDANGERED? RARELY Ictoryx striatus STRIPED POLECAT SECURE ABUNDANTLY Mellivora capensis HONEY BADGER SECURE RARELY Poecilogale albinucha AFRICAN STRIPED WEASEL AMBIGUOUS(RAR E?) RARELY Manis temminckii SAVANNA PANGOLIN SUPERFICIAL RARELY Phacochoerus africanus SOUTHERN WARTHOG SECURE ABUNDANTLY Giraffa camelopardalis GIRAFFE SUPERFICIAL EXTINCT Antidorcas marsupialis SPRINGBOK SECURE ? ABUNDANTLY Antidorcas marsupialis SPRINGBOK SECURE ABUNDANTLY Madoqua damarensis DAMAR DIK-DIK INADGEQUATELY KNOWN ABUNDANTLY Madoqua damarensis DAMARA DIK-DIK SUPERFICIAL ABUNDANTLY Madoqua damarensis DAMARA DIK-DIK SECURE ABUNDANTLY Syncerus caffer BUFFALO <	Parahyaena brunnea	BROWN HYAENA	INADEQUATELY KNOWN (ENDANGERED?)	OCCASIONALLY
Lycaon pictus WILD DOG ENDANGERED & SUPERFICIAL EXTINCT Otocyon megalotis BAT-EARED FOX ENDANGERED? & SUPERFICIAL SP (taxonomy) ENDANGERED? & ARELY Vulpes chama CAPE FOX ENDANGERED? RARELY Idonyx striatus STRIPED POLECAT SECURE ABUNDANTLY Mellivora capensis HONEY BADGER SECURE RARELY Poecilogale albinucha AFRICAN STRIPED WEASEL AMBIGUOUS(RAR E?) RARELY Manis temminckii SAVANNA PANGOLIN ENDANGERED & SUPERFICIAL RARELY Phacochoerus africanus SOUTHERN WARTHOG SECURE ABUNDANTLY Giraffa camelopardalis GIRAFFE SUPERFICIAL EXTINCT Alcelaphus buselaphus RED HARTEBEEST SECURE ABUNDANTLY Antidorcas marsupialis SPRINGBOK SECURE ABUNDANTLY Madoqua damarensis DAMARA DIK-DIK INADEQUATELY ABUNDANTLY Madoqua damarensis DAMARA DIK-DIK SUPERFICIAL ABUNDANTLY Madoqua damarensis DAMARA DIK-DIK SUPERFICIAL ABUNDANTLY Raphicerus campestris STEENBOK SECURE ABUNDANTLY	Proteles cristatus	AARDWOLF	KNOWN (ENDANGERED?)	ABUNDANTLY
Lycaon pictusWILD DOGSUPERFICIALEXTINCTOtocyon megalotisBAT-EARED FOXENDANGERED? & RARELYVulpes chamaCAPE FOXENDANGERED?Ictonyx striatusSTRIPED POLECATSECUREAbundantLyMellivora capensisHONEY BADGERPoecilogale albinuchaAFRICAN STRIPED WEASELAMBIGUOUS(RAR E?)Poecilogale albinuchaAFRICAN STRIPED WEASELENDANGERED & SUPERFICIALManis temminckiiSAVANNA PANGOLINSUPERFICIAL SUPERFICIALRARELYPhacochoerus africanusSOUTHERN WARTHOGSECUREABUNDANTLYGiraffa camelopardalisGIRAFFESUPERFICIAL SUPERFICIALEXTINCTAlcelaphus buselaphusRED HARTEBEESTSECUREABUNDANTLYAntidorcas marsupialisSPRINGBOKSECUREABUNDANTLYMadoqua damarensisDAMARA DIK-DIKINADEGUATELY KNOWNABUNDANTLYMadoqua damarensisDAMARA DIK-DIKSECUREABUNDANTLYAphicerus campestrisSTEENBOKSECUREABUNDANTLYSyncerus cafferBUFFALOKNOWN & SUPERFICIALABUNDANTLYSyncerus cafferBUFFALOKNOWN & SUPERFICIALABUNDANTLYTragelaphus oryxELANDKNOWN & SUPERFICIALABUNDANTLYAbundantLyINADEGUATELY KNOWN & SUPERFICIALABUNDANTLY	Canis mesomelas	BLACK-BACKED JACKAL	SECURE	ABUNDANTLY
Otocyon megalotis BAT-EARED FOX SUPERFICIAL-SP (taxonomy) RARELY Vulpes chama CAPE FOX ENDANGERED? RARELY Ictonyx striatus STRIPED POLECAT SECURE ABUNDANTLY Mellivora capensis HONEY BADGER SECURE RARELY Poecilogale albinucha AFRICAN STRIPED WEASEL AMBIGUOUS(RAR E?) RARELY Manis terminckii SAVANNA PANGOLIN ENDANGERED & SUPERFICIAL RARELY Phacochoerus africanus SOUTHERN WARTHOG SECURE ABUNDANTLY Giraffa camelopardalis GIRAFFE ENDANGERED? & SUPERFICIAL EXTINCT Alcelaphus buselaphus RED HARTEBEEST SECURE ABUNDANTLY Antidorcas marsupialis SPRINGBOK SECURE ABUNDANTLY <i>Connochaetes taurinus</i> BLUE WILDEBEEST INADEQUATELY KNOWN (ENDANGERED?) & SUPERFICIAL ABUNDANTLY <i>Madoqua damarensis</i> DAMARA DIK-DIK INADEGUATELY KNOWN RARELY <i>Oryx gazella</i> GEMSBOK SECURE ABUNDANTLY Raphicerus campestris STEENBOK SECURE ABUNDANTLY Syncerus caffer BUFFALO INADEQUATELY KNOWN & SUPERFICIAL ABUNDANTLY Tragelaphus oryx ELAND INADEQUATELY KNOWN & SUPERFICIAL ABUNDANTLY	Lycaon pictus	WILD DOG		EXTINCT
Vulpes chamaCAPE FOXENDANGERED?RARELYIctonyx striatusSTRIPED POLECATSECUREABUNDANTLYMellivora capensisHONEY BADGERSECURERARELYPoecilogale albinuchaAFRICAN STRIPED WEASELAMBIGUOUS(RAR E?)RARELYManis temminckiiSAVANNA PANGOLINENDANGERED & SUPERFICIALRARELYPhacochoerus africanusSOUTHERN WARTHOGSECUREABUNDANTLYGiraffa camelopardalisGIRAFFEENDANGERED? & SUPERFICIALEXTINCTAlcelaphus buselaphusRED HARTEBEESTSECURE ?ABUNDANTLYAntidorcas marsupialisSPRINGBOKSECUREABUNDANTLYHippotragus equinusROANINADEQUATELY KNOWN & SUPERFICIALABUNDANTLYMadoqua damarensisDAMARA DIK-DIKINADEQUATELY KNOWNABUNDANTLYOryx gazellaGEMSBOKSECUREABUNDANTLYSylncerus campestrisSTEENBOKSECUREABUNDANTLYSylncerus cafferBUFFALOINSUFFFICIAL KNOWN & SUPERFICIALABUNDANTLYTragelaphus oryxELANDINADEQUATELY KNOWN & SUPERFICIALABUNDANTLY	Otocyon megalotis	BAT-EARED FOX	SUPERFICIAL- SP	RARELY
Mellivora capensis HONEY BADGER SECURE RARELY Poecilogale albinucha AFRICAN STRIPED WEASEL AMBIGUOUS(RAR E?) RARELY Manis temminckii SAVANNA PANGOLIN ENDANGERED & SUPERFICIAL RARELY Phacochoerus africanus SOUTHERN WARTHOG SECURE ABUNDANTLY Giraffa camelopardalis GIRAFFE ENDANGERED? & SUPERFICIAL EXTINCT Alcelaphus buselaphus RED HARTEBEEST SECURE ? ABUNDANTLY Antidorcas marsupialis SPRINGBOK SECURE ? ABUNDANTLY Connochaetes taurinus BLUE WILDEBEEST INADEGUATELY KNOWN (ENDANGERED?) & SUPERFICIAL ABUNDANTLY Hippotragus equinus ROAN SUPERFICIAL SUPERFICIAL ABUNDANTLY Madoqua damarensis DAMARA DIK-DIK INADEGUATELY KNOWN ABUNDANTLY Madoqua damarensis DAMARA DIK-DIK INADEGUATELY KNOWN ABUNDANTLY Sylvicapra grimmia COMMON DUIKER SECURE ABUNDANTLY Sylvicapra grimmia COMMON DUIKER SECURE ABUNDANTLY Syncerus caffer BUFFALO INADEGUATELY KNOWN & SUPERFICIAL ABUNDANTLY Tragelaphus oryx ELAND INADEGUATELY KNOWN & SUPERFICIAL ABUNDANTLY	Vulpes chama	CAPE FOX		RARELY
Mellivora capensis HONEY BADGER SECURE RARELY Poecilogale albinucha AFRICAN STRIPED WEASEL AMBIGUOUS(RAR E?) RARELY Manis temminckii SAVANNA PANGOLIN ENDANGERED & SUPERFICIAL RARELY Phacochoerus africanus SOUTHERN WARTHOG SECURE ABUNDANTLY Giraffa camelopardalis GIRAFFE ENDANGERED? & SUPERFICIAL EXTINCT Alcelaphus buselaphus RED HARTEBEEST SECURE ? ABUNDANTLY Antidorcas marsupialis SPRINGBOK SECURE ? ABUNDANTLY Connochaetes taurinus BLUE WILDEBEEST INADEGUATELY KNOWN (ENDANGERED?) & SUPERFICIAL ABUNDANTLY Madoqua damarensis DAMARA DIK-DIK INADEGUATELY KNOWN ABUNDANTLY Madoqua damarensis DAMARA DIK-DIK INADEGUATELY KNOWN RARELY Oryx gazella GEMSBOK SECURE ABUNDANTLY Raphicerus campestris STEENBOK SECURE ABUNDANTLY Syncerus caffer BUFFALO INSUFFFICIENTLY KNOWN & SUPERFICIAL ABUNDANTLY Tragelaphus oryx ELAND INADEQUATELY KNOWN & SUPERFICIAL	Ictonvx striatus	STRIPED POLECAT	SECURE	ABUNDANTLY
Poecilogale albinucha AFRICAN STRIPED WEASEL AMBIGUOUS(RAR E?) RARELY Manis temminckii SAVANNA PANGOLIN ENDANGERED & SUPERFICIAL RARELY Phacochoerus africanus SOUTHERN WARTHOG SECURE ABUNDANTLY Giraffa camelopardalis GIRAFFE ENDANGERED? & SUPERFICIAL EXTINCT Alcelaphus buselaphus RED HARTEBEEST SECURE ? ABUNDANTLY Antidorcas marsupialis SPRINGBOK SECURE EXTINCT Connochaetes taurinus BLUE WILDEBEEST INADEQUATELY KNOWN ABUNDANTLY Hippotragus equinus ROAN ENDANGERED & SUPERFICIAL ABUNDANTLY Madoqua damarensis DAMARA DIK-DIK INADEQUATELY KNOWN ABUNDANTLY Qryx gazella GEMSBOK SECURE ABUNDANTLY Syncerus caffer BUFFALO SUPERFICIAL ABUNDANTLY Syncerus caffer BUFFALO INADEQUATELY KNOWN & SUPERFICIAL ABUNDANTLY	Mellivora capensis	HONEY BADGER	SECURE	RARELY
Manis temminckii SAVANNA PANGOLIN ENDANGERED & SUPERFICIAL RARELY Phacochoerus africanus SOUTHERN WARTHOG SECURE ABUNDANTLY Giraffa camelopardalis GIRAFFE ENDANGERED? & SUPERFICIAL EXTINCT Alcelaphus buselaphus RED HARTEBEEST SECURE ABUNDANTLY Antidorcas marsupialis SPRINGBOK SECURE ABUNDANTLY Connochaetes taurinus BLUE WILDEBEEST INADEQUATELY KNOWN (ENDANGERED?) & SUPERFICIAL ABUNDANTLY Hippotragus equinus ROAN SUPERFICIAL SUPERFICIAL ABUNDANTLY Madoqua damarensis DAMARA DIK-DIK INADEQUATELY KNOWN (ENDANGERED & & SUPERFICIAL ABUNDANTLY Madoqua damarensis DAMARA DIK-DIK INADEQUATELY KNOWN RARELY ABUNDANTLY <i>Madoqua damarensis</i> DAMARA DIK-DIK INADEQUATELY KNOWN RARELY ABUNDANTLY Sylvicapra grimmia COMMON DUIKER SECURE ABUNDANTLY Sylvicapra grimmia COMMON DUIKER SECURE ABUNDANTLY Syncerus caffer BUFFALO INSUFFFICIAL ABUNDANTLY Tragelaphus oryx ELAND SUPERFICIAL ABUNDANTLY	,			
Phacochoerus africanus SOUTHERN WARTHOG SECURE ABUNDANTLY Giraffa camelopardalis GIRAFFE ENDANGERED? & SUPERFICIAL EXTINCT Alcelaphus buselaphus RED HARTEBEEST SECURE ? ABUNDANTLY Antidorcas marsupialis SPRINGBOK SECURE ? ABUNDANTLY Connochaetes taurinus BLUE WILDEBEEST INADEQUATELY KNOWN (ENDANGERED?) & SUPERFICIAL ABUNDANTLY Hippotragus equinus ROAN ENDANGERED & SUPERFICIAL ABUNDANTLY Madoqua damarensis DAMARA DIK-DIK INADEQUATELY KNOWN ABUNDANTLY Paphicerus campestris STEENBOK SECURE ABUNDANTLY Syncerus caffer BUFFALO SUPERFICIAL ABUNDANTLY Tragelaphus oryx ELAND INADEQUATELY KNOWN & SUPERFICIAL ABUNDANTLY	Manis temminckii	SAVANNA PANGOLIN	ENDANGERED &	
Girara camelopardailsGIRAFFESUPERFICIALEXTINCTAlcelaphus buselaphusRED HARTEBEESTSECURE ?ABUNDANTLYAntidorcas marsupialisSPRINGBOKSECUREINADEQUATELY KNOWN (ENDANGERED?) & SUPERFICIALABUNDANTLYHippotragus equinusROANENDANGERED & SUPERFICIALABUNDANTLYMadoqua damarensisDAMARA DIK-DIKINADEQUATELY KNOWN (ENDANGERED & SUPERFICIALABUNDANTLYMadoqua damarensisDAMARA DIK-DIKINADEQUATELY KNOWNRARELYOryx gazellaGEMSBOKSECUREABUNDANTLYSylvicapra grimmiaCOMMON DUIKERSECUREABUNDANTLYSyncerus cafferBUFFALOINSUFFFICIAL KNOWN & SUPERFICIALABUNDANTLYTragelaphus oryxELANDINADEQUATELY KNOWN & SUPERFICIALABUNDANTLY	Phacochoerus africanus	SOUTHERN WARTHOG		ABUNDANTLY
Antidorcas marsupialisSPRINGBOKSECUREAntidorcas marsupialisSPRINGBOKINADEQUATELY KNOWN (ENDANGERED?) & SUPERFICIALABUNDANTLYConnochaetes taurinusBLUE WILDEBEESTINADEQUATELY KNOWN (ENDANGERED?) & SUPERFICIALABUNDANTLYHippotragus equinusROANENDANGERED & SUPERFICIALABUNDANTLYMadoqua damarensisDAMARA DIK-DIKINADEQUATELY KNOWNRARELYOryx gazellaGEMSBOKSECUREABUNDANTLYRaphicerus campestrisSTEENBOKSECUREABUNDANTLYSylvicapra grimmiaCOMMON DUIKERSECUREABUNDANTLYSyncerus cafferBUFFALOINSUFFFICIENTLY KNOWN & SUPERFICIALABUNDANTLYTragelaphus oryxELANDINADEQUATELY KNOWN & SUPERFICIALABUNDANTLY	Giraffa camelopardalis	GIRAFFE		EXTINCT
Antidorcas marsupialisSPRINGBOKSECUREConnochaetes taurinusBLUE WILDEBEESTINADEQUATELY KNOWN (ENDANGERED?) & SUPERFICIALABUNDANTLYHippotragus equinusROANENDANGERED & SUPERFICIALABUNDANTLYMadoqua damarensisDAMARA DIK-DIKINADEQUATELY KNOWN RARELYABUNDANTLYOryx gazellaGEMSBOKSECUREABUNDANTLYRaphicerus campestrisSTEENBOKSECUREABUNDANTLYSylvicapra grimmiaCOMMON DUIKERSECUREABUNDANTLYSyncerus cafferBUFFALOINSUFFFICIENTLY KNOWN & SUPERFICIALABUNDANTLYTragelaphus oryxELANDINADEQUATELY KNOWN & SUPERFICIALABUNDANTLY	Alcelaphus buselaphus	RED HARTEBEEST		
Connochaetes taurinusBLUE WILDEBEESTINADEQUATELY KNOWN (ENDANGERED?) & SUPERFICIALABUNDANTLYHippotragus equinusROANENDANGERED & SUPERFICIALABUNDANTLYMadoqua damarensisDAMARA DIK-DIKINADEQUATELY KNOWNRARELYOryx gazellaGEMSBOKSECUREABUNDANTLYRaphicerus campestrisSTEENBOKSECUREABUNDANTLYSylvicapra grimmiaCOMMON DUIKERSECUREABUNDANTLYSyncerus cafferBUFFALOINSUFFFICIENTLY KNOWN & SUPERFICIALABUNDANTLYTragelaphus oryxELANDINADEQUATELY KNOWN & SUPERFICIALABUNDANTLY	· · ·	SPRINGBOK		
Hippotragus equinusROANENDANGERED & SUPERFICIALABUNDANTLYMadoqua damarensisDAMARA DIK-DIKINADEQUATELY KNOWNRARELYOryx gazellaGEMSBOKSECUREABUNDANTLYRaphicerus campestrisSTEENBOKSECUREABUNDANTLYSylvicapra grimmiaCOMMON DUIKERSECUREABUNDANTLYSyncerus cafferBUFFALOINSUFFFICIENTLY KNOWN & SUPERFICIALABUNDANTLYTragelaphus oryxELANDINADEQUATELY KNOWN & SUPERFICIALABUNDANTLY	· · ·		INADEQUATELY KNOWN (ENDANGERED?)	ABUNDANTLY
Madoqua damarensis DAMARA DIK-DIK KNOWN RARELY Oryx gazella GEMSBOK SECURE ABUNDANTLY Raphicerus campestris STEENBOK SECURE ABUNDANTLY Sylvicapra grimmia COMMON DUIKER SECURE ABUNDANTLY Syncerus caffer BUFFALO INSUFFFICIENTLY KNOWN & SUPERFICIAL ABUNDANTLY Tragelaphus oryx ELAND INADEQUATELY KNOWN & SUPERFICIAL ABUNDANTLY	Hippotragus equinus	ROAN	ENDANGERED &	
Oryx gazella GEMSBOK SECURE ABUNDANTLY Raphicerus campestris STEENBOK SECURE ABUNDANTLY Sylvicapra grimmia COMMON DUIKER SECURE ABUNDANTLY Syncerus caffer BUFFALO INSUFFFICIENTLY KNOWN & SUPERFICIAL ABUNDANTLY Tragelaphus oryx ELAND INADEQUATELY KNOWN & SUPERFICIAL ABUNDANTLY	Madoqua damarensis	DAMARA DIK-DIK		RARELY
Sylvicapra grimmia COMMON DUIKER SECURE ABUNDANTLY Syncerus caffer BUFFALO INSUFFFICIENTLY KNOWN & SUPERFICIAL ABUNDANTLY Tragelaphus oryx ELAND INADEQUATELY KNOWN & SUPERFICIAL ABUNDANTLY	Oryx gazella	GEMSBOK		ABUNDANTLY
Syncerus caffer BUFFALO INSUFFFICIENTLY KNOWN & SUPERFICIAL ABUNDANTLY Tragelaphus oryx ELAND INADEQUATELY KNOWN & SUPERFICIAL ABUNDANTLY	Raphicerus campestris	STEENBOK	SECURE	ABUNDANTLY
Syncerus caffer BUFFALO INSUFFFICIENTLY KNOWN & SUPERFICIAL ABUNDANTLY Tragelaphus oryx ELAND INADEQUATELY KNOWN & SUPERFICIAL ABUNDANTLY	Sylvicapra grimmia	COMMON DUIKER	SECURE	ABUNDANTLY
Tragelaphus oryx ELAND KNOWN & SUPERFICIAL ABUNDANTLY		BUFFALO	KNOWN & SUPERFICIAL	
Tragelaphus strepsiceros GREATER KUDU SECURE ABUNDANTLY	Tragelaphus oryx		KNOWN &	ABUNDANTLY
	Tragelaphus strepsiceros	GREATER KUDU	SECURE	ABUNDANTLY

Equus burchelli	PLAINS ZEBRA	INADEQUATELY KNOWN & SUPERFICIAL	EXTINCT
Ceratotherium simum	ratotherium simum WHITE RHINOCEROS		EXTINCT
Diceros bicornis	BLACK RHINOCEROS	ENDANGERED & SUPERFICIAL	EXTINCT
Loxodonta africana	AFRICAN ELEPHANT	ENDANGERED & SUPERFICIAL	EXTINCT
Orycteropus afer	AARDVARK	SECURE ?	ABUNDANTLY
Elephantulus intufi	BUSHVELD SENGI	ENDEMIC AND SECURE	ABUNDANTLY

Reptile species which are likely to occur within the exploration area:

SCIENTIFIC NAME	COMMON NAME	STATUS	OCCURRENCE
Pelomedusa subrufa	HELMETED TERRAPIN	SECURE	ABUNDANTLY
Geochelone pardalis	LEOPARD TORTOISE	ENDANGERED & SUPERFICIAL	ABUNDANTLY
Psammobates oculiferus	KALAHARI TORTOISE	ENDANGERED	ABUNDANTLY
Lygodactylus bradfieldi	NAMIBIAN DWARF GECKO	ENDEMIC & SECURE	ABUNDANTLY
Colopus wahlbergii	KALAHARI GROUND GECKO	SECURE	RARELY
Pachydactylus turneri	TROPICAL BUTTON-SCALE GECKO	SECURE	ABUNDANTLY
Pachydactylus capensis	CAPE GECKO	SECURE	UNCOMMONLY
Pachydactylus punctatus	SPECKLED GECKO	SECURE	ABUNDANTLY
Ptenopus garrulus	COMMON BARKING GECKO	SECURE	ABUNDANTLY
Agama aculeata	COMMON GROUND AGAMA	SECURE	ABUNDANTLY
Chamaeleo dilepis	FLAP-NECK CHAMELEON	SECURE	ABUNDANTLY
Acontias occidentalis	WESTERN LEGLESS SKINK	SECURE	ABUNDANTLY
Lygosoma sundevalli	COMMON WRITHING SKINK	SECURE	ABUNDANTLY
Trachylepis capensis	CAPE SKINK	SECURE	UNCOMMONLY
Trachylepis punctulata	EASTERN VARIEGATED SKINK	SECURE	ABUNDANTLY
Trachylepis wahlbergii	WAHLBERG'S STRIPED SKINK	SECURE	ABUNDANTLY
Trachylepis varia	COMMON VARIABLE SKINK	SECURE	ABUNDANTLY
Heliobolis lugubris	BUSHVELD LIZARD		
Ichnotropis capensis	CAPE ROUGH-SCALED	SECURE	ABUNDANTLY
Ichnotropis squamulosa	COMMON ROUGH-SCALED LIZARD	SECURE	ABUNDANTLY
Nucras holubi	HOLUB'S SANDVELD LIZARD	SECURE	UNCOMMONLY
Nucras intertexta	SPOTTED SANDVELD LIZARD	SECURE	UNCOMMONLY
Pedioplanis lineoocellata	OCELLATED SAND LIZARD	SECURE	ABUNDANTLY
Pedioplanis namaquensis	NAMAQUA SAND LIZARD	SECURE	ABUNDANTLY
Gerrhosaurus auritus	KALAHARI PLATED LIZARD	SECURE	UNCOMMONLY
Gerrhosaurus nigrolineatus	BLACK-LINED PLATED LIZARD	SECURE	ABUNDANTLY
Varanus albigularis	VELD LEGUAAN (MONITOR)	ENDANGERED & SUPERFICIAL	ABUNDANTLY
Dalophia pistillum	BLUNT-TAILED WORM LIZARD	SECURE ?	MARGINALLY
Monopeltis anchietae	ANGOLAN SPADE-SNOUTED WORM LIZARD	SECURE	ABUNDANTLY
Monopeltis infuscata	DUSKY SPADE-SNOUTED WORM LIZARD	SECURE	ABUNDANTLY
Monopeltis leonhardi	KALAHARI SPADE-SNOUTED WORM LIZARD	SECURE	MARGINALLY
Monopeltis mauricei	SLENDER SPADE-SNOUTED WORM LIZARD	SECURE	MARGINALLY
Zygaspis quadrifrons	KALAHARI ROUND-HEADED WORM LIZARD	SECURE	ABUNDANTLY
Leptotyphlops labialis	DAMARA WORM SNAKE	ENDEMIC & SECURE	MARGINALLY
Leptotyphlops scutifrons	PETERS= WORM SNAKE	SECURE	ABUNDANTLY
Rhinotyphlops schlegelii	SCHLEGEL'S BLIND SNAKE	SECURE	ABUNDANTLY
Rhinotyphlops boylei	KALAHARI BLIND SNAKE	SECURE	RARELY

SCOPING REPORT

Python natalensis	SOUTHERN AFRICAN PYTHON	ENDANGERED & SUPERFICIAL	ABUNDANTLY	
Amblyodipsas polylepis	COMMON PURPLE-GLOSSED SNAKE	INADEQUETLY KNOWN; RARE?	RARELY	
Amblyodipsas ventrimaculata	KALAHARI PURPLE-GLOSSED SNAKE	SECURE	MARGINALLY	
Aparallactus capensis	CAPE CENTIPEDE EATER	INADEQUETLY KNOWN ; RARE?	RARELY	
Atractaspis bibronii	SOUTHERN STILLETO SNAKE	SECURE	ABUNDANTLY	
Xenocalamus bicolor	VARIABLE QUILL-SNOUTED SNAKE	SECURE	ABUNDANTLY	
Xenocalamus mechowii	ELONGATED QUILL-SNOUTED SNAKE	SECURE	MARGINALLY	
Crotaphopeltis hotamboeia	WHITE-LIPPED SNAKE	INADEQUETLY KNOWN	RARELY	
Dasypeltis scabra	RHOMBIC EGG EATER	SECURE	ABUNDANTLY	
Dispholidus typus	BOOMSLANG	SECURE	ABUNDANTLY	
Lamprophis fuliginosus	BROWN HOUSE SNAKE	SECURE	ABUNDANTLY	
Lycophidion capense	CAPE WOLF SNAKE	SECURE	ABUNDANTLY	
Mehelya capensis	CAPE FILE SNAKE	SECURE	UNCOMMONLY	
Mehelya nyassae	BLACK FILE SNAKE	INADEQUETLY KNOWN	RARELY	
Mehelya vernayi	ANGOLAN FILE SNAKE	INADEQUETLY KNOWN	UNCOMMONLY	
Philothamnus angolensis	ANGOLAN GREEN SNAKE	SECURE	UNCOMMONLY	
Philothamnus semivariegatus	SPOTTED BUSH SNAKE	SECURE	ABUNDANTLY	
Prosymna angolensis	ANGOLA SHOVEL-SNOUT	SECURE	MARGINALLY	
Prosymna bivittata	TWIN-STRIPED SHOVELSNOUT	SECURE	MARGINALLY	
Psammophis angolensis	DWARF WHIP SNAKE	SECURE	ABUNDANTLY	
Psammophis jallae	JALLA'S SAND SNAKE	INADEQUETLY KNOWN	RARELY	
Psammophis leopardinus	LEOPARD WHIP SNAKE	ENDEMIC & SECURE	UNCOMMONLY	
Psammophis mossambicus	OLIVE WHIP SNAKE	SECURE	ABUNDANTLY	
Psammophis notostictus	KAROO WHIP SNAKE	SECURE	MARGINALLY	
Psammophis subtaeniatus	WESTERN STRIPED-BELLIED SAND SNAKE	SECURE	ABUNDANTLY	
Psammophis trigrammus	WESTERN WHIP SNAKE	ENDEMIC & SECURE	ABUNDANTLY	
Psammophis trinasalis	KALAHARI SAND SNAKE	SECURE	UNCOMMONLY	
Psammophylax tritaeniatus	STRIPED SKAAPSTEKER	SECURE	ABUNDANTLY	
Pseudaspis cana	MOLE SNAKE	SECURE	ABUNDANTLY	
Telescopus semiannulatus	SOUTHERN TIGER SNAKE	SECURE	ABUNDANTLY	
Thelotornis capensis	VINE SNAKE	SECURE	UNCOMMONLY	
Aspidelaps lubricus	CORAL SNAKE	SECURE		
Aspidelaps scutatus	SHIELD-NOSE SNAKE	SECURE	ABUNDANTLY	
Dendroaspis polylepis	BLACK MAMBA	SECURE	ABUNDANTLY	
Elapsoidea semiannulata	ANGOLA GARTER SNAKE	SECURE		
Elapsoidea semiannulata	KALAHARI GARTER SNAKE	SECURE	UNCOMMONLY	
1				
Naja anchietae Naja mossambica	ANGOLAN COBRA MOZAMBIQUE SPITTING	SECURE	ABUNDANTLY	
Naia pigricipata	COBRA ZEBRA SNAKE		RARELY	
Naja nigricincta		ENDEMIC & SECURE	ABUNDANTLY	
Bitis caudalis	HORNED ADDER	SECURE	UNCOMMONLY	
Bitis arietans	PUFF ADDER	SECURE	ABUNDANTLY	

Bird species which are likely to occur within the project area:

SCIENTIFIC NAME	COMMON NAME	STATUS IN NAMIBIA
Accipiter badius	Little Banded Goshawk	Secure
Accipiter ovampensis	Ovambo Sparrowhawk	Secure
Actophilornis africanus	African Jacana	Secure
Agapornis roseicollis	Rosyfaced Lovebird	Secure
Anastomus lamelligerus	Openbilled Stork	Secure
Anthus cinnamomeus	Richard's Pipit	Secure
Apus affinis	Little Swift	Secure
Apus apus	European Swift	Secure

Apus caffer	Whiterumped Swift	Secure
Apus callel Apus melba	Alpine Swift	Secure
Aquila nipalensis	Steppe Eagle	Secure -
Aquila rapax	Tawny Eagle	Endangered
Aquila wahlbergi	Wahlberg's Eagle	Secure
Ardeotis kori	Kori Bustard	Secure
Batis molitor	Chinspot Batis	Secure
Batis pririt	Pririt Batis	Secure
Bubalornis niger	Redbilled Buffalo Weaver	Secure
Burhinus capensis	Spotted Dikkop	Secure
Buteo buteo	Steppe Buzzard	Secure -
Calamonastes fasciolatus	Barred Warbler	Secure
Calendulauda sabota	Sabota Lark	Secure
Camaroptera brevicaudata	Greybacked Camaroptera	Secure
Caprimulgus pectoralis	Fierynecked Nightjar	Secure
Caprimulgus rufigena	Rufouscheeked Nightjar	Secure
Ceryle rudis	Pied Kingfisher	Secure
Chrysococcyx caprius	Diederik Cuckoo	Secure
Chrysococcyx klaas	Klaas's Cuckoo	Secure
Ciconia abdimii	Abdim's Stork	Secure
Cinnyris mariquensis	Marico Sunbird	Secure
Circaetus pectoralis	Blackbreasted Snake Eagle	Secure
Cisticola chiniana	Rattling Cisticola	Secure
Cisticola rufilatus	Tinkling Cisticola	Secure
Clamator glandarius	Great Spotted Cuckoo	Secure
Coracias caudata	Lilacbreasted Roller	Secure
Coracias garrulus	European Roller	Secure -
Coracias naevia	Purple Roller	Secure
Corvinella melanoleuca	Longtailed Shrike	Secure
Corvus capensis	Black Crow	Secure
Corythaixoides concolor	Grey Lourie	Secure
Creatophora cinerea	Wattled Starling	Secure
Crithagra flaviventris	Yellow Canary	Secure
Cuculus clamosus	Black Cuckoo	Secure
Cuculus gularis	African Cuckoo	Secure
Cursorius temminckii	Temminck's Courser	Secure
Cypsiurus parvus Delichon urbicum	Palm Swift	Secure
Dicrurus adsimilis	House Martin Forktailed Drongo	Secure - Secure
Elanus caeruleus	Blackshouldered Kite	Secure
Emberiza flaviventris	Goldenbreasted Bunting	Secure
Emberiza tahapisis	Rock Bunting	Secure
Eremomela icteropygialis	Yellowbellied Eremomela	Secure
Eremopterix verticalis	Greybacked Finchlark	Secure
Erythropygia leucophrys	Whitebrowed Robin	Secure
Erythropygia paena	Kalahari Robin	Secure
Estrilda erythronotos	Blackcheeked Waxbill	Secure
Eupodotis afraoides	Whiteguilled Korhaan	Secure
Eupodotis ruficrista	Redcrested Korhaan	Secure
Eurocephalus anguitimens	Whitecrowned Shrike	Secure
Falco biarmicus	Lanner Falcon	Secure
Falco chicquera	Rednecked Falcon	Secure
Falco subbuteo	Hobby Falcon	Secure -
Falco tinnunculus	Rock Kestrel	Secure
Falco vespertinus	Western Redfooted Kestrel	Secure
Francolinus adspersus	Redbilled Francolin	Secure
Francolinus sephaena	Crested Francolin	Secure
Francolinus swainsonii	Swainson's Francolin	Secure
Gallinago nigripennis	Ethiopian Snipe	Secure
Gyne africanue		Neey Threetened
Gyps africanus	Whitebacked Vulture	Near Threatened
Hieraaetus pennatus Hirundo abyssinica	Booted Eagle Lesser Striped Swallow	Endangered

Hirundo cucullata	Greater Striped Swallow	Secure
Hirundo fuligula	Rock Martin	Secure
Hirundo rustica	European Swallow	Secure -
Hirundo semirufa	Redbreasted Swallow	Secure
Lamprotornis australis	Burchell's Starling	Secure
Lamprotornis nitens	Glossy Starling	Secure
Laniarius atrococcineus	Crimsonbreasted Shrike	Secure
Lanius collaris	Fiscal Shrike	Secure
Lanius collurio	Redbacked Shrike	Secure -
Lanius minor	Lesser Grey Shrike	Secure -
Melaenornis infuscatus	Chat Flycatcher	Secure
Melaenornis mariquensis	Marico Flycatcher	Secure
Melierax canorus	Pale Chanting Goshawk	Secure
Merops apiaster	European Bee-Eater	Secure -
Merops hirundineus	Swallowtailed Bee-Eater	Secure
Micronisus gabar	Gabar Goshawk	Secure
Milvus migrans	Black Kite	Secure -
Milvus parasitus	Yellowbilled Kite	Secure
Mirafra passerina	Monotonous Lark	Secure
Monticola brevipes	Shorttoed Rock Thrush	Secure
Muscicapa striata	Spotted Flycatcher	Secure -
Nectarinia fusca	Dusky Sunbird	Secure
Nectarinia talatala	Whitebellied Sunbird	Secure
Nilaus afer	Brubru	Secure
Numida meleagris	Helmeted Guineafowl	Secure
Oena capensis	Namagua Dove	Secure
Onychognathus nabouroup	Palewinged Starling	Secure
Parisoma subcaeruleum	Titbabbler	Secure
Parus cinerascens	Ashy Tit	Secure
Parus cinerascens Passer diffusus	Southern Grey-headed Sparrow	Secure
Passer motitensis	Great Sparrow	Secure Secure
Plocepasser mahali Ploceus velatus	Whitebrowed Sparrowweaver	Secure
	Masked Weaver	
Polemaetus bellicosus	Martial Eagle	Endangered
Polihierax semitorquatus	Pygmy Falcon Blackchested Prinia	Secure
Prinia flavicans		Secure
Psophocichla litsitsirupa	Groundscraper Thrush	Secure
Pterocles bicinctus	Doublebanded Sandgrouse	Secure
Pterocles namaqua	Namaqua Sandgrouse	Secure
Pycnonotus nigricans	Redeyed Bulbul	Secure
Pytilia melba	Melba Finch Redbilled Quelea	Secure
Quelea quelea	Scimitarbilled Woodhoopoe	Secure
Rhinopomastus cyanomelas		Secure
Rhinoptilus chalcopterus	Bronzewinged Courser	Secure
Scopus umbretta	Hamerkop	Secure
Serinus atrogularis	Blackthroated Canary	Secure
Smutsornis africanus	Doublebanded Courser	Secure
Sporopipes squamifrons	Scalyfeathered Finch	Secure
Streptopelia capicola	Cape Turtle Dove	Secure
Streptopelia senegalensis	Laughing Dove	Secure
Struthio camelus	Ostrich	Secure
Sylvietta rufescens	Longbilled Crombec	Secure
Tchagra australis	Threestreaked Tchagra	Secure
Terathopius ecaudatus	Bateleur	Endangered
Thripias namaquus	Bearded Woodpecker	Secure
Tockus erythrorhynchus	Redbilled Hornbill	Secure
Tockus leucomelas	Southern Yellowbilled Hornbill	Secure
Tockus nasutus	Grey Hornbill	Secure
Taxaa tuaabaliatua	Lappetfaced Vulture	Vulnerable
Torgos tracheliotus		
Tricholaema leucomelas	Pied Barbet	Secure
		Secure Secure Secure

Upupa epops	Ноорое	Secure	
Uraeginthus angolensis	Blue Waxbill	Secure	
Uraeginthus granatinus	Violeteared Waxbill	Secure	
Urocolius indicus	Redfaced Mousebird	Secure	
Vanellus armatus	Blacksmith Plover	Secure	
Vanellus coronatus Crowned Plover		Secure	
Vanellus senegallus	Wattled Plover	Secure	
Vidua regia	Shafttailed Whydah	Secure	
Zosterops senegalensis	Yellow White-Eye	Secure	

List of Registered Interested and Affected Parties and a summary of issues raised

Image: Section of the section of th	First Name	Last Name	Farm/Organisation	Email	Telephone	Comments	Responses
neighbouring farms and friends farms are affected.the mineral act of 2012. The project ow2. The idea that somebody can just decide they wantto go and do exploration on other peoples farmsto go and do exploration on other peoples farmsbeing concluded with the farm.without they knowledge or consent is just plain2. The jurpose of the advert is to notifyunfair and the fact that we had to see it in theinterested and affected parties (especianewspaper.owners) to engage on the process. As co3. Mining activities on a farm destroys theis challenging to get contact details of theagricultural land, disrupts the farmes incomeThe evaluation office at the Ministry ofbecause of grazing that will be destroyed and alsocontact details but only postal addressetheft of animals of all the movement on the farm.a slower process.A. Government should actually help farmers toa slower process.and it will in any case just benefit some people.3. We fully understand the negative impraand it will in any case just benefit some people.stake place, it has to be done with theKouldge and consent.4. We fully agree that government shoul	Denvor	Mouton	Awasab	denvoanne@gmail.com			
Andrew Bezuidenhout bezuidenhout.andrew@gmail.com	Δndrew	Bezuidenbout				neighbouring farms and friends farms are affected. 2. The idea that somebody can just decide they want to go and do exploration on other peoples farms without they knowledge or consent is just plain unfair and the fact that we had to see it in the newspaper. 3. Mining activities on a farm destroys the agricultural land, disrupts the farmers income because of grazing that will be destroyed and also theft of animals of all the movement on the farm. 4. Government should actually help farmers to produce food so that we don't have to depend on South Africa for food imports. We can't eat minerals	 The purpose of the advert is to notify and invite interested and affected parties (especially land owners) to engage on the process. As consultants, it is challenging to get contact details of every farmer. The evaluation office at the Ministry of Lands has contact details but only postal addresses. We do send out letters by registered mail as well but that is a slower process. We fully understand the negative impacts which are associated with exploration process. At this stage, no mining will take place at all at the licences granted are only exploration licences. If any mining does take place, it has to be done with the farmer's knowledge and consent. We fully agree that government should promote food security and encourage farmers to increase
Jaco Booysen Stryfontein jaco.booysen@hotmail.com 0811498117		-	Charles and a second second		0011400117	-	

					 Polution of the habitat above as well as underground. Contamination of groundwatre (water boreholes) Destruction of nature with all equipent used to start the project and chemicals used in the project and management of these. Damage caused by companys involved: who is liable and how is compensated. 	 Mitigation measures for pollution will be included in the management plan and distributed to IAP's for commenting. The Ministry of Environment and Tourism will not grant an environmental clearance certificate until they are satisfied that the negative impacts can be properly mitigated. The licences are exploration licences and not mining licences. No chemicals will be used during the exploration process and hence no ground water contamination or acid mine drainage in envisaged. The licence holder is responsible for rehabilitating the environment.
Ulli Alexander	Brauer Cloete	Lekkerwater 142 Einop	ubrauer@iway.na alexdcloete@gmail.com	0811290649 0813590944		
					 I need to understand how the process unfolded without our knowledge as well as how Arcadia Minerals fit in with Brines Mining Exploration Namibia (PTY) Ltd 2. If an agreement is reach to enter our farm what is the frequency and how will it be managed to ensure no direct interference with our animals, etc? What would the initial activities be – samples taken, etc. By which means – drilling, digging, etc? If holes are made who will be responsible for closing it? The holder must note that holes made, loss of animal life, damages or changes to other surfaced structures or landscaping will come at a cost for the license holder to be determined. 	 Yes we can have a meeting on zoom or MS Teams if that is more convenient for you. The project can not take place without a farm access agreement concluded between the farmer and licence holder. Normally, there will be reasonable provisions for ensuring minimal environmental damages. They may also be provision for reasonable monthly compensation for using water or for the inconveniences caused. The initial activities will be a flight geophysical survey, geological mapping and sample collection. If the initial stages produce good results, then they may be drilling. Non of these activities will take place without the concerned farmers knowledge. The licence holder is responsible for rehabilitating drill holes. Yes that will be negotiated in the farm access agreement. Usually, animals may not be captured or killed and no plants may be destroyed, except in the course of trying to access a site.
Raymond	Cloete	Niemandsdal	rcloete@mtc.com.na	0818882770		

					The NAU represents in excess of 3,000 individuals from within the agricultural sector and was not included in prior consultation or notification as the deadline indicated in your advertisement, reflects as 20 July 2021. We are in the process of informing our members about potential prospecting and Impala Environmental's invitation to register and comment as an affected party. We herewith wish to request that the NAU be included in any future communication from Impala Environmental concerning possible impact on our members. We herewith would like to establish contact with Impala Environmental and look forward to your urgent response. Kindly please forward any plans you have, actions implemented and/or activities scheduled that our members need to be aware of.	Thank you for your email. We fully appreciate your concerns. The public participation process is still angoing and the deadline has been extended. We will send you information and keep you updated.
Tanja	Dahl	Namibia Agricultural	nau@nau.com.na	061237838	our members need to be aware of.	
Adolf	De Koe		adolf.koe@gmail.com			
Q	Diergaardt	Jacobsdal		081148033		
м	Diergardt	Gous/Petrus Dall	diergaardtwienefred@gmail.com		As owner of farm Gous, I reject the explroation as planned. (rejection letter)	We confirm receiving your email and do acknowledge it's contents.

Ivo NP	Dos Santos Du Plessis	Namwater	dossantos@wkh-law.com Plessisn@namwater.com.na	061 275 550	Ondili operates tourism accomodation facilities, operations and activities on the affected farms (Bitterwasser, Chulon, Narib Oos and Perdevlei). The exploration activity is built up around the conservation of the wildlife and environmentally friendly operations. Exploration activities is of concern to ondili. Please send us all further correspondence.	Your email, the letter and it's contents are acknowledged.
Elrico-Jo	Dieu	Duiwelsdraai	dienelricojo@gmail.com	0816532854	 I would like to request an extension on the above matter, to consult with stakeholders and get legal representation. Due to covid-19 regulations, all board members are unable to be present for the meeting. What about grounwater contamination How to object the matter? Remuneration for damages? How will game on my farm be affected? 	 An extension on the above matter would inconvenience other farmers who have confirmed their attendance (meeting was rescheduled). You can still engage us directly up until end of August and you will also be given an opportunity to comment on the draft scoping report. It is your right to seek legal representation and we fully respect that. Mitigation measures for pollution will be included in the management plan and distributed to IAP's for commenting. The Ministry of Environment and Tourism will not grant an environmental clearance certificate until they are satisfied that the negative impacts can be properly mitigated. You can object in writing by giving us written comments to include in the scoping report or you could send an object letter directly to the Environmental Commissioner. The licences are exploration licences and not mining licences. No chemicals will be used during the exploration process and hence no ground water contamination or acid mine drainage is envisaged. The only potential source of contamination is the drill rod grease. Non-toxic, biodegradable, alternatives to conventional greases are readily available. The licence holder is responsible for rehabilitating the environment. Please note that the licence holder will not enter your farm without first concluding a

Deon	Du Toit		deomar@iway.na	0811417939	50 persons are required to ensure compliance and lower risk of possible transmissions during sessions. You are requested to publish a new date for a public meeting.	A new meeting date will be communicated to Interested and affected parties after the current regulations end.
Billy	Dunn		billytomdunn@gmail.com	0817390176		
Gerhard	Enssle		genssle@gmail.com	0812416934		
Gerhard	Freyer	Swartwater	freverg@telecom.na	0851222597	I am concerned about the envisaged mining activities and how it will influence my farming activities, hence I hereby register my objection.	
Roderick	Gertze	Benoud	rgertze@gmail.com	0810439018		
Eldo	Hammerslacht	San Acacia/Heide	eldojacky@gmail.com	0812088548	and Heide for the simple reason that I believe that any rights on private procerty belongs to the owner.I object it in the strongest terms and want to make it clear that we will not allow any exploration activities on our farm. We are tired of these corrupt practises where others want to prey on our ancestoral land.I object any mining activities in our very peaceful	Your objections and concerns as a farmer are fully acknowledged.
				0813698770	idi findinga.	
Henry Jan	Husselmann Jurgens	Imperani Noord	hjhusselmann@gmail.com jdj@afol.com.na	0613098770	farm not covered	
Jolanda	Kamburona	Namwater		081 144 1528		2 <u></u>
		Namwater	KamburonaJ@namwater.com.na	081 144 1528		
Henry	lewin		boetalewin@gmail.com	-		

	1				I conclude that you are planning a public meeting in	Thank you for your questions posed.
					Rehoboth for the 29th of July 2021. I want to focus	mank you for your questions posed.
					your attention on the fact that the envisaged date is	1. Yes we do confirm that we are having meetings on
						the above subject matter on the 29th of July 2021.
					proclaimed by the President of Namibia.(15th to	We are aware of the current lockdown regulations.
					29th July 2021) Is this date an oversight by your	The public meeting date was planned before the
					consultant agency or could it be interpreted as an	current lockdown regulations came into effect on the
					calculated risk to keep the numbers of interested and	
					affected parties on purpose as low as possible ?	2. There is no oversight, suspicion or calculated risk
					What is the urgency in this matter, right from the	from our end as you suggest.
					beginning you are making the interested and affected	3. Affected parties from the Khomas Region (e.g
					parties very alert and suspisious. All affected parties	Windhoek) are allowed to attend as the current as
					situated in the Khomas Region will not be permitted	one does not need a permit to travel from Windhoek
					to attend the scheduled meeting.	to Rehoboth or Okahandja. Meeting was
						rescheduled to 10th August 2021
Rainer	Ling	Cowdray	cowdray@iway.na			
AB	Loftie-Eaton		loftie@element.com.na	081129 4357		
Mari	Loftie-Eaton		mari@pwv.com.na	0812940492		
					Will the meeting be virtual considering the COVID	
					risks and the GRN regulations? If so, pls let me know	
					who I can contact to make arrangement to attend	
					virtually. If not, pls share the reasons why not, and	
					who I should contact to object to the decision not to	
					conduct a virtual session.	
					I will only be able to give you input on the proposed	
					activities - whether exploration or mining - after that information session.	
2000000					information session.	
Ramon	Maasdorp	duineveld	ramon.maasdorp@gmail.com	0812775368	Million and the second second second	
					I would like to attend the meating on the 29 /07/2021 but my corncern is that we are still in	Thank you for raising your concern. It would be
						challenging to postpone the meeting as many farmers have already confirmed their attendance and
						they would be inconvenienced by the postponement.
					the meeting. Should you not concider to postpone	Meeting was rescheduled to 10th August 2021
Paul	Majiedt	LINDENHOF	pmajiedt@mweb.com.na		the meeting to a more realistic date.	weeting was rescreduled to 10th August 2021
Karl	Persendt	Croxley	Karl.Persendt@windhoekcc.org.na			
				0015740062		
Kobus	Resandt	Croxley	resandtjulene@gmail.com	0815740963		

Hellene	Schnabel	Friesenland/Lekkerw	hellene@aquadrilling.com.na	081127 5131		
Ordulf	Schnabel	and the second se	schnabel@mweb.com.na	0811288061		
oradii	Joernidoer	Thesemond / Lenner	Sennosere minesteormina	0011200001	Representing the landowners in the Uhlenhorst	
Reinhold	Schreiber	Uhlenhorst Farmer's	tivoli@iway.na	0811272690	vicinity.	
Corné	Smith	the second se	manager@teufelskrallenlodge.com	081 325 3023		
					would like to extract species distribution lists for all	Thank you for your input. I have attached the
					these EPLs to see whether there are protected,	shapefiles and kml files of the EPLs. I hope these will
						be useful.
					possible to send me the kmz files for these EPLs? The	
					coordinates in the BID is not very sufficient for the	
					task. Your assistance would be highly appreciated.	
					Thank you.	
Vanessa	Stein	MEFT	Vanessa.Stein@meft.gov.na			
					I want to focus on the above date as you are aware	Thank you for your questions posed.
					that many farm owners and beneficiaries are not full	
					time farmers and your company and those who	1. There is no oversight, suspicion or calculated risk
						from our end as you suggest. The meeting is basically
						an information sharing meeting. You can still object
					meeting as they will not be allowed due to lockdown	in writing even if you are unable to attend the
					and movement restrictions.	meeting. Your comments will still be included in the
						draft scoping report.
					We therefore request the team to either postpone	2. Affected parties from the Khomas Region (e.g
						Windhoek) are allowed to attend as the current as
					it will be regarded as a deliberate attempt by your	one does not need a permit to travel from Windhoek
						to Rehoboth or Okahandja.
					objecting to the impact of your activities on our	3. It is quite challenging to accommodate every
					farms.What is the urgency of the matter, right from	affected party's schedule so we try and allocate a
						meeting at a location where most of the affected
						parties are able to access. Please suggest what might
					guarantee you will not be able to attend this meeting	
					and we will write a letter to the Minister of Mines	4. We unfortunately can not postpone the meeting
					and Energy to reserve our rights in terms of the Act.	as many people have confirmed their attendance.
						They will be inconvenienced by any cancellations. It
						also hard to predict when the current regulations wil
						be lifted, if ever. Meeting was rescheduled to 10th
Edmund	Stramiss		edmund.stramiss@gmail.com	0812965663		August 2021
Francois	Strauss		fstrauss2017@gmail.com			
JM	Strauss	Vlakplaas	kalkrandconstruction@gmail.com			
Annaly	Strauss		straussam10@gmail.com	0813608555		
Christoffel	Swartz	Gous	swartzs@metjeziegler.com	061371 000		

Wallace	Theron	Neseser	wttheron87@gmail.com			
Jacobus	Theunissen	Eatonville/Eloff	danie.theunissen1@gmail.com	0814676944		
IF	Van der Merw		pokweni@iway.na	0812722594		
Hugo	Van Niekerk		hoecon@afol.com.na	0812944676		
Katrien	Van Rooi	Petrusdal	<u>kmvrooi@iway.na</u>		 Please move public meeting of the 29th of July to a later date because of covid-19 and to accomodate more interested people. When organizing the public meeting, all interested parties to be present including representatives of Brines Mining Exploration Namibia (Pty) Ltd. 	Meeting is rescheduled to 10th August 2021.
Bertie	Van Wyk		<u>bertievanwyk@ymail.com</u>		 I sent an sms to enquire when the environmental informational meeting is taking place and where. Secondly our main concern is why EPL's were issued without conscent from the farm owners. Lastly as a professional practice these forms of communications were always shared via post and advertised more than once in the media. We as farm owners need more information and are outraged by this exclusion. We regard any form of mining as threat to our livelihoods, farming practices and a danger to food security in this country. 	 Unfortunately the approval process of the EPL is beyond our scope of work as that is done in accordance with the Mineral Act of 1992. The notices have been advertised more than once in several media. Let me know if there is any more information you may need. We fully understand your concerns as farmers. The approved licences are not mining licences but exploration licences.
Christo	Van Wyk		chricvwyk@yahoo.com			
Andries	-	Hourmoed	andries@whkla.com			
Bennie			bennie@evolvedhr.com.na			
Cornelle			cornellehayes@yahoo.com			

Minutes of Group Focus Meeting with Namwater

Date: 15 September 2021

Venue: Virtual Meeting on Microsoft Teams

Attendees

Refer to attached attendance register.

Participant	Organisation	Email
Mr. P Le Roux	Bitterwasser Mining	philip@lexrox.co.za
	Exploration Namibia	
	(Pty) Ltd	
Mr. N Du Plessis	Namwater	PlessisN@namwater.com.na
Mr. F Aupokolo	Namwater	AupokoloF@namwater.com.na
Ms. J Kamburona	Namwater	KamburonaJ@namwater.com.na
Mr. H Mukendwa	Namwater	MukendwaH@namwater.com.na
Mr. L Pius	Bitterwasser Mining	lisias@lexrox.co.za
	Exploration Namibia	
	(Pty) Ltd	
Mr. Amupolo	Impala Consulting	info@impalac.com

Presentation

- 1.1 Mr. Philip introduced the project to the participants and gave a presentation about the regional geological context of the project.
- 1.2 Mr. Philip explained that a study on the pans was done 10 years ago and explained that the exploration licences were obtained 2 years ago.
- 1.3 Mr. Philip explained that a Japanese company carried out research in the stampriet area 10 years ago. It was also pointed out that the water in the area is highly saline and can be sampled for lithium.
- 1.4 Mr. Philip explained that fresh water can be produced as a by product from pumping if any lithium is produced. He further explained that project is still early stage and Namwater will be given regular updates throughout the lifecycle of

the project.

2. Discussions

Participant	Comments/questions
Mr Du Plessis	Many boreholes were drilled in the area and all this information will be with water affairs.
Mr. Mukendwa:	Will the brines be on paleochannel or grabens?
Mr Philip:	It will be interlayer lava and graben systems. Lithium carbonate is not soluble while lithium chloride is soluble.
Mr. Mukendwa:	Is the interest for Normal surface? Any information required will have to be requested officially.
Mr Philip:	Thank you, we will be engaging Namwater on a regular basis.
Mr Du Plessis:	In terms of freshwater, how much volume is involved?
Mr Philip:	Boreholes sits at low depths, greater than 200 metres. If lithium is found, large volumes will be pumped but fresh water will be the by product. In South America, they use the evaporation method while we intend to employ reverse osmosis methods whereby water will be pumped back into the aquifer.
Mr Du Plessis:	Please keep Namwater informed and on the EIA process.

CALL FOR PUBLIC PARTICIPATION ENVIRONMENTAL IMPACT ASSESSMENTS

This notice serves to inform all interested and affected parties that applications for the environmental clearance certificate will be launched with the Environmental Commissioner in terms of the Environmental with the Environmental Commissioner in terms of the Environmental Management Act (No.7 of 2007) and the Environmental Regulations (GN 30 of 2012). The projects will comprise of conventional mineral exploration activities. The proponent of these projects is Brines Mining Exploration Namibia (Pty) Ltd. MINERAL EXPLORATION ACTIVITIES ON EPL 7614

Location: The licence is 12,578 Ha and is located 100 km southeast of Rehoboth. It covers farms Bitterwasser, Jena, Mbela, Neseier, Pietersrus, Reussenland, and Uhlenhorst.

MINERAL EXPLORATION ACTIVITIES ON EPL 8101 mintErAL EXPLORATION ACTIVITIES ON EPL 8101 Location: The license is 87,902 Ha and is located 30 km south of Rehoboth. It covers farms Acasia, Alwynkoppies, Avro, Awasab, Benoud, Blokwater, Bo-Plaas, Cowdray, Duiwelsdraal, Eatonville, Einop, Eloff, Erreicht, Heide Wes, Hou Moed, Kar'ls Rus, Kaukerus, Kojeka, Kunineib, Lekkerwater, Lindenhof, Lovedale, Mbela, Munyu, Vreises, Niemandsdal, Nootigedacht, Oagoub, Pokweni, Rotsvas, Saffier, Sover, Strife, Stryfontein, Sukses, Uhlenhorst, And Wildernis.

MINERAL EXPLORATION ACTIVITIES ON EPL 8102 Location: The license is 95,561 H a and is located 42 km southeast of Rehoboth. It covers farms Alwynkoppies, Battle, Benoud, Bo-Plaas, Einop, Ella, Gous, Groenveld, Imperani, Itaga, Kubugas, Kunineib, Kurunap, Lekkerwater, Lindenhof, Madube, Madube, Munyu, Petrusdal, Pokweni, Ponjola, Rotsvas, Selderus, Sover, Stryfontein, Sukses, Tsumis, and Wildernis.

MINERAL EXPLORATION ACTIVITIES ON EPL 8103 minterAL EAPLORATION ACTIVITIES ON EPL 8103 Location: The license is 92,744 Ha and is located 64 km southeast of Rehoboth. covers farms Battle, Bos, Bossiekolk, Constantia, Croxley, Duineveld, Eden, Ella, Goudini, Groenveld, Groenvlak, Gurus, Harrisville, Hournoed, Imperani Noord, Itaga, Kalahariplaas, Kameeldoornmond, Kentani, Kurunap, Langverwag, Miershoopvlake, Morea, Neseier, Oas, Panama, Ponjola, Runners Rest, Selderus, Swartwater, Tranedal, Utikoms, Vlakplaas, and Willie's Rest.

MINERAL EXPLORATION ACTIVITIES ON EPL 8104

MINERAL EAPLORATION ACTIVITIES ON EPL 3104 Location: The license is 92,744 Ha and is located 64 km southeast of Rehoboth. It covers farms Arbeidsgenot, Argentina, Bagatelle, Brahman, Chulon, Constantia, Driedoring, Driehoek, Duinpunt / Narib, Geluksvlei, Gurus, Harrisville, Heldersig, Holmdene, Holzer, Kalkpunt, Meerkat, Modderskoen, Narib Oos, Narris, Onze Rust, Perdevlei, Salzbrunn Siding, Twilight, Urrub, and Woodland.

All interested and affected parties are hereby invited to register and submit their comments regarding the proposed project on or before 20/07/2021. Contact details for registration and further information:

Mr. S. Andjamba Email: eia@impalac.com, Tel: 0856630598



IMPALA

CALL FOR PUBLIC PARTICIPATION ENVIRONMENTAL IMPACT ASSESSMENT FOR MINERAL EXPLORATION ON EPL 6940 & 7295

This notice serves to inform all interested and affected parties that an This holds set to more an interessed and all code parties with a parties and all code parties and an application for the environmental clearance certificate will be launched with the Environmental Commissioner in terms of the Environmental Management Act (No.7 of 2007) and the Environmental Regulations (GN 30 of 2012). The project will comprise of conventional mineral exploration activities on the granted licenses.

Location: The mineral licenses are located 30 km south of Warmbad and covers farms Fairview/Vaaldoo, Nautsis, Roolberg, Velkoorsdrift, Keimasmund, Keimas, Keimas, Pelgrimsrust II, Oranjevalle, Kambreek, Pionier, Hartbeesmund, Umeis, Valencia, Arus, Vrede, Eendoorn and

Proponent: Orange River Pegmatite (Pty) Ltd

All interested and affected parties are hereby invited to register and submit their comments regarding the proposed project on or before 21/07/2021. Details of public meeting will be communicated to registered parties. Contact details for registration and further

-Mr. S. Andjamba. Email: eia@impalac.com, Tel: 0856630598 TENVI

HGeo-Enviro

PUBLIC NOTICE: EIA FOR THE PRPOSED MINING ACTIVITIES ON MINING CLAIM NO: 68907.68908. 68909, AND 68910, OTJIMBINGWE, ERONGO REGION.

In accordance with the Environmental Management Act no. 7 of 2007 and its 2012 EIA regulations, the proposed mining activities on mining claims no 69059-69060 require an Environmental Clearance Certificate before commencement.

The proponent, Stone Evolution and Equipment Hire is proposing to conduct quarry activities for Dimension Stones (Marble), Otjimbingwe Area, Erongo region. Consultant: HJGeoEnviro Consulting & Trading Cc.

Members of the public are invited to register as I&AP's for comments/inputs in order to receive further information on the EIA process on and before the 30th of June 2021 at higeoenviro@gmail.com

For more information please contact: Mr Joseph Kawina Mobile: +264 813597277



PUBLIC INVITATION

ENVIRONMENTAL IMPACT ASSESSMENT FOR THE PROPOSED CONSTRUCTION OF NORTHCOTE SECONDARY SCHOOL AT OMHEMBA VILLAGE IN OMUSATI REGION

Notice is hereby given to all Interested and Affected Parties (I & APs) that an application will be made to the Environmental Commissioner in terms of Environmental Management Act No. 7 of 2007 and its regulations (GN 30 of 6 February 2012) for the following intended activities.

Project Name: CONSTRUCTION OF NORTHCOTE SSS AT OMHEMBA VILLAGE. OMUSATI REGION

OMHEMBA VILLAGE, OMUSATI REGION Project Location:

Project Description: The Construction of education infrastructure on a 4.27 Ha - Land

All Interested and Affected Parties (1 & Aps) are encouraged to register and provide comments and opinions to bscongwediva@gmail.com. No public meeting will be held due to the current Public Health Regulations for Covid-19. If you want to register as I & Aps and receive the Background Information Document, please contact our office:

Contact No: 0811622154 Email: bsc

BSC OFFICE AT ERF, 5059 OMATANDO STR, ONGWEDIVA

DEADLINE FOR COMMENTS IS 27 JULY 2021

KEEP SAFE, WEAR YOUR MASK & FOLLOW HEALTH REGULATIONS

NOTICE FOR ENVIRONMENTAL IMPACT ASSESSMENT

CC (HEEC) hereby gives notice to all potentially interested and Affected Parties (BAPs) that an app n terms of the Environmental Management Act (No 7 of 2007) and Environmental impact Assessment R made to the Environmental Commis 30 of 6 February 2012) for the follow

PROJECT NAME

Environmental Impact Assessment (EIA) for the establish 70333, Karibib, Erongo Region. ment and mining of semi-precious stones and dim ROJECTS LOCATION

mi: 70331, 70332 & 70333 are located approximately 4 Km South of Karibib. in Erongo Rec Thus out ROJECT DESCRIPTION

PROJECT INVOLVEMENT

Proponent: Ms. Lydia Ningiree Kauar

REGISTRATION OF ISAPs AND SUBMISSION OF COMMENTS: In line with Nanziais Environmentel Manager 30 of 5 February 2012), all SAPs are hereby invited to register and submit their comments, concerns or quistions before Monday 09 August 2020.



NOTICE OF REGISTRATION AS A WELFARE ORGANIZATION

Namibia Mitigation Community Awareness Program (NM CAP), applied for registration as a welfare organization in terms of section 19 of the National Welfare Act. 1965 (Act 79 of 1965), as amended.

1.1 The objective of the organization: To promote health and Awareness Programmes in the communities, through community outreach programmes: HIV/AIDS, TB, Malaria, and other health issues, Community and School Educational program, Information dissemination, Community Support Group and other Health promotion programmes.

Any person or persons desiring to raise objections against the registration of the organization must submit such representations to the permanent secretary of the Ministry of Health and Social Services, Private Bag 13198, Windhoek within twenty-one days as from the date of this Advertisement.

The Chairperson PO Box 41403 Head office, Hakahana, Omulunga Street, Behind Hakahana Clinic

Inquiries: Mr. Mukava at 0815946662 or mukavab@gmail.com, Facebook Page NM CAP.



Tottenham could make a move to sign Roma midfielder Lorenzo Pellegrini, 25, but will have to meet his £26m release clause to get the Italy international. (Athletic -)

Arsenal are interested in signing Chelsea's 23-year-old England striker Tammy Abraham, who the Blues have also made available to Tottenham and Inter Milan. Chelsea are tracking Spurs' England striker Harry Kane, 27. and Inter's Belgium forward Romelu Lukaku, 28. (Telegraph)

Real Madrid manager Carlo Ancelotti wants club bosses to sign Egypt forward Mohamed Salah, 29, from Liverpool if a deal for Paris St-Germain's France striker Kylian Mbappe, 22, cannot be struck this summer. (Fichajes - in Spanish)

Tottenham want 28-year-old England striker Danny Ings but face difficulties as Southampton are reluctant to do business with the north London club. (Standard)

Spanish champions Atletico Madrid have been linked with Manchester United's 28-year-old England midfielder Jesse Lingard, who is also wanted by West Ham where he impressed on loan last season. (90min)

Fiorentina are looking to fend off interest in Dusan Vlahovic from Liverpool and Tottenham by tying the 21-year-old Serbia striker down to a new contract. (Calciomercato - in Italian)

Real Madrid have accepted that 28-year-old France defender Raphael Varane will not sign a new deal and are waiting for an offer from Manchester United. (Goal)

Alternatively, United's deal for Varane is all but done, with Atletico Madrid's 30-year-old England defender Kieran Trippier also on the brink of a move to the Red Devils. (Sun)

Arsenal are set to rival Tottenham in the race to sign France midfielder Houssem Aouar, 23, from Lyon. (Le10Sport - in French)

Juventus will press ahead with their attempts to sign 24-year-old Brazil striker Gabriel Jesus from Manchester City.(Sun)

Everton are willing to listen to offers for six first-team players including Colombian playmaker James Rodriguez, 30, to help raise funds for new manager Rafael Benitez to rebuild the squad. (Telegraph)

Tottenham have made breakthrough in talks with Bologna over a deal for 22-year-old Japan defender Takehiro Tomiyasu and the move is expected to be completed this month. (Football Insider)

Premier League newcomers Brentford are preparing to table a club-record £13.5m offer for Celtic's Norway defender Kristoffer Ajer, 23. (Sun)

Chelsea defender Emerson Palmieri, 26, is wanted by Italian champions Inter Milan and Jose Mourinho's Roma, with Napoli making the Euro 2020-winning Italy international their preferred choice as they also consider a move for Uruguayan Mathias Olivera, 23, from Getafe. (Calciomercato)

Signing Arsenal's Joe Willock, 21, on a permanent basis remains Newcastle United's top priority this summer after the England Under-21s midfielder spent time on loan at St James' Park last season, (Chronicle)

AC Milan have rejected a £34m bid from Paris St-Germain for 23-year-old French midfielder Theo Hernandez. (Tuttosport - in Italian)

CALL FOR PUBLIC PARTICIPATION ENVIRONMENTAL IMPACT ASSESSMENTS

This notice serves to inform all interested and affected parties that applications for the environmental clearance certificate will be launched with the Environmental Commissioner in terms of the Environmental with the Environmental Commissioner in terms of the Environmental Management Act (No.7 of 2007) and the Environmental Regulations (GN 30 of 2012). The projects will comprise of conventional mineral exploration activities. The proponent of these projects is Brines Mining Exploration Namibia (Pty) Ltd. MINERAL EXPLORATION ACTIVITIES ON EPL 7614

Location: The licence is 12,578 Ha and is located 100 km southeast of Rehoboth. It covers farms Bitterwasser, Jena, Mbela, Neseier, Pietersrus, Reussenland, and Uhlenhorst.

MINERAL EXPLORATION ACTIVITIES ON EPL 8101 mintErAL EXPLORATION ACTIVITIES ON EPL 8101 Location: The license is 87,902 Ha and is located 30 km south of Rehoboth. It covers farms Acasia, Alwynkoppies, Avro, Awasab, Benoud, Blokwater, Bo-Plaas, Cowdray, Duiwelsdraal, Eatonville, Einop, Eloff, Erreicht, Heide Wes, Hou Moed, Kar'ls Rus, Kaukerus, Kojeka, Kunineib, Lekkerwater, Lindenhof, Lovedale, Mbela, Munyu, Vreises, Niemandsdal, Nootigedacht, Oagoub, Pokweni, Rotsvas, Saffier, Sover, Strife, Stryfontein, Sukses, Uhlenhorst, And Wildernis.

MINERAL EXPLORATION ACTIVITIES ON EPL 8102 Location: The license is 95,561 H a and is located 42 km southeast of Rehoboth. It covers farms Alwynkoppies, Battle, Benoud, Bo-Plaas, Einop, Ella, Gous, Groenveld, Imperani, Itaga, Kubugas, Kunineib, Kurunap, Lekkerwater, Lindenhof, Madube, Madube, Munyu, Petrusdal, Pokweni, Ponjola, Rotsvas, Selderus, Sover, Stryfontein, Sukses, Tsumis, and Wildernis.

MINERAL EXPLORATION ACTIVITIES ON EPL 8103 minterAL EAPLORATION ACTIVITIES ON EPL 8103 Location: The license is 92,744 Ha and is located 64 km southeast of Rehoboth. covers farms Battle, Bos, Bossiekolk, Constantia, Croxley, Duineveld, Eden, Ella, Goudini, Groenveld, Groenvlak, Gurus, Harrisville, Hournoed, Imperani Noord, Itaga, Kalahariplaas, Kameeldoornmond, Kentani, Kurunap, Langverwag, Miershoopvlake, Morea, Neseier, Oas, Panama, Ponjola, Runners Rest, Selderus, Swartwater, Tranedal, Utikoms, Vlakplaas, and Willie's Rest.

MINERAL EXPLORATION ACTIVITIES ON EPL 8104

MINERAL EAPLORATION ACTIVITIES ON EPL 3104 Location: The license is 92,744 Ha and is located 64 km southeast of Rehoboth. It covers farms Arbeidsgenot, Argentina, Bagatelle, Brahman, Chulon, Constantia, Driedoring, Driehoek, Duinpunt / Narib, Geluksvlei, Gurus, Harrisville, Heldersig, Holmdene, Holzer, Kalkpunt, Meerkat, Modderskoen, Narib Oos, Narris, Onze Rust, Perdevlei, Salzbrunn Siding, Twilight, Urrub, and Woodland.

All interested and affected parties are hereby invited to register and submit their comments regarding the proposed project on or before 20/07/2021. Contact details for registration and further information:

Mr. S. Andjamba Email: eia@impalac.com, Tel: 0856630598



IMPALA

CALL FOR PUBLIC PARTICIPATION ENVIRONMENTAL IMPACT ASSESSMENT FOR MINERAL EXPLORATION ON EPL 6940 & 7295

This notice serves to inform all interested and affected parties that an This holds set to more an interessed and all code parties with a parties and all code parties and an application for the environmental clearance certificate will be launched with the Environmental Commissioner in terms of the Environmental Management Act (No.7 of 2007) and the Environmental Regulations (GN 30 of 2012). The project will comprise of conventional mineral exploration activities on the granted licenses.

Location: The mineral licenses are located 30 km south of Warmbad and covers farms Fairview/Vaaldoo, Nautsis, Roolberg, Velkoorsdrift, Keimasmund, Keimas, Keimas, Pelgrimsrust II, Oranjevalle, Kambreek, Pionier, Hartbeesmund, Umeis, Valencia, Arus, Vrede, Eendoorn and

Proponent: Orange River Pegmatite (Pty) Ltd

All interested and affected parties are hereby invited to register and submit their comments regarding the proposed project on or before 21/07/2021. Details of public meeting will be communicated to registered parties. Contact details for registration and further information.

-Mr. S. Andjamba. Email: eia@impalac.com, Tel: 0856630598 TENVI

HGOO-ENVIRO

PUBLIC NOTICE: EIA FOR THE PRPOSED MINING ACTIVITIES ON MINING CLAIM NO: 68907.68908. 68909, AND 68910, OTJIMBINGWE, ERONGO REGION.

In accordance with the Environmental Management Act no. 7 of 2007 and its 2012 EIA regulations, the proposed mining activities on mining claims no 69059-69060 require an Environmental Clearance Certificate before commencement.

The proponent, Stone Evolution and Equipment Hire is proposing to conduct quarry activities for Dimension Stones (Marble), Otjimbingwe Area, Erongo region. Consultant: HJGeoEnviro Consulting & Trading Cc.

Members of the public are invited to register as I&AP's for comments/inputs in order to receive further information on the EIA process on and before the 30th of June 2021 at higeoenviro@gmail.com

For more information please contact: Mr Joseph Kawina Mobile: +264 813597277



PUBLIC INVITATION

ENVIRONMENTAL IMPACT ASSESSMENT FOR THE PROPOSED CONSTRUCTION OF NORTHCOTE SECONDARY SCHOOL AT OMHEMBA VILLAGE IN OMUSATI REGION

Notice is hereby given to all Interested and Affected Parties (I & APs) that an application will be made to the Environmental Commissioner in terms of Environmental Management Act No. 7 of 2007 and its regulations (GN 30 of 6 February 2012) for the following intended activities.

Project Name: CONSTRUCTION OF NORTHCOTE SSS AT OMHEMBA VILLAGE. OMUSATI REGION

OMHEMBA VILLAGE, OMUSATI REGION Project Location:

Project Description: The Construction of education infrastructure on a 4.27 Ha - Land

All Interested and Affected Parties (I & Aps) are encouraged to register and provide comments and opinions to bscongwediva@gmail.com. No public meeting will be held due to the current Public Health Regulations for Covid-19. If you want to register as I & Aps and receive the Background Information Document, please contact our office:

Contact No: 0811622154 Email: bsc

BSC OFFICE AT ERF, 5059 OMATANDO STR, ONGWEDIVA

DEADLINE FOR COMMENTS IS 27 JULY 2021

KEEP SAFE, WEAR YOUR MASK & FOLLOW HEALTH REGULATIONS

NOTICE FOR ENVIRONMENTAL IMPACT ASSESSMENT

CC (HEEC) hereby gives notice to all potentially interested and Aflected Parties (I&APs) that an app in terms of the Environmental Management Act (No 7 of 2007) and Environmental impact Assessment R made to the Environmental Commis 30 of 6 February 2012) for the follow

PROJECT NAME

Environmental impact Assessment (EIA) for the establishment and mining of semi-precious stones and dime 70353, Karibib, Erongo Region. nsion stones on mining claims; 70331, 70332 i ROJECTS LOCATION

ms: 70331, 70332 & 70333 are located approximately 4 Km South of Karibib, in Erongo Regio Thus out ROJECT DESCRIPTION

PROJECT INVOLVEMENT

Proponent: Ms. Lydia Ningiree Kauar

REGISTRATION OF ISAPs AND SUBMISSION OF COMMENTS: In line with Namibia's Environmental Management 30 of 5 February 2012), all SAPs are hereby invited to register and submit their comments, concerns or questions in before Monday 09⁴ August 2011.



NOTICE OF REGISTRATION AS A WELFARE ORGANIZATION

Namibia Mitigation Community Awareness Program (NM CAP), applied for registration as a welfare organization in terms of section 19 of the National Welfare Act. 1965 (Act 79 of 1965), as amended.

1.1 The objective of the organization: To promote health and Awareness Programmes in the communities, through community outreach programmes: HIV/AIDS, TB, Malaria, and other health issues, Community and School Educational program, Information dissemination, Community Support Group and other Health promotion programmes.

Any person or persons desiring to raise objections against the registration of the organization must submit such representations to the permanent secretary of the Ministry of Health and Social Services, Private Bag 13198, Windhoek within twenty-one days as from the date of this Advertisement.

The Chairperson PO Box 41403 Head office, Hakahana, Omulunga Street, Behind Hakahana Clinic

Inquiries: Mr. Mukava at 0815946662 or mukavab@gmail.com, Facebook Page NM CAP.



helsea have spoken to the agen of Bayern Munich and Poland striker Robert Lewandowski, 32, about a possible move to Stamford Bridge. (Bild, via Sun)

Arsenal are preparing a bid of £30m for Sheffield United's English goalkeeper Aaron Ramsdale, 23. (Talksport)

However, the Gunners have been told to raise their offer for Ramsdale to more than £32m after having two offers rejected. (Times)

Chelsea are willing to let English striker Tammy Abraham join Premier League rivals Arsenal on loan. Tottenham and West Ham are also keen on the 23-year-old. (Sun) Germany forward Timo Werner,

25, is open to leaving Chelsea this summer and would ideally prefer a return to the Bundesliga. (90min)

Liverpool could sell English centre-back Nat Phillips, 24, Welsh winger Harry Wilson, 24, Belgian forward Divock Origi, 26, Wales full-back Neco Williams, 20, and Switzerland midfielder Xherdan Shaqiri, 29, as they look to raise £60-70m. (Liverpool Echo)

Liverpool have identified West Ham's 24-year-old English forward Jarrod Bowen as a potential transfer target. (Athletic)

Paris St-Germain are interested in Manchester United's France midfielder Paul Pogba, 28, but the French club will need to sell players first. (Sky Sports)

Manchester United are leading Arsenal in the race to sign Portugal midfielder Ruben Neves, 24, for £35m from Wolves this summer. (Talksport)

United remain in discussions with Real Madrid's France defender Raphael Varane, 28. (Daily Express)

Meanwhile, United have offered Germany midfielder Leon Goretzka £200,000-a-week to sign when the 26-year-old's Bayern Munich deal expires next summer. (Mail)

But Real Madrid have also already made contact with Gortezka about a move. (Bild, via Marca)

Aston Villa are in advanced talks to sign Norwich City's 23-year-old English midfielder Todd Cantwell. (Football Insider)

Villa are also ready to move for Bayer Leverkusen's 23-year-old Jamaican winger Leon Bailey, who is valued between £25m-£30m. (Mail)

Crystal Palace are negotiating with Schalke over a deal for Turkey defender Ozan Kabak, 21. He could cost £10m-£12m. (Guardian)

Everton have joined the list of clubs interested in 28-year-old England forward Jesse Lingard's situation at Manchester United. (Sun)

West Ham manager David Moyes will target Chelsea's English midfielder Ross Barkley, 27, if the club cannot sign Lingard. (90min)

Newcastle United are likely to pay £13m if they are to sign 21-year-old Sweden midfielder Jens-Lys Cajuste from FC Midtjylland. (Chronicle)

Newcastle have also revived talks over a £4m move for Southampton and Gabon midfielder Mario Lemina, 27, and hope to reach agreement this week. (Mail)

CALL FOR PUBLIC PARTICIPATION ENVIRONMENTAL IMPACT ASSESSMENTS

This notice serves to inform all interested and affected parties that applications for the environmental clearance certificate will be launched with the Environmental Commissioner in terms of the Environmental with the Environmental Commissioner in terms of the Environmental Management Act (No.7 of 2007) and the Environmental Regulations (GN 30 of 2012). The projects will comprise of conventional mineral exploration activities. The proponent of these projects is Brines Mining Exploration Namibia (Pty) Ltd. MINERAL EXPLORATION ACTIVITIES ON EPL 7614

Location: The licence is 12,578 Ha and is located 100 km southeast of Rehoboth. It covers farms Bitterwasser, Jena, Mbela, Neseier, Pietersrus, Reussenland, and Uhlenhorst.

MINERAL EXPLORATION ACTIVITIES ON EPL 8101 mintErAL EXPLORATION ACTIVITIES ON EPL 8101 Location: The license is 87,902 Ha and is located 30 km south of Rehoboth. It covers farms Acasia, Alwynkoppies, Avro, Awasab, Benoud, Blokwater, Bo-Plaas, Cowdray, Duiwelsdraal, Eatonville, Einop, Eloff, Erreicht, Heide Wes, Hou Moed, Kar'ls Rus, Kaukerus, Kojeka, Kunineib, Lekkerwater, Lindenhof, Lovedale, Mbela, Munyu, Vreises, Niemandsdal, Nootigedacht, Oagoub, Pokweni, Rotsvas, Saffier, Sover, Strife, Stryfontein, Sukses, Uhlenhorst, And Wildernis.

MINERAL EXPLORATION ACTIVITIES ON EPL 8102 Location: The license is 95,561 H a and is located 42 km southeast of Rehoboth. It covers farms Alwynkoppies, Battle, Benoud, Bo-Plaas, Einop, Ella, Gous, Groenveld, Imperani, Itaga, Kubugas, Kunineib, Kurunap, Lekkerwater, Lindenhof, Madube, Madube, Munyu, Petrusdal, Pokweni, Ponjola, Rotsvas, Selderus, Sover, Stryfontein, Sukses, Tsumis, and Wildernis.

MINERAL EXPLORATION ACTIVITIES ON EPL 8103 MINERAL EXPLOYRATION ACTIVITIES ON EPL 8103 Location: The license is 92,744 Ha and is located 64 km southeast of Rehobth. covers farms Battle, Bos, Bossiekolik, Constantia, Croxley, Duineveld, Eden, Ella, Goudini, Groenveld, Groenvlak, Gurus, Harrisville, Hournoed, Imperani Noord, Itaga, Kalahariplaas, Kameeldoormmond, Kentani, Kurunap, Langverwag, Miershoopvlake, Morea, Neseier, Oas, Panama, Ponjola, Runners Rest, Selderus, Swartwater, Tranedal, Uitkoms, Vlakplaas, and Willie's Rest.

MINERAL EXPLORATION ACTIVITIES ON EPL 8104 MINERAL EXPLORATION ACTIVITIES ON EPIL 8104 Location: The license is 92,744 Ha and is located 64 km southeast of Rehoboth. It covers farms Arbeidsgenot, Argentina, Bagatelle, Brahman, Chulon, Constantia, Driedoring, Driehoek, Duinpunt / Narib, Geluksvlei, Gurus, Harrisville, Heldersig, Holmdene, Holzer, Kalkpunt, Meerkat, Modderskoen, Narib Oos, Narris, Onze Rust, Perdevlei, Salzbrunn Siding, Twilight, Urrub, and Woodland.

All interested and affected parties are hereby invited to register and submit their comments regarding the proposed project on or before 20/07/2021. Contact details for registration and further information:

Mr. S. Andjamba Email: eia@impalac.com, Tel: 0856630598



CALL FOR PUBLIC PARTICIPATION ENVIRONMENTAL IMPACT ASSESSMENT FOR MINERAL EXPLORATION ON EPL 6940 & 7295

This notice serves to inform all interested and affected parties that an This holds set to more an interessed and all costs parties with a parties and all costs and all cost

Location: The mineral licenses are located 30 km south of Warmbad and covers farms Fairview/Vaaldoo, Nautsis, Roolberg, Velkoorsdrift, Keimasmund, Keimas, Keimas, Pelgrimsrust II, Oranjevalle, Kambreek, Pionier, Hartbeesmund, Umeis, Valencia, Arus, Vrede, Eendoorn and

Proponent: Orange River Pegmatite (Pty) Ltd

All interested and affected parties are hereby invited to register and submit their comments regarding the proposed project on or before 21/07/2021. Details of public meeting will be communicated to registered parties. Contact details for registration and further information. -IMPALA

Mr. S. Andjamba. Email: eia@impalac.com, Tel: 0856630598 TENVI



PUBLIC NOTICE: EIA FOR THE PRPOSED MINING ACTIVITIES ON MINING CLAIM NO: 68907,68908, 68909, AND 68910, OTJIMBINGWE, ERONGO REGION.

In accordance with the Environmental Management Act no. 7 of 2007 and its 2012 EIA regulations, the proposed mining activities on mining claims no 69059-69060 require an Environmental Clearance Certificate before commencement.

The proponent, Stone Evolution and Equipment Hire is proposing to conduct quarry activities for Dimension Stones (Marble), Otjimbingwe Area, Erongo region. Consultant: HJGeoEnviro Consulting & Trading Cc.

Members of the public are invited to register as I&AP's for comments/inputs in order to receive further information on the EIA process on and before the 30th of June 2021 at higeoenviro@gmail.com

For more information please contact: Mr Joseph Kawina Mobile: +264 813597277

Pace Varsity College is a newly established private school in the heart of Ongwediva's Ext 11 offering the Namibian Curriculum for new Grade 8 and 9 intakes in 2022. The school is thus looking for well qualified, highly motivated, self-driven and enthusiastic personnel for the following teaching and support staff in Ongwediva.

VACANCY – JANUARY 2022

a) Teaching Posts - for the following subjects:

x1 Post

- Afrikaans
- Oshindonga and Oshikwanyama x1 Post
- x1 Post English Maths and Physical Science x1 Post
- x1 Post History and Geography
- Agriculture and Life Science x1 Post x1 Post
- Computer Studies

Qualifications & Requirements for all Teaching Posts

- B.Ed Degree in Education
- Relevant Teaching Experience will be advantage
- . Willingness to offer extra mural activities
- Computer Literacy & Experience with iOS Apple Technology in Education
- Preference will be given to Namibians or Permanent **Residence Permit Holders**
- Excellent command in English as well as Planning and Organisational Skills

b) Multi-Purpose Institutional Worker – 1x Post

- Grade 12
- TVET Qualification added advantage
- Excellent command in both spoken and written English and Oshiwambo
- Driver's licence
- Highly Motivated & Self-driven

All applications must include the following (an application letter, full resumé, certified qualifications, identity documentation) and shall be addressed to: **Director of Operations** Pace Varsity College

P.O.Box 91203 Klein Windhoek

Or via Email: Registrar1Pace@gmail.com

Only shortlisted candidates will be notified.

CLOSING DATE: 30 JULY 2021

Enquiries:

Ms Lahja Ndeutapo Pace Varsity College 061 232052

NOTICE FOR ENVIRONMENTAL IMPACT ASSESSMENT

Healthy Earth Environmental Com made to the Environmental Comm 30 of 6 February 2012) for the follo tal Consultants CC (HEEC) terreby gives notice to all potentially interested and Affected Parties (ILAPs) that an application will b i Commissioner in terms of the Environmental Management Act (No 7 of 2007) and Environmental Impact Assessment Regulations (GR

ROJECT NAME

Environmental impact Assessment (EIA) for the establishment and mixing of semi-procious stones and dimension stones on mixing claims: 70331, 70332 & 70333, Kanbb, Enorgo Region. PROJECTS LOCATION:

e mining claims: 70331, 70332 & 70333 are located approximately 4 Km South of Kartbib, in Erongo Region

ROJECT DESCRIPTION

The project involves conducting an Environmental Impact Assessments (EIAs) for the establistic above ministic claims at Karibb. Erongo Region. PROJECT INVOLVEMENT:

ent: Ms. Lydia Ningire

Environmental Assessment Practitioner (EAP): Healthy Earth Environ

REGISTRATION OF IRAPS AND SUBMISSION OF COMMENTS: In the with Namba's Environmental Management Act (No. 7 of 2007) and EIA register and submit their comments, concerns or questions in writing via. Email: askheer/Bornteber Montay (of Ausuat 2007).

ventai Consultanta CC (HEEC)

HEEC HEEC

Due to the prevailing COVID 19 pandemic & lockdown restrictions, a public participation meeting will only be held if th interest from registered I&APs. Should a public meeting be held all registered I&APs will be informed accord communication with stakeholders & I&APs is preferred via email.

considering using France forward Anthony Martial, 25, in a swap deal to land Borussia Dortmund's 21-year-old Norway striker Erling Braut Haaland. (Mundo Deportivo, via 90min)

Manchester United believe they can sign Spain midfielder Saul Niguez from La Liga champions Atletico Madrid for about £45m. The 26-year-old has been linked with Barcelona and Juventus. (Mail)

A deal with Real Madrid for France defender Raphael Varane, 28, could cost Manchester United about 50m euros (£42m). (Marca)

Manchester United are also preparing a bid for Sevilla's 22-year-old France defender Jules Kounde. (Mail)

Manchester City hope to make progress in their pursuit of Tottenham's Harry Kane, 27, and 25-year-old fellow England forward Jack Grealish of Aston Villa by the weekend. (Sun)

Borussia Dortmund appear set to seal a £26m move for Liverpool target Donyell Malen, 22. They view the PSV Eindhoven and Netherlands forward as a direct replacement for England forward Jadon Sancho after the 21-yearold's move to Manchester United. (Fabrizio Romano on Twitter)

West Ham could move for Liverpool's England midfielder Alex Oxlade-Chamberlain, 27, if they are unable to sign West Brom's 25-year-old Brazilian midfielder Matheus Pereira. (Express)

Newcastle United may turn to Chelsea and England midfielder Ross Barkley, 27, if they fail to sign his compatriot Joe Willock, 21, from Arsenal. (The Athletic)

Inter Milan insist Belgium striker Romelu Lukaku, 28, is not for sale amid interest from Chelsea. (Mirror)

Brighton are set to make a £20m offer to Celtic for 23-year-old French forward Odsonne Edouard. (Mail)

Juventus have scheduled new talks with Sassuolo as they step up their pursuit of Italy midfielder Manuel Locatelli, who has also been linked with Arsenal. (Goal)

Paris St-Germain have held talks with Kalidou Koulibaly's agent as they consider a move for the 30-year-old Napoli and Senegal defender. (Corriere dello Sport - in Italian)

Spain midfielder Isco, 29, will not be offered a new contract by Real Madrid. His deal expires next summer. (AS - in Spanish)

Leicester City midfielder Hamza Choudhury, 23, is pushing for a loan move to Newcastle. The former England Under-21 international sees it as a chance to play regular first-team football. (Northern Echo)

And finally, Chelsea and Scotland midfielder Billy Gilmour, 20, showed off his vocal talents by belting out a karaoke classic at a bar in Norwich, where he is on loan. (Sun)

CALL FOR PUBLIC PARTICIPATION ENVIRONMENTAL IMPACT ASSESSMENTS

This notice serves to inform all interested and affected parties that applications for the environmental clearance certificate will be launched with the Environmental Commissioner in terms of the Environmental with the Environmental Commissioner in terms of the Environmental Management Act (No.7 of 2007) and the Environmental Regulations (GN 30 of 2012). The projects will comprise of conventional mineral exploration activities. The proponent of these projects is Brines Mining Exploration Namibia (Pty) Ltd. MINERAL EXPLORATION ACTIVITIES ON EPL 7614

Location: The licence is 12,578 Ha and is located 100 km southeast of Rehoboth. It covers farms Bitterwasser, Jena, Mbela, Neseier, Pietersrus, Reussenland, and Uhlenhorst.

MINERAL EXPLORATION ACTIVITIES ON EPL 8101 mintErAL EXPLORATION ACTIVITIES ON EPL 8101 Location: The license is 87,902 Ha and is located 30 km south of Rehoboth. It covers farms Acasia, Alwynkoppies, Avro, Awasab, Benoud, Blokwater, Bo-Plaas, Cowdray, Duiwelsdraal, Eatonville, Einop, Eloff, Erreicht, Heide Wes, Hou Moed, Kar'ls Rus, Kaukerus, Kojeka, Kunineib, Lekkerwater, Lindenhof, Lovedale, Mbela, Munyu, Vreises, Niemandsdal, Nootigedacht, Oagoub, Pokweni, Rotsvas, Saffier, Sover, Strife, Stryfontein, Sukses, Uhlenhorst, And Wildernis.

MINERAL EXPLORATION ACTIVITIES ON EPL 8102 Location: The license is 95,561 H a and is located 42 km southeast of Rehoboth. It covers farms Alwynkoppies, Battle, Benoud, Bo-Plaas, Einop, Ella, Gous, Groenveld, Imperani, Itaga, Kubugas, Kunineib, Kurunap, Lekkerwater, Lindenhof, Madube, Madube, Munyu, Petrusdal, Pokweni, Ponjola, Rotsvas, Selderus, Sover, Stryfontein, Sukses, Tsumis, and Wildernis.

MINERAL EXPLORATION ACTIVITIES ON EPL 8103 MINERAL EXPLOYRATION ACTIVITIES ON EPL 8103 Location: The license is 92,744 Ha and is located 64 km southeast of Rehoboth. covers farms Battle, Bos, Bossiekolk, Constantia, Croxley, Duineveld, Eden, Ella, Goudini, Groenveld, Groenvlak, Gurus, Harrisville, Hournoed, Imperani Noord, Itaga, Kalahariplaas, Kameeldoormmond, Kentani, Kurunap, Langverwag, Miershoopvlake, Morea, Neseier, Oas, Panama, Ponjola, Runners Rest, Selderus, Swartwater, Tranedal, Uitkoms, Vlakplaas, and Willie's Rest.

MINERAL EXPLORATION ACTIVITIES ON EPL 8104 mintErAL EAPLORATION ACTIVITIES ON EPL 8104 Location: The license is 92,744 Ha and is located 64 km southeast of Rehoboth. It covers farms Arbeidsgenot, Argentina, Bagatelle, Brahman, Chulon, Constantia, Driedoring, Driehoek, Duinpunt / Narhb, Geluksvlei, Gurus, Harrisville, Heldersig, Holmdene, Holzer, Kalkpunt, Meerkat, Modderskoen, Narib Oos, Narris, Onze Rust, Perdevlei, Salzbrunn Siding, Twilight, Urrub, and Woodland.

All interested and affected parties are hereby invited to register and submit their comments regarding the proposed project on or before **20/07/2021.** Contact details for registration and further information:

Mr. S. Andjamba Email: eia@impalac.com, Tel: 0856630598



CALL FOR PUBLIC PARTICIPATION ENVIRONMENTAL IMPACT ASSESSMENT FOR MINERAL EXPLORATION ON EPL 6940 & 7295

This notice serves to inform all interested and affected parties that an application for the environmental clearance certificate will be launched with the Environmental Commissioner in terms of the Environmental Management Act (No.7 of 2007) and the Environmental Regulations (GN 30 of 2012). The project will comprise of conventional mineral exploration activities on the granted licenses.

Location: The mineral licenses are located 30 km south of Warmba and covers farms Fairview/Vaaldoo, Nautsis. Rooiberg, Velloorsdrift, Keimasmund, Keimas, Keimas, Pelgrimsrust II, Oranjevalle, Kambreek, Pionier, Hartbeesmund, Umeis, Valencia, Arus, Vrede, Eendoorn and mki

Proponent: Orange River Pegmatite (Pty) Ltd

All interested and affected parties are hereby invited to register and submit their comments regarding the proposed project on or before 21/07/2021. Details of public meeting will be communicated to registered parties. Contact details for registration and further information: FENV IMPALA

Mr. S. Andjamba. Email: eia@impalac.com, Tel: 0856630598




PUBLIC NOTICE: EIA FOR THE PRPOSED MINING ACTIVITIES ON MINING CLAIM NO: 68907.68908. 68909, AND 68910, OTJIMBINGWE, ERONGO REGION.

In accordance with the Environmental Management Act no. 7 of 2007 and its 2012 EIA regulations, the proposed mining activities on mining claims no 69059-69060 require an Environmental Clearance Certificate before commencement.

The proponent, Stone Evolution and Equipment Hire is proposing to conduct quarry activities for Dimension Stones (Marble), Otjimbingwe Area, Erongo region. Consultant: HJGeoEnviro Consulting & Trading Cc.

Members of the public are invited to register as I&AP's for comments/inputs in order to receive further information on the EIA process on and before the 30th of June 2021 at higeoenviro@gmail.com

For more information please contact: Mr Joseph Kawina Mobile: +264 813597277



Mancini and Vialli - the 'goal twins' eyeing Wembley glory with Italy

hen Roberto Mancini out Italy leads for Sunday's Euro 2020 final at Wembley with his cherished friend Gianluca Vialli in close proximity, both men will inevitably think back to their most crushing disappointment as players on the same ground. The two were born just a few months apart and they were known as 'I gemelli del gol', the goal twins, during eight glorious years together at Sampdoria.

Mancini and Vialli played together in a Samp side that won the Cup Winners' Cup and lifted the Coppa Italia trophy three times before their crowning glory, the Scudetto in 1991, the club's only Serie A title to this day.

It could have been even more glorious, but Sampdoria lost the 1992 European Cup final to Barcelona thanks to Ronald Koeman's extra-time free-kick at Wembley. After that Vialli -- the top scorer in

Serie A in that title-winning season - left for Juventus and their prolific partnership was broken up.

Both men went on to finish their playing careers in England and have managed in the Premier League. They have remained close friends and now they are together on the Italian staff, plotting the downfall of the hosts in the final.

Mancini was appointed Italy coach in 2018, charged with the task of reviving the fortunes of a side that had failed to qualify for that year's World Cup.

He has succeeded in some style, with Italy currently on a national record unbeaten run that stretched to 33 games with Tuesday's penalty shootout win over Spain in the semifinals.

Vialli became Italy's delegation chief in 2019 and the pair's emotional embrace after the Azzurri beat Austria 2-1 in extra time at Wembley in the last 16 has become a defining image of the country's run at this European Championship.

'LIKE A BROTHER'

"Gianluca and I have known each other for a very long time so it's only natural that it's different," Mancini said when asked about his relationship with Vialli ahead of the Spain semifinal.

"We didn't necessarily grow up together but it was almost like that. We spent a number of years together and we have a relationship that goes way beyond friendship.

"He is almost like a brother to me but that is pretty much the case with everyone I played with in that Sampdoria side." There is a strong Sampdoria connection in the Italy setup beyond the goal twins: Mancini's staff also includes former club teammates Alberico Evani and former goalkeeper Giulio Nuciari, but also Attilio Lombardo, another member of the team that reached that European Cup final and who later played and managed in England.

Federico Chiesa, scorer of Italy's goal against Spain, is the son of former Sampdoria star Enrico Chiesa.

CANCER FIGHT

But there is a further emotional element to Vialli's story.


The former Chelsea player and manager, who celebrated his 57th birthday on Friday, was undergoing treatment for pancreatic cancer at the time Mancini took over La Nazionale.

It was only in April last year that he said he had been given the all-clear after a second battle with the disease.

"Regaining my health means looking at myself in the mirror again, seeing the hair grow and not having to draw my eyebrows on with a pencil. I'm very lucky compared to many other people, he said at the time in an interview with La Repubblica.

His presence in the Italy camp during the last month has given something extra to a side that is now looking to win the European Championship for the first time since 1968.

"There has been an excellent rapport among everyone, between the players and the staff, and Gianluca is getting on a bit so we are quite happy to listen to him when he speaks up," Mancini said of his old strike partner.



THE NAMIBIAN



This notice serves to inform all interested and affected parties that applications for the environmental clearance entificate will be aurohod with the Environmental commissioner in terms of the Environmental Management Act (No.7 of 2007) and the Environmental Management Act (No.7 of 2007) and the Environmental Regulations (GN 30 of 2012). The proposition activities. The proponent of these projects is Brines Mining Exploration Namibia (Ptr) Ltd.

MINERAL EXPLORATION ACTIVITIES ON EPL 7614 Location: The loance is 12,578 Ha and is located 100km southeast of Rehoboh. The covers farms Bitterwasser, Jena, Meela, Neseler, Pietarstus, Reussentand, and Uhierhorst.

MINERAL EXPLORATION ACTIVITIES ON EPL 6101 LOCATION: The licenses is 67,902 He and is focalited 30 km south of Location: The licenses is 67,902 He and is focalited 30 km south of Rendom II. In covers latent Assiss. Any Minophers, Any Minophers, Endo, Edit Fander, Heide Wes, Hou Mood, Karl Fan, Koutendis, Endo, Edit, Erreddri, Heide Wes, Hou Mood, Karl Fan, Koutendis, Endo, Edit, Erreddri, Heide Wes, Hou Mood, Karl Fan, Koutendis, Rojes, Neimeb, Lekkenster, Ludenhol Lovedale, Mode, Muryu, Nisses, Namundskal, Notligedorft, Organu, Polywin, Rotsvas, Saffer, Sover, Stifle, Stryfortish, Subers, Unberhorst, And Wildemis, Saffer, Sover, Stifle, Stryfortish, Subers, Unberhorst, And Wildemis,

MINERAL EXPLORATION ACTIVITIES ON EPL 5102 Location: The likeness is 95.561 Ha and is located at Zim acutinates Location in the likeness is 95.561 Ha and is located Zim acution. Bo-of Relation it covers larms Anyvicopies, Battle, Benoud, Bo-plaas, Encor, Ea, Gous, Chornvedi, Timpermi, Taga, Kuligats Ranse, Kurung, Leikkonstein, Lindenfol, Martuba, Martuba-Kurun, Petrudal, Polyea, Projos, Andraba, Martuba-Kurun, Suksen, Tsums, and Wildentis.

MINERAL EXPLORATION ACTIVITIES ON EPL 8103 Location: The Tearse is 92/744 the and is located 64 km Location: The Tearse is 92/744 the and is located 64 km constants. Conversi Imms Battle, Box, Box, Boxenveld, Constants, Conserved, Emm. Cella, Couchi, Groenveld, Groenvik, Causa Harmach, hurnnen Mort, Tangerweid, Kanharduas, Kamedicornmord, Kentah, Kuranp, Langerweig, Marshopywike, Morea, Neselist, Cas, Panama, Porjoa, Hunnes Reat, Solenus, Swarwater, Tranedal, Ulkoms, Vakplass, and Wies Red.

MINERAL EXPLORATION ACTIVITIES ON EPL B10 Location: The license is 922, 744 and is located 64 km sutheast of Rehotent. It covers larms Arboidsprot. Argentina. Bagatelia: Barhand, Chalon, Constante, Driedong, Driehoek, Dinpurt H. And, Galaxoski, Guns, Harrivelle, Holdengg, Hondonen, H. Lane, Galaxoski, Guns, Harrivelle, Holdengg, Hondonen, Halter, Kappurt, Meerkat, Mordinssoen, Narlight, Urna, and Woodfand, Rust, Perdenkel, Salthuran Sking, Twilight, Urna, and Woodfand,

All interested and affected parties are hereby invited to register and submit their comments regarding the proposed project on or before 2007/2021. Contact details for registration and further information.

COM. Mr. S. Andjamba Email: ela@impala Tel: 085 663 0598









Zutari (Namibia) (Pty) Ltd., a multi-disciplinary consuling engineering and advisory firm, requires the services of the following professional person:

Civil (Resident) Engineer (subconsultant appointment)

An Engineer with a B.der

Qualification:







CALL FOR PUBLIC PARTICIPATION ENVIRONMENTAL IMPACT ASSESSMENTS

This notice serves to inform all interested and affected parties that applications for the environmental clearance certificate will be faunched with the Environmental Commissioner in terms of the Environmental applications to thous of 2000) and the Environmental Regulations (GN exploration activities. The proposition of conventional mineral sol of 2012). The proposition of these projects is Brinos Mining **Environmental Fortunation of these projects is Brinos Mining NERAL EXPLORATION ACTIVITIES ON EPL 7614** Rehoboth. It covers farms Bitterwasser, Jena, Moela, Neseler, Rehoboth. It covers farms Bitterwasser, Jena, Moela, Neseler,

MINERAL EXPLORATION ACTIVITIES ON EPL 8101 Location: The license is 87,902 Ha and is located 30 km south of Rehoboth. It covers farms Arasia, Alwynkoppies, Arro, Awasab Benoud, Blowkart, Bo-Plass, Cowdray, Duweisdraal, Eatonvile Einop, Eloff, Erreicht, Helde Wes, Hou Model, Karts Rus, Kaukents Kojeka, Kurinelb, Lekkenvater, Lindenhof, Lovedala, Mela, Munyu Saffier, Sover, Strife, Stryfontein, Susses, Uhlenhorst, And Wildemis Saffier, Sover, Strife, Stryfontein, Susses, Uhlenhorst, And Wildemis uth.

MINERAL EXPLORATION ACTIVITIES ON EPL 8102 Location: The license is 95.561 Ha and is located 42 km southeas Rehoboth. II covers farms Awynkopties, Battle, Benoud, Bo-pl Elinop, Elino Cous, Groneved, Imperani, Itaga, Kubugas, Kunin Kummap. Leikerwater, Lindenhof, Madube, Madube, Mut Betrusdal, Poriveni, Ponjola, Rotsvas, Selderus, Sover, Stryfon Sukses. Tsumis, and Vildernis.

MNERAL EXPLORATION ACTIVITIES ON EPL 5103 Bertobort: The license is 92,744 Ha and is located and with southeast of burneved. Eden: Ella, Goudini, Grossenkol, Constantia, Condor Barnswie, Houned, Imperant Noord, Itga, Kalshninghass, Karneeldoormoon, Kernan, Propida, Runnes, Mieshnoplake, Swartwater, Tranedal, Utkoms, Vakplaas, and Milles Rest, Sedoute,

RAL EXPLORATION ACTIVITIES ON EPL

NIPALA 8/2021, Co S. And

DBSA

Minutes of Public Meeting held in Rehoboth



Scoping and EIA Process

Topic: Environmental Impact Assessment public meeting for EPLs 7614, 8101, 8102, 8103 & 8104.

Date: 10 August 2021

Venue: Reho Spa Hall, Rehoboth

Attendees

Refer to attached attendance register.

Meeting Facilitator: Mr. Nerson Tjelos - Impala Environmental Consulting cc

For Exploration Company: Mr. Philip Le Roux

Presentation

1. Agenda and aim of meeting:

- 1.1 The consultant introduced himself as the Environmental Assessment Practitioner and introduced Mr. Philip who represents the proponent.
- 1.2 The EAP introduced the aim and objectives of the meeting which was to provide interested and affected parties the background information on the anticipated exploration activities for EPLs 7614, 8101, 8102, 8103 & 8104.
- 1.3 He also pointed out that the purpose was also to provide the interested and affected parties an opportunity to be involved in the EIA process to provide the comments, issues or concerns so that these can be addressed.

2. Project Overview and Background:

- 2.1 The EAP gave a presentation and described where the licences are in relation to Rehoboth.
- 2.2 The EAP explained who the owners of the EPL were and what activities they anticipated to undertake.

- 2.3 The EAP explained to the participants that the proponent is in the process of applying for an environmental clearance to carry out the anticipated exploration activities and as per the regulations and government laws its required to have the environmental clearance from the Ministry of Environment and Tourism.
- 2.4 He further explained that the proponent appointed Impala Environmental Consulting, an independent environmental impact assessment consulting company to carry out the required tasks, which include conducting the public meeting, identifying, and assessing impacts and compiling the EIA report and associated environmental management plan.
- 2.5 The EAP explained the possible impacts that the project would bring.
- 2.6 The EAP explained the relevant laws which regulate the EIA process in Namibia, namely the Environmental Management Act of 2007 and the Environmental Assessment Regulations of 2012.
- 2.7 The meeting was informed that a copy of the report will be made available to the registered parties. It was stated that all the comments from the interested and affected parties will be reviewed and addressed in the final report to be submitted for the application for the environmental clearance.

3. Discussions

Comments/questions	Participant	Responses from EAP and Proponent
• What is the composition of the ownership of Brines Mining Exploration Namibia?		• 15% of Namibian ownership and then the rest of the shareholding is owned by Australians.
• With water drilling, why drill new boreholes instead of using existing ones?		• Lithium is the target mineral; it is found in lithium brines and hardrock. 75% of the world's lithium demand comes from brines and then the rest from hardrocks. Lithium normally sinks to deeper parts and so the water drilling is sophisticated

	and has to take place at various localities.
• What is the depth of the deepest point?	• 100-280 metres but there are points which are deeper.
• Water is a precious commodity. In the drilling process they drill bits reach different layers and so the casings may get stuck behind.	•
• Lithium mining is a threat to the environment, when you pump out brine water, it reduces the water table as it has been observed in Argentina.	• The process in Argentina is different as it entails pumping the saline water and then evaporating it to remain with lithium salt residue. The long term process we envisage entails pumping the saline water and using reverse osmosis to produce fresh water which is then pumped back into the ground.
• It takes 2000 litres to produce 1 kg of lithium. Lithium batteries are flammable.	• The water will be pumped back and then fresh water will be produced from the saline water.
• If the project goes ahead and moves to the mining phase, how will it affect the pans?	• The mining will be in the form of a desalination pump.
• We want to see steps in the process, there is low rainfall in the area. There needs to be an alternative as to how the water will be compensated.	• If the project proceeds to mining, it will be in the form of a desalination pump. Fresh water will be produced which will be pumped back.
• The water issue needs to be explained in detail before approval.	• Yes the water issue will be fully explained in the report.
• Farmers want to know how the project will impact their farms. How will the drill holes be rehabilitated?	• A detailed impact assessment and a fully incorporated environmental management plan will detail these impacts.
• Can we trust the Environmental Impact Assessment process in Namibia?	• We as consultants are required to follow the legal environmental regulation process. Yes the environmental assessment process in Namibia can be trusted.
• How were people informed about this project?	• Through registered letters, newspaper advertisements and site notices. The biggest challenge is

	getting all the contact details of all the farmers from the Ministry of Lands. Some farms have changed ownership and only postal addresses are available in the farm ownership book at the Ministry of lands. • The mineral act of 1992 regulates the approval process of
• Why and how are people applying for mineral licences without asking farmers first?	licences in Namibia. Exploration licences may be granted without the consent of the farmer. However, no exploration may take place without the landowner's consent in writing.
• Let us have another consultation meeting.	• Okay we can have another consultation meeting. We suggest that we first compile a draft scoping and distribute it to everyone before the next meeting.
• Why is there no one from Mines and Energy, Environment and Tourism and from Ministry of Agriculture present in this meeting?	• Mines and Energy Ministry is a competent authority; it is mandatory to first submit the scoping report to them before approval. Ministry of Environment is the approval authority. Ministry of Agriculture will receive a copy of the report as well. We unfortunately cannot convince officials from these Ministry to be present at public meetings.
• A groundwater specialist study will have to be conducted.	• Yes, a groundwater specialist study will be undertaken.
• How many boreholes will be drilled and on which farms exactly?	• It is hard to tell at this point as no exploration work has commenced yet. For us to answer this question, a geophysical survey needs to be conducted. This can only be done after an EIA is approved.
• Who is doing the geophysical survey?	• The project owners.
• What will the impact of this project be on tourism activities? Farm Bitterwasser has an airfield	• The area will be avoided.

and may be negatively affected by these activities.	
• For follow up meeting, officials from the line ministry should be present.	• Noted
• We want to know where the exploration will take place, how many people will be present and copies of their CV's.	• This will be highlighted in the scoping report.

4. Way Forward & Closure:

It was agreed by the attendees, the EAP and the Proponent that a draft scoping report has been distributed to the interested and affected parties.

	PO		1	Í
IMPALA ENTRODUCTAL	EIA PUBLIC MEEETING FOR EPL 7614, 8101, 8102, 8103 & 8104	FOR EPL 7614, 8101	, 8102, 8103 & 810	4
	DA	DATE: 10 AUGUST 2021		
Ċ	ORGANISATION		EMAIL	SIGNATURE
I.S Centee		SN	straussamle @	the
AM MAN CLOCH	FALM OWNER		CLORE O MLC. COM.	the M-
X. Van Wy E		4	Viend all mail	Relia
EG. Dien	Farm Ouner	0	dique l'reaple que	lon Ell
13	FIMM Gars		7 7 7	hilo
A NI V LAISLE	rame tellor	-011221102	genesie aginant com	M. N.S. (Frit
C Hayes	14	0	cenclichayese	ghae, cam
F. JEAUAND	Frem Kuruwap		dzeal and Quey ne	Rad J .
P MATICO1	LINDEN HOF	1	Onriver Caller	b. care of
Aley Seen	1-arm Owner	08129558130	elvoyhardd Samiligran	The North
B Dede Dunn			ton dumes	nod Mun
arda Line.	Farm Cowhay	0214351376	Cowchay Blinar	49 Min
Order R Schadded	en and	081 128 8061	schrabel Batol. for	na // W
Chris Surlin	h) klennes	0812130132	CCISNITAD INDAN	Alar
11	SELDERUS	Carlonnen an		
NJ Shini	BMRE	USUNAUNAU USUNAUNAU		
C DREqueer	Duine Enel	08/12/0196		
PATTONO D	1vi	0811246913	Hrittmenny Allyman	
DAVAN WYK	M OW	081241	bertievanigher ymai	Mank Ching
DiLING	(al)	01 1745131	a moladinada Ina	comina Optim
Arno Schnebel	Freshing 143	021278		Martin 1
THERE CHERE	a Suartwa			_
R van Rouse	Fam Swartwater	U	Vancouenr38 gmail	were the breach a
12 RESAMINA	TARM SWART WATA	180	1 10/ Pace ale an-	-pow.con / R.
W. Harty	Fom Gunus	061-588 800	Pressent Protest - 1 Ma	10
1. Deo Santos	и	1109/14/19/19/1	7 1	
	No. of the second se			

EXCLUSIVE PROSPECTING LICENCE – 8102

Lisias Pius



27 . 5 .

REPUBLIC OF NAMIBIA MINISTRY OF MINES AND ENERGY

Exclusive Prospecting Licence

(Issued in terms of Section 70 of the Minerals (Prospecting and Mining) Act, 1992)

Exclusive Prospecting Licence No 8102 Office Reference No 14/2/4/1/8102 Subject to the provisions of the Minerals (Prospecting and Mining) Act, 1992, this exclusive prospecting licence is hereby issued to Full Name of Licence **Lisias** Pius Holder Identity/Passport or Company Registration No 90071500588 Address (natural person) or Registered Address (company) P. O. Box 25365, Khomasdal, Windhoek Namibia Full Name of Accredited Agent (if applicable) Address of Accredited Agent (if applicable) for the period of **3** Years from 17 November 2020 To 16 November 2023 (date of issue) (date of expiry) unless abandoned or cancelled on any prior date, or extended to such later date as may be endorsed on this licence in the event that this licence is renewed. This exclusive prospecting licence is issued in respect of Name of Mineral(s)/Group(s) of Minerals Base and Rare Metals, Industrial Minerals and Precious Metals over a certain portion of land situate in Region(s) Hardap Registration Division(s) M Magisterial District(s) Mariental, Rehoboth as more fully depicted in the attached diagram No 8102 signed by the Commissioner and is further subject to the terms and conditions contained in the notice of the Minister's intention to grant the licence dated 17 November 2020 and agreed to in writing by the applicant on 17 November 2020 as appended hereto. Signed at WINDHOEK this 2020 day of MINISTER BAG 13297, WINDHOE MINISTER OFFICIAL

MINISTRY OF EDORSEM	MINES IL	NERGY ATTON)
Writh the application general an interest of transfer/grant/cession.	in a cerce las	Deeu alleusien nà
holder of BRIN		
EXPLORATION		
with effect from	DELOMBER 7	20°e
19.01.2021	Commission	er



REPUBLIC OF NAMIBIA

MINISTRY OF MINES AND ENERGY

 Tel.:
 +264 61 284-8111

 Fax:
 +264 61 238643 / 220386


 E-mail:
 info@mme.gov.na

 Website:
 www.mme.gov.na

Enquiries: Mrs. F. Flavianu

Reference No: 14/2/4/1/8102

Lisias Pius P. O. Box 25365 Khomasdal Windhoek



NOTICE TO APPLICANT OF PREPAREDNESS TO GRANT APPLICATION FOR EXCLUSIVE PROSPECTING LICENCE No. 8102.

In terms of Section 48(4) of the Minerals (Prospecting and Mining) Act, No. 33 of 1992, notice is hereby given that the Minister is prepared to grant your new application, lodged on 04 March 2020, for an exclusive prospecting licence in respect of Base and Rare Metals, Industrial Minerals and Precious Metals Groups of Minerals over an area of land as shown in the attached diagrams, subject to the terms and conditions contained in the attached schedule, which terms and conditions supplement the terms, conditions and provisions of the said Act.

Your attention is drawn to the provisions of Section 48(5) of the said Act, which require that within one (1) month from the date of this notice, written acceptance of such terms and conditions must be received by the Commissioner, failing which the application will be deemed to have lapsed.

Kindly acknowledge your acceptance of such terms and conditions by-

- (a) completing the section at the bottom of this notice;
- (b) initialing each page of the schedule and the diagrams; and
- (c) returning such signed and initiated documents to the Commissioner.

MINING COMMIS 17.16.2020 IVATE BAG 13297 MR. E. I. SHIVOLO MINING COMMISSIONER WINDHOEK OFFICIA



TO THE MINING COMMISSIONER MINISTRY OF MINES AND ENERGY

risias

Signed

17/11/2020 Date

OWNER

Capacity.....

(Applicant /authorized officer of applicant if a company/approved accredited agent of a non-resident applicant who is a natural person/authorized officer of such accredited agent).

SCHEDULE OF SUPPLEMENTARY TERMS AND CONDITIONS TO BE IMPOSED ON THE GRANT OF AN EXCLUSIVE PROSPECTING LICENCE No. 8102 IN FAVOUR OF LISIAS PIUS.

PART 1 - GENERAL

- 1. The exclusive prospecting licence shall endure for a period of three (3) years reckoned from the date of acceptance (hereinafter "the date of issue") of the terms and conditions referred to in this notice unless it is abandoned in terms of Section 54 of the Minerals (Prospecting and Mining) Act, 1992, (hereinafter "the Act") or cancelled in terms of Section 55 of the Act or on application made to the Minister in terms of section 72 of the Act, it is renewed by the Minister for any further period or periods.
- 2. In consideration of the rights hereby granted, the holder of the exclusive prospecting licence shall pay to the Commissioner for the benefit of the State Revenue Fund, such licence fee as may from time to time be prescribed in terms of Section 123 of the Act, it being recorded that the annual licence fee prescribed in relation to the licence at the time of its issue shall be N\$10000.00 payable annually on or before each anniversary date of the date of issue of the licence.
- 3. In the event that the prescribed licence fee changes, such change shall become effective on the next anniversary date of the date of issue of the licence subsequent to such change.
- 4. The Minister may, in the interest of the reasonable development of the prospecting operations, impose from time to time such additional terms and conditions as he may deem fit.
- 5. The holder of exclusive prospecting licence shall not erect or construct any accessory works without prior permission in writing to the Commissioner.

PART 2 - WORK PROGRAMME AND OBLIGATIONS

- 6. The holder of the exclusive prospecting licence shall-
 - 6.1 commence with, and thereafter continue without undue interruption or delay, prospecting operations immediately in substantial conformity with the proposed work programme, schedule and budget which accompanied the original application for the licence and which served as motivation of the granting thereof;
 - 6.2 where any material deviation of such work programme, schedule and budget is in the opinion of the holder of the licence, necessitated by the nature of the results of prospecting operations (but specifically excluding any circumstances of Vis Major provided for in terms of Section 56 of the Act), apply in writing to the Minister for approval of the revision of such work programme, schedule and budget in terms of Section 75 of the Act; and
 - 6.3 execute such additional work programme and expend such additional expenditure within a specified period of time as may be imposed by the Minister from time to time.
 - 6.4 ensure that, all funds raised anywhere and exclusively in respect of this licence shall be expended on the licence and all/any activities relating thereto and, to the

extent such funds are to be expended directly in Namibia, the Licence Holder shall ensure such funds are remitted to a reputable financial institution in Namibia.

6.5 make oral presentation to the Ministry of Mines and Energy after the first year of the licence tenure.

PART 3 - ENVIRONMENT

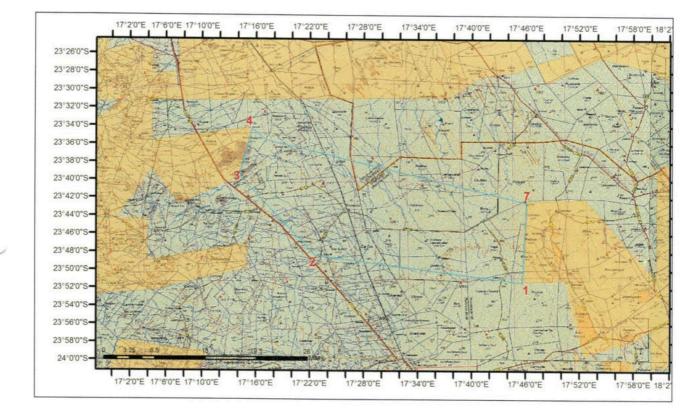
- 7. The holder of the exclusive prospecting licence shall observe any requirements, limitations or prohibitions on his or her prospecting operations as may in the interest of the environmental protection, be imposed by the Minister.
- 8. The holder of the exclusive prospecting licence shall undertake an Environmental Impact Assessment scoping study over the area covered by the exclusive prospecting licence, formulate and forward through the Mining Commissioner's office to the Ministry of Environment and Tourism for approval an Environmental Management Plan Report (EMPR) within six (6) months from the date of issue of the licence. OF MINES

MR. E. I. SHIVOLO MINING COMMISSIONER





DIAGRAM - EXCLUSIVE PROSPECTING LICENCE - 8102



Issued in favour of: Lisias Pius

2.27 2.33

Latitude and Longitude lines refer to the Bessel 1841 Spheroid

EPL - Application	ERL - Application	Withdrawn Area	District
EPL - Active	ERL - Active	Farms	Region
ML - Application	RL - Application	Environmentally Sensitive	Division
ML - Active	RL - Active		
MC - Application	MDRL - Applicatior	Projection: Albers Conic Eq Spheroid: Bessel 1841 Central Meridian: 17 Deg. E	
MC - Active	MDRL - Active		

AREA: **95561.1791 Hectares** MAP(S): LOCALITY:

ſ

*Regions(s): **Hardap** *Magisterial District(s): **Mariental**, **Rehoboth** *Registration Division(s): **M**

* H

Order	Lat Deg	Lat Min	Lat Sec		Long Deg	Long Min	Long Sec	
1	- 23	51	19.32	S	17	45	38.19	E
2	- 23	48	20.19	S	17	22	37.60	E
3	- 23	39	35.38	S	17	14	10.58	E
4	- 23	34	15.19	S	17	15	32.88	E
5	- 23	34	15.19	S	17	15	32.88	E
6	- 23	35	30.26	S	17	17	1.92	E
7	- 23	42	26.56	S	17	46	5.96	E
8	- 23	42	26.56	S	17	46	5.96	E

MINISTRY OF MARES AND ENERGY MINING COMMISSIONER Certified by:..... Date Stanop 2020 Mining Commissioner PRIVATE BAG 13297 9000, WINDHOEK OFFICIAL

1 1 1 2 -

6

Mr. Ndaluka Amutenya

- 1. Proposed Position: Environmental Coordinator
- 2. Name of Firm: Impala Environmental Consulting
- 3. Name of Staff: Ndaluka Amutenya
- 4. Nationality: Namibian
- 5. Education: Bachelor of Technology, Chemical Engineering,
 - University of South Africa, 2020
 - Bachelor of Science, Chemistry Major and Geology Minor, University of Namibia, 2012
 - Namibia Senior Secondary Certificate (NSSC), Otjikoto Senior Secondary School, 2008
- 6. Membership of Professional Associations: - None
- 7. Other Training: None.
- 8. Countries of Work Experience: Namibia

9.	Languages:		Speaking	Readin	ng Wr	iting
		English Afrikaans Oshiwambo	Exce Exce Exce	llent	Excellent Good Excellent	Excellent Good Excellent

10 Employment Record:

From:	2019 to Present Employer: Positions held:	Impala Environmental Consulting Environmental Assessment Practioner
From:	2015 to 2018 Employer:	Tschudi Copper Mine
	Positions held:	Chemist
From:	2013 to 2015 Employer: Positions held:	Heat Exchange Products (Water Treatment) Water Treatment Specialist

11. Detailed Tasks Assigned	12. Past Projects Undertaken
 Project Local Consultant Client Liaison	Name of assignment or project: Catchment Management Plan for the swakoppoort dam namibia Year: 2020 Location: Okahandja, Namibia. Client: Namwater

 Water Sampling and Reporting Project Management Project Supervision 	Main project features: Catchment Management Plan for the Swakoppoort Dam. Positions held: Local Consultant Activities performed: Water Sampling, logistics, site inspections and report writing.
 Project Leader Client Liaison Public Participation Report Writing Project Management Project Supervision 	 Name of assignment or project: Environmental Impact Assessment for the Development of a Tantalite Mine, Southern Namibia. Year: 2020 Location: Warmbad, Karas Region Client: Orange River Pegmatite (Pty) Ltd Main project features: Environmental Management Positions held: Lead Consultant Activities performed: Project Management, Report Writing, Public Participation, Site Inspections, Stakeholder Engagement, Specialist Study Inputs and Map production.
 Project Leader Client Liaison Public Participation Report Writing Project Management Project Supervision 	 Name of assignment or project: Environmental Impact Assessment for Proposed Development of A Medical Tourism University Hospital In Henties Bay Year: 2020 Location: Henties Bay, Erongo Region Client: Franco Civil Engineeering Cc Main project features: Environmental Impact Assessment. Positions held: Lead Consultant Activities performed: Project Management, Report Writing, Public Meetings, Site Inspections, Stakeholder Engagement, Specialist Study Inputs and Map production.
 Project Leader Client Liaison Public Participation Report Writing Project Management Project Supervision 	 Name of assignment or project: Environmental Impact Assessment for the Development of a Marble Mine. Year: 2020 Location: 10 km north of Karibib Client: Sunsand Investments (Pty) Ltd Main project features: Environmental Impact Assessment. Positions held: Lead Consultant Activities performed: Project Management, Report Writing, Public Meetings, Site Inspections, Stakeholder Engagement, Specialist Study Inputs and Map production.
 Project Leader Client Liaison Public Participation Report Writing Project Management Project Supervision 	 Name of assignment or project: Environmental Impact Assessment for Dimension Stone Quarrying Activities on Mining Claims 71816, 71817, 71818, 71819, 71820, 71821, 71822, 71823, 71824, And 71825. Year: 2020 Location: 40 km northwest of Arandis Client: Rockstar Mining cc Main project features: Environmental Impact Assessment. Positions held: Lead Consultant Activities performed: Project Management, Report Writing, Public Meetings, Site Inspections, Stakeholder Engagement, Specialist Study Inputs and Map production.

 Project Leader Client Liaison Public Participation Report Writing Project Management Project Supervision 	 Name of assignment or project: Environmental Impact Assessment for Sand Mining Activities on Mining Claim 72027 Year: 2020 Location: 30 km North of Ongwediva Client: Comitx Investments Group CC Main project features: Environmental Impact Assessment. Positions held: Lead Consultant Activities performed: Project Management, Report Writing, Public Meetings, Site Inspections, Stakeholder Engagement, Specialist Study Inputs and Map production.
 Project Leader Client Liaison Public Participation Report Writing Project Management Project Supervision 	 Name of assignment or project: Environmental Impact Assessment for Mineral Exploration Activities on EPL 6408 Year: 2020 Location: 5 km south of Karibib Client: Antler Gold Inc Main project features: Environmental Impact Assessment. Positions held: Lead Consultant Activities performed: Project Management, Report Writing, Public Meetings, Site Inspections, Stakeholder Engagement, Specialist Study Inputs and Map production.
 Project Leader Client Liaison Public Participation Report Writing Project Management Project Supervision 	 Name of assignment or project: Environmental Impact Assessment for Dimension Stone Quarrying Activities on Mining Claims 71896-71900 Year: 2020 Location: 15 km north of Karibib Client: Triple Tas Trading cc Main project features: Environmental Impact Assessment. Positions held: Lead Consultant Activities performed: Project Management, Report Writing, Public Meetings, Site Inspections, Stakeholder Engagement, Specialist Study Inputs and Map production.
 Project Leader Client Liaison Public Participation Report Writing Project Management Project Supervision 	 Name of assignment or project: Environmental Impact Assessment for Mineral Exploration on EPL 7930 Year: 2020 Location: 40 km northwest of Karibib Client: Antler Gold Inc Main project features: Environmental Impact Assessment. Positions held: Lead Consultant Activities performed: Project Management, Report Writing, Public Meetings, Site Inspections, Stakeholder Engagement, Specialist Study Inputs and Map production.
 Project Leader Client Liaison Public Participation	Name of assignment or project: Environmental Impact Assessment for Dimension Stone Quarrying Activities on

 Report Writing Project Management Project Supervision 	Mining Claims 72100, 72101, 72102, 72103, 72104, 72105 And 72106 Year: 2020 Location: 40 km northeast of Arandis Client: Tala Mining cc Main project features: Environmental Impact Assessment. Positions held: Lead Consultant Activities performed: Project Management, Report Writing, Public Meetings, Site Inspections, Stakeholder Engagement, Specialist Study Inputs and Map production.
 Project Leader Client Liaison Public Participation Report Writing Project Management Project Supervision 	 Name of assignment or project: Environmental Impact Assessment for Mineral Exploration on EPL 5702 Year: 2020 Location: 30 km South of Kamanjab Client: Emor Mining (Pty) Ltd Main project features: Environmental Impact Assessment. Positions held: Lead Consultant Activities performed: Project Management, Report Writing, Public Meetings, Site Inspections, Stakeholder Engagement, Specialist Study Inputs and Map production.
 Project Leader Client Liaison Public Participation Report Writing Project Management Project Supervision 	 Name of assignment or project: Environmental Impact Assessment for the Development of a Lodge in the Daures Conservancy Area. Year: 2019 Location: 50-80 km northwest of UIS Client: !U-#Gab Ams Investment cc Main project features: Environmental Impact Assessment. Positions held: Lead Consultant Activities performed: Project Management, Report Writing, Public Meetings, Site Inspections, Stakeholder Engagement, Specialist Study Inputs and Map production.
 Project Leader Client Liaison Public Participation Report Writing Project Management Project Supervision 	 Name of assignment or project: Eia For the Proposed Establishment of a Service Station on Erf 4121, Khorixas Year: 2019 Location: Khorixas Client: Noabeb's Trading Enterprises cc Main project features: Environmental Impact Assessment. Positions held: Lead Consultant Activities performed: Project Management, Report Writing, Public Meetings, Site Inspections, Stakeholder Engagement, Specialist Study Inputs and Map production.
 Project Leader Client Liaison Public Participation Report Writing Project Management Project Supervision 	Name of assignment or project: Environmental Impact Assessment on dimension stone and industrial mineral quarrying activities on mining claims 71227 and 71228. Year: 2019 Location: 10 km south of Omaruru Client: Hiku Poultry and Trading CC Main project features: Environmental Impact Assessment.

	Positions held: Lead Consultant Activities performed: Project Management, Report Writing, Public Meetings, Site Inspections, Stakeholder Engagement, Specialist Study Inputs and Map production.
 Project Leader Client Liaison Public Participation Report Writing Project Management Project Supervision 	 Name of assignment or project: Environmental Impact Assessment for Mineral Exploration Activities on Epl 5818, Central Namibia Year: 2019 Location: 40 km east of Khorixas Client: Gravity Empire Investments (Pty) Ltd Main project features: Environmental Impact Assessment. Positions held: Lead Consultant Activities performed: Project Management, Report Writing, Public Meetings, Site Inspections, Stakeholder Engagement, Specialist Study Inputs and Map production.
 Project Leader Client Liaison Public Participation Report Writing Project Management Project Supervision 	 Name of assignment or project: Environmental Impact Assessment for Mineral Exploration on Epl 6374 Year: 2019 Location: 50 km South of Opuwo Client: Nami Geological Techniques (Pty) Main project features: Environmental Impact Assessment. Positions held: Lead Consultant Activities performed: Project Management, Report Writing, Public Meetings, Site Inspections, Stakeholder Engagement, Specialist Study Inputs and Map production.