PROJECT LOCATION FOR EPL 7885 & EPL 7886

The proponent intends to explore for base and rare metals at the adjacent EPL 7885 & EPL 7886, Onguta Village, Opuwo Rural Constituency, Kunene Region. The geographical coordinates of the EPL 7885 are 19° 20' 47" South, 14° 10' 49" East, covering 19957.8905Ha & those of EPL 7886 are 19° 14' 27" South, 14° 8' 21" East, covering 15 842.9867 Ha. The EPLs 7885 & 7886 are located approximately 25 Km South of Otjokavare, Opuwo Rural Constituency in Kunene Region, Namibia. Refer to the locality map of the EPLs 7885 & 7886 for the base and rare metals in **Figure 1** and **Figure 2**.

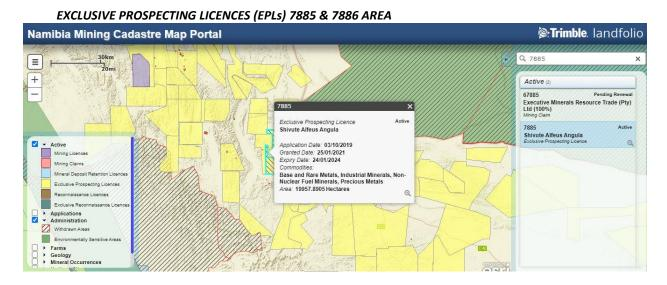
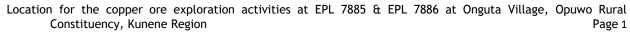


Figure 1: Locality map of the EPL 7885 (blue square), Onguta Village, Kunene Region (http:portals.flexicadastre.com/Namibia/22072021) (GPS Coordinates: -19.346389, 14.180278)





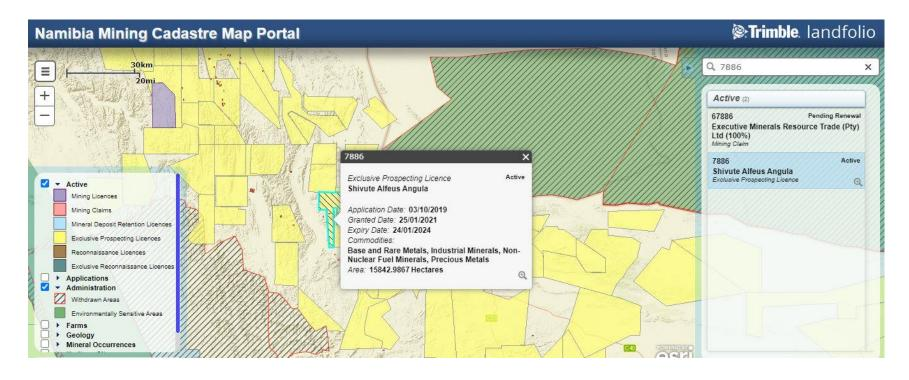


Figure 2: Locality map of the EPL 7886 (blue square), Onguta Village, Kunene Region (http:portals.flexicadastre.com/Namibia/22072021) (GPS Coordinates: -19.240833, 14.139167)



